



INITIAL SITE ASSESSMENT NEWPORT BOULEVARD/32ND STREET MODIFICATION PROJECT NEWPORT BOULEVARD BETWEEN VIA LIDO AND 30TH STREET NEWPORT BEACH, CALIFORNIA

PREPARED FOR:

VA Consulting 46 Discover, Suite 250 Irvine, California 92618

PREPARED BY:

Ninyo & Moore Geotechnical and Environmental Sciences Consultants 475 Goddard, Suite 200 Irvine, California 92618

> October 30, 2013 Project No. 208665002

October 30, 2013 Project No. 208665002

Mr. Jeff Wilkerson VA Consulting 46 Discovery, Suite 250 Irvine, California 92618

Subject: Initial Site Assessment

Newport Boulevard/32nd Street Modification Project Newport Boulevard Between Via Lido and 30th Street

Newport Beach, California

Dear Mr. Wilkerson:

Ninyo & Moore has performed an Initial Site Assessment of the above-referenced site. The attached report presents our methodology, findings, opinions, and conclusions regarding the environmental conditions at the site.

We appreciate the opportunity to be of service to you on this project.

Sincerely,

NINYO & MOORE

Peter Sims

Project Environmental Geologist

PDS/JJR/lr

Distribution: (1) Addressee (1 via e-mail)

John Jay Roberts, PG, CEG

Senior Geologist



TABLE OF CONTENTS

		Page
EX	ECUTIVE SUMMARY	1
1.	INTRODUCTION	5
	1.1. Purpose	
	1.2. Involved Parties	
	1.3. Scope of Services	5
	1.4. Limitations and Exceptions	
	1.5. Special Terms and Conditions	
	1.6. User Reliance	8
	1.7. Physical Limitations	8
	1.8. Data Gaps	8
2.	SITE DESCRIPTION	8
	2.1. Location and Legal Description	8
	2.2. General Site Characteristics	9
	2.2.1. Site Structures	9
	2.2.2. Occupants	9
	2.2.3. Roads	9
	2.2.4. Heating and Cooling Systems	
	2.2.5. Sewage Disposal/Septic Systems	
	2.2.6. Potable Water	
	2.2.7. Other Utilities	
	2.3. Adjoining Properties	10
3.	USER PROVIDED INFORMATION	10
	3.1. Current Title Information	10
	3.2. Environmental Liens or Activity and Use Limitations	10
	3.3. Specialized Knowledge	11
	3.4. Commonly Known or Reasonably Ascertainable Information	11
	3.5. Valuation Reduction for Environmental Issues	11
	3.6. Other User Provided Information	11
4.	HISTORICAL USE INFORMATION	11
	4.1. Historical Aerial Photographs	12
1. III 1 1 1 1 1 1 1 1 1 1 1 1 1 1 1 1 1	4.2. Sanborn Fire Insurance Rate Maps	13
	4.3. City Directories	15
	4.4. Historical Title Records	18
	4.5. Building Permits	18
	4.6. Division of Oil and Gas Map and Methane	19
	4.7. Historical Topographic Maps	19
	4.8. Previous Report and Documents	
5.	ENVIRONMENTAL REGULATORY AGENCY INQUIRIES	20

i

	5.1.	Regional Water Quality Control Board (RWQCB)	20
	5.2.	South Coast Air Quality Management District	
	5.3.	Orange County Fire Authority	
	5.4.	Orange County Health Care Agency (OCHCA)	
	5.5.	California Department of Toxic Substances Control (DTSC)	21
6.	ENVI	RONMENTAL DATABASE REPORT REVIEW	21
	6.1.	National Priorities List (NPL): Distance Searched – 1 mile	
	6.2.	Proposed and Delisted National Priorities List (NPL): Distance Searched – 1/4 1	
	6.3.	Comprehensive Environmental Response, Compensation and Liability Information	
		System (CERCLIS) List: Distance Searched – ½ mile	
	6.4.	CERCLIS/No Further Remedial Action Planned (NFRAP) List: Distance Sear	
		½ mile	
	6.5.	Corrective Action Report: Distance Searched – ¼ mile	24
	6.6.	Resource Conservation and Recovery Act (RCRA) Treatment, Storage and Di	
		(TSD) Facilities List: Distance Searched – ½ mile	
	6.7.	Resource Conservation and Recovery Act (RCRA) Generators List: Distance	
		Searched – ¼ mile	24
	6.8.	United States Engineering Controls: Distance Searched – ¼ mile	25
	6.9.	United States Institutional Controls: Distance Searched – ¼ mile	25
	6.10.	Emergency Response Notification System (ERNS) List: Distance Searched – 1	4 mile25
	6.11.	State Sites: Distance Searched – ¼ mile	26
	6.12.	Solid Waste Facility/Landfill (SWF/LF) Sites: Distance Searched – 1/4 mile	26
	6.13.	State Leaking Underground Storage Tank (LUST) Lists: Distance Searched –	1/4
		mile	
	6.14.	Spills, Leaks, Investigation, and Cleanup (SLIC) List: Distance Searched – 1/4 mile	
	6.15.	Underground Storage Tank (UST) Registration List: Distance Searched – ¼ m	
	6.16.	Voluntary Cleanup Program Sites: Distance Searched – ¼ mile	
	6.17.	Brownfields: Distance Searched – ¼ mile	
	6.18.	Cortese List: Distance Searched – ¼ mile	
	6.19.	Historical Cortese List: Distance Searched – ¼ mile	
	6.20.	Indian Reservation: Distance Searched – ¼ mile	32
7.	PHYS	SICAL SETTING	32
	7.1.	Topographic Conditions	
	7.2.	Geologic Conditions	
	7.3.	Soil Conditions	
	7.4.	Hydrogeologic Conditions	
8.	SITE	RECONNAISSANCE	33
0.	8.1.	Newport Boulevard From Via Lido to 30 th Street	33
	8.2.	3201, 3300, 3305, and 3531 Newport Boulevard and 3204 Marcus Avenue	
	8.3.	Adjacent Properties	
	8.4.	Physical Limitations	
	8.5.	Use and Storage of Hazardous Substances and Petroleum Products	
	8.6.	Storage and Disposal of Hazardous Wastes	
	0.0.	210100 mile 210poom of 1102010000 1, 40000 million	

	8.7.	Unidentified Substance Containers	35
	8.8.	Aboveground and Underground Storage Tanks	
	8.9.	Evidence of Releases	
	8.10.	Polychlorinated Biphenyls	35
	8.11.	Suspect Asbestos-Containing Materials (ACMs)	35
	8.12.	Lead-Based Paint (LBP)	
	8.13.	Wastewater Systems	36
	8.14.	Storm Water Systems	36
	8.15.	Wells	36
	8.16.	Other On-Site and Off-Site Potential Environmental Concerns	
	8.17.	Surface/Subsurface Structures	
	8.18.	Other Environmental Issues	36
9.	INTER	RVIEW	36
10.	FINDI	NGS, OPINIONS, AND CONCLUSIONS	37
	10.1.	Findings and Opinions	
	10.2.	Conclusions	39
11.	ENVII	RONMENTAL PROFESSIONAL STATEMENT	41
12.	REFEI	RENCES	42
Tab	oles		
		djoining Properties	10
		ummary of Historical Records Reviewed	
		erial Photograph Review	
		listorical City Directory Listings	
		ummary of Environmental Database Search	

Figures

Figure 1 – Site Location

Figure 2 – Site and Vicinity

Figure 3 – Potential Areas of Concern

Appendices

Appendix A – Photographic Documentation

Appendix B – User Provided Information

Appendix C – Historical Documentation and Agency Responses

Appendix D – EDR Environmental Database Report

EXECUTIVE SUMMARY

Ninyo & Moore was retained by VA Consulting to perform an Initial Site Assessment (ISA) for the Newport Boulevard/32nd Street Modification Project at Newport Boulevard between Via Lido and 30th Street in the city of Newport Beach, California (site, Figure 1). This site includes full right-of-way (ROW) acquisitions of 3201 Newport Boulevard and 3204 Marcus Avenue, partial ROW acquisition of 3305 Newport Boulevard, and partial dedication of 3300 and 3531 Newport Boulevard. This assessment has revealed the following information about the subject site.

- The project site is Newport Boulevard from the intersection of Via Lido (in the north) to 30th Street (in the south) as well as portions of 3300, 3305 and 3531 Newport Boulevard and the entire properties at 3201 Newport Boulevard 3204 Marcus Avenue in the city of Newport Beach, California. Newport Boulevard is an asphalt-paved two-lane road in both directions, with a landscaped median at the intersection of Via Lido. The property at 3201 Newport Boulevard is an unoccupied commercial building. The property at 3204 Marcus Avenue is an asphalt-paved parking lot. The portion of the property at 3300 Newport Boulevard included in the site is landscaped with grass. The portion of the property at 3305 Newport Boulevard included in the site is commercial buildings. The portion of the property at 3531 Newport Boulevard included in the site is landscaped grass.
- The Newport Boulevard portion of the site has been a paved roadway since at least 1929 to the present. The road was identified as Central Avenue from at least 1929 until 1945. From 1945 to the present the roadway was identified as Newport Boulevard. The long term use of the site as a roadway prior to the ban on leaded gasoline in 1992 represents a recognized environmental condition (REC) based on the potential presence of aerially deposited lead (ADL). In addition, lead is suspected to be present in the street paint striping.
- The 3201 Newport Boulevard portion of the site was occupied by a Southern Pacific railroad ROW from at least 1929 to 1945. From approximately 1945 to at least 1966 this portion of the site was occupied by a gasoline station. From approximately 1966 to at least 2008 this portion of the site was occupied by a commercial building used as offices, banks, and a video rental store. At the time of the site reconnaissance the site building was unoccupied. The presence of the Southern Pacific railroad ROW and the gasoline service station represent RECs. In addition, based on the age of construction, this building is suspected to contain asbestos containing materials, lead based pain, and universal waste.
- The 3204 Marcus Avenue portion of the site was vacant from at least 1929 to 1945. From approximately 1945 to 1966 this portion of the site was occupied by residential properties. From at least 1966 to the time of the site reconnaissance this portion of the site was occupied by a parking lot.
- The 3305 Newport Boulevard portion of the site was occupied by a Southern Pacific railroad ROW from at least 1929 to 1945. From approximately 1945 to the present, this portion of



the site was occupied by commercial businesses including hair dressers and restaurants and from at least 1993 to 2002 this portion of the site (Suite M) was occupied by a dry cleaner. The presence of the Southern Pacific railroad ROW and the dry cleaner represent RECs.

- The 3300 Newport Boulevard portion of the site was vacant from approximately 1929 to 1950. From approximately 1950 to the present, this portion of the site has been occupied by Newport Beach City Hall. The Newport Beach City Hall buildings were unoccupied at the time of the site reconnaissance. The 3300 Newport Boulevard address was identified on the Leaking Underground Storage Tank (LUST) database with a closure date of 1991.
- The 3531 Newport Boulevard portion of the site was occupied by a Southern Pacific railroad ROW from at least 1929 to 1945. From approximately 1945 to 1980 this portion of the site was occupied by a gasoline station. The gasoline station was a LUST case which received closure in 2001. From approximately 2001 to the present, this portion of the site has been a landscaped park.
- Adjacent properties to the north are commercial and residential properties. Adjacent properties to the south are commercial and residential properties. Adjacent properties to the east are commercial properties and the former Newport Beach City Hall. Adjacent properties to the west are commercial including a gasoline station at 3401 Newport Boulevard associated with a LUST case which received closure in 2004.
- The following former facilities were identified in Sanborn Fire Insurance Maps: gasoline stations at 2920, 3020, and 3201 Newport Boulevard; a printing business at 3011 Newport Boulevard; and an auto repair shop at 3010 Newport Boulevard. These former facilities represent RECs based on the types of businesses historically occupying the properties, the likely release of petroleum hydrocarbons and/or volatile organic compounds from the businesses operations, and the lack of regulatory investigation or closure.
- The upgradient former UNOCAL #5301 facility (currently vacant property) at 3001 Newport Boulevard adjacent to the west and upgradient of the site was listed on the LUST database. Multiple monitoring wells were observed on the facility and one monitoring well was located in Newport Boulevard on the site. The facility is associated with a LUST case with the status "Open Eligible for Closure" as of 2013. The most recent maximum reported concentrations of total petroleum hydrocarbons as gasoline (TPHg) (3,700 micrograms per liter [mg/l]) and benzene (780 mg/l) exceed the cleanup goals for the site and pose a potential vapor encroachment condition (VEC). Based on the reported concentrations of TPHg and benzene in groundwater, the shallow depth to groundwater in the vicinity, and the location of the facility adjacent to the west and upgradient of the site, this facility represents a REC.
- Other facilities listed on the databases do not represent RECs.



- Groundwater monitoring wells associated with the facility at 3001 Newport Boulevard were observed adjacent to the west of the site and one groundwater monitoring well was observed on the site in Newport Boulevard.
- The site is located in the Newport Oil Field. The potential presence of methane in soil gas is a suspected REC for the site.
- Neither pole-mounted or pad-mounted transformers were observed on the site at the time of the site reconnaissance.
- The Santa Ana Regional Water Quality Control Board (RWQCB) and the Orange County Health Care Agency (OCHCA) responded to Ninyo & Moore's request for records for site addresses. To date, these files have not yet come available for review. To date, the Orange County Fire Authority has not yet responded to our request for records. This is considered a data gap.

RECs were evaluated generally as defined in ASTM International (ASTM) Practice E 1527-05; however, the ISA was not conducted in accordance with ASTM Practice E1527-05. This assessment has revealed the following RECs for the site:

- The long term use of the site as a roadway prior to the ban on leaded gasoline in 1992 represents a REC based on the potential presence of ADL. In addition, lead is suspected to be present in street traffic striping.
- The presence of the SP railroad adjacent to the west of the site and crossing the 3201 Newport Boulevard portion of the site represents a REC based on the common applications of pesticides, petroleum hydrocarbons, and metals in railroad ROWs.
- The following former facilities identified in Sanborn Fire Insurance Maps represent RECs: gasoline stations at 2920, 3020, and 3201 Newport Boulevard; a printing business at 3011 Newport Boulevard; and an auto repair shop at 3010 Newport Boulevard.
- The former dry cleaner at the 3305 Newport Boulevard portion of the site identified in City Directory records represents a REC.
- The open LUST case at 3001 Newport Boulevard represents a potential VEC and a REC.

Ninyo & Moore recommends the following:

- Review records at the Santa Ana RWQCB and OCHCA for the site, when available and update this report as appropriate.
- Perform a subsurface investigation and human health risk assessment at the site to determine potential impacts to the health of construction workers involved in subsurface activities.



- Conduct ADL and traffic paint stripe surveys for the site.
- Survey for asbestos containing materials, lead-based paint, and universal waste should be conducted for the building at 3201 Newport Boulevard, prior to demolition.
- If habitable structures are planned for the project, they should also be designed in accordance with applicable requirements of the City of Newport Beach with regard to methane.

1. INTRODUCTION

Ninyo & Moore conducted an Initial Site Assessment (ISA) for the Newport Boulevard/32nd Street Modification Project at Newport Boulevard between Via Lido and 30th Street in the city of Newport Beach, California (site or subject site, Figure 1). The site includes full right-of-way (ROW) acquisitions of 3201 Newport Boulevard and 3204 Marcus Avenue, partial ROW acquisition of 3305 Newport Boulevard, and partial dedication of 3300 and 3531 Newport Boulevard. Ninyo & Moore was contracted by VA Consulting (VA), to conduct this assessment. The following sections identify the purpose, the involved parties, the scope of services, and the limitations and exceptions associated with this ISA.

1.1. Purpose

The objective of the ISA is to identify, in general accordance with the process described in ASTM International (ASTM) Practice E 1527-05, recognized environmental conditions (RECs), which are defined by ASTM as "the presence or likely presence of any hazardous substances or petroleum products on a property under conditions that indicate an existing release, a past release, or a material threat of a release of any hazardous substances or petroleum products into structures on the property or into the ground, ground water, or surface water of the property."

1.2. Involved Parties

Mr. Patrick Cullip of Ninyo & Moore conducted the site reconnaissance on October 10, 2013. Mr. Cullip also performed building permit inquiries and performed regulatory agency information requests. Mr. Peter Sims of Ninyo & Moore performed historical information review. Ms. Beth Padgett and Mr. John Jay Roberts of Ninyo & Moore performed project oversight and quality review. VA and the City of Newport Beach are the users of the report.

1.3. Scope of Services

Ninyo & Moore's proposed scope of services for this ISA included the following:

• Review ownership records for the subject site if provided by the client, to evaluate probable past site uses and the possible impact on the current environmental status of the site.



- Review readily available maps and reports pertaining to the subject site. The client was requested to provide copies of documents in its possession.
- Conduct interviews with property representatives (subject site) regarding the environmental status of the site, if readily available.
- Perform a site reconnaissance to visually identify areas of possible contaminated surficial soil or surface water, improperly stored hazardous materials, possible sources of polychlorinated biphenyls, and possible risks of contamination from activities at the subject site and adjacent properties.
- Review readily available local regulatory agency files for the site. Requests were made
 to the County Department of Health Services, the local Air Pollution Control District,
 and the local Fire and Building Departments. Other agencies that were contacted,
 depending on site history and conditions, include the local California Regional Water
 Quality Control Board (RWQCB) office and the State of California Department of
 Toxic Substances Control (DTSC).
- Review available regulatory agency databases for the site and for properties located
 within a specified radius of the site. The purpose of this review is to evaluate the
 possible environmental impact to the site. Databases identified locations of known
 hazardous waste sites, landfills, and leaking underground storage tanks (LUSTs),
 permitted facilities that contain underground storage tanks (USTs), and facilities that
 use, store, or dispose of hazardous materials.
- Review readily available historical documents, including aerial photographs (site and adjacent properties), Sanborn Insurance Maps (site and available adjacent properties), Building Department Records (site only), reverse city directories, and topographic maps, as appropriate.
- Prepare the ISA report for the subject site. The ISA report documents findings and providing opinions and recommendations regarding possible environmental impacts at the site. Color photographs are attached to this report.

1.4. Limitations and Exceptions

The environmental services described in this report have been conducted in general accordance with current regulatory guidelines and the standard-of-care exercised by environmental consultants performing similar work in the project area. No warranty, expressed or implied, is made regarding the professional opinions presented in this report.



This document is intended to be used only in its entirety. No portion of the document, by itself, is designed to completely represent any aspect of the project described herein. Ninyo & Moore should be contacted if the reader requires any additional information or has questions regarding the content, interpretations presented, or completeness of this document.

The findings, opinions, and conclusions are based on an analysis of the observed site conditions and the referenced literature. It should be understood that the conditions of a site could change with time as a result of natural processes or the activities of man at the subject property or nearby sites. In addition, changes to the applicable laws, regulations, codes, and standards of practice may occur due to government action or the broadening of knowledge. The findings of this report may, therefore, be invalidated over time, in part or in whole, by changes over which Ninyo & Moore has no control. Ninyo & Moore cannot warrant or guarantee that not finding indicators of any particular hazardous material means that this particular hazardous material or any other hazardous materials do not exist on the site. Additional research, including invasive testing, can reduce the uncertainty, but no techniques now commonly employed can eliminate the uncertainty altogether.

1.5. Special Terms and Conditions

This study did not include an evaluation of geotechnical conditions or potential geologic hazards. In addition, the following, which is not intended to be all inclusive, represents out-of-scope items with respect to the ISA and, therefore, were not addressed: wetlands, asbestos containing materials (ACMs), radon, lead-based paint (LBP), lead in drinking water, regulatory compliance, cultural and historic risk, industrial hygiene, health and safety, ecological resources, endangered species, indoor air quality (e.g., vapor intrusion), biological agents, mold, underground piping, and high voltage power lines. Furthermore, Ninyo & Moore did not address interpretations of zoning regulations, building code requirements, or property title issues.



1.6. User Reliance

This report may be relied upon, and is intended exclusively for, VA and the City of Newport Beach. Any use or reuse of the findings, opinions, and/or conclusions of this report by parties other than these is undertaken at said parties' sole risk.

1.7. Physical Limitations

Entry to the site building at 3201 Newport Boulevard was not provided at the time of the site reconnaissance. As this building is currently unoccupied and was formerly used as a bank, video rental store, and city offices, it is unlikely that the former occupant's use of the site building has impacted the environmental integrity of the site. At the time of the site reconnaissance, the weather was sunny with temperatures approximately 75 degrees Fahrenheit.

1.8. Data Gaps

The Santa Ana RWQCB and the Orange County Health Care Agency (OCHCA) responded to Ninyo & Moore's request for records for site addresses. To date, these files have not yet come available for review. To date, the Orange County Fire Authority has not yet responded to our request for records. This is considered a data gap.

No other significant data gaps were noted during the preparation of this ISA report.

2. SITE DESCRIPTION

The following sections describe the location and conditions of the site and general characteristics and current uses of adjacent properties. The site location is presented as Figure 1. A Site Plan is presented as Figure 2.

2.1. Location and Legal Description

The project site is Newport Boulevard from Via Lido (in the north) to 30th Street (in the south) as well as portions of 3300, 3305 and 3531 Newport Boulevard and the entire properties at 3201 Newport Boulevard and 3204 Marcus Avenue in the city of Newport Beach, California (site, Figure 2).

2.2. General Site Characteristics

Newport Boulevard is an asphalt-paved two-lane road (in both directions) with a landscaped median at the intersection of Via Lido. The property at 3201 Newport Boulevard is an unoccupied commercial building. The property at 3204 Marcus Avenue is an asphalt-paved parking lot. The portion of the property at 3300 Newport Boulevard included in the site is landscaped with grass. The portion of the property at 3305 Newport Boulevard included in the site contains commercial buildings. The portion of the property at 3531 Newport Boulevard included in the site is landscaped with grass. Photographs of the area, taken during the site reconnaissance, are included in Appendix A.

2.2.1. Site Structures

There are no structures on Newport Boulevard, the 3300 and 3531 Newport Boulevard, and the 3204 Marcus Avenue portions of the site. The 3201 Newport Boulevard portion of the site contains an unoccupied commercial building. The 3305 Newport Boulevard portion of the site is occupied by a commercial building.

2.2.2. Occupants

The Newport Boulevard and the 3201, 3300, and 3531 Newport Boulevard and 3204 Marcus Avenue portions of the site are currently unoccupied. The 3305 Newport Boulevard portion of the site is occupied by three restaurants.

2.2.3. Roads

The site is a portion of Newport Boulevard from Via Lido to 30th Street.

2.2.4. Heating and Cooling Systems

Heating and cooling systems were not observed at the site during the site reconnaissance.

2.2.5. Sewage Disposal/Septic Systems

No evidence of septic systems was observed on or adjacent to the boundaries of the site at the time of our reconnaissance. The site is in an area that is serviced by the City of Newport Beach.



2.2.6. Potable Water

Potable water is provided to the area of the site by the City of Newport Beach.

2.2.7. Other Utilities

Electricity is provided to the area of the site by Southern California Edison. Natural gas is provided to the area of the site by the Southern California Gas Company.

2.3. Adjoining Properties

Table 1 lists the properties adjoining the subject site.

 Current Occupant/Use

 North
 Via Lido, beyond which is Newport Boulevard, residential, and commercial properties

 East
 Commercial properties and the former Newport Beach City Hall

 South
 30th Street, beyond which is Newport Boulevard, and commercial properties

 Commercial and residential properties including a gasoline station at 3401 Newport

Table 1 – Adjoining Properties

3. USER PROVIDED INFORMATION

Boulevard

West

The following sections summarize information provided by the user to assist the environmental professional in identifying the possibility of RECs in connection with the site, and to fulfill the user's responsibilities in accordance with Section 6 of ASTM Practice E 1527-05. The questionnaire was filled out by Mr. Andy Tran, representative for the City of Newport Beach and is included as Appendix B.

3.1. Current Title Information

Title records were not provided to Ninyo & Moore.

3.2. Environmental Liens or Activity and Use Limitations

According to Mr. Tran, he is not aware of any environmental liens or activity and use limitations (AULs) for the site.



3.3. Specialized Knowledge

Mr. Tran indicated that he has no specialized knowledge of the site.

3.4. Commonly Known or Reasonably Ascertainable Information

Mr. Tran indicated that he was not aware of commonly known or reasonably ascertainable information on the site.

3.5. Valuation Reduction for Environmental Issues

Mr. Tran indicated that the site is located within the City of Newport Beach public ROW so no transaction will occur. Mr. Tran did not provide comments on the private properties to be acquired during this project.

3.6. Other User Provided Information

No other information regarding the environmental condition of the site was provided to Ninyo & Moore.

4. HISTORICAL USE INFORMATION

Ninyo & Moore conducted a historical record search for both the site and surrounding areas. This review included one or more of the following sources that were found to be both reasonably ascertainable and useful for the purposes of this ISA: historical aerial photographs, historical fire insurance maps, historical city directories, building permits and plans, and topographic maps (Appendix C). Table 2 lists the historical data sources reviewed for this ISA.

Table 2 – Summary of Historical Records Reviewed

Data Type	Source	Source Dates	Data Limitation
Historical Aerial Photographs	EDR	1938-2012	None
Fire Insurance Maps	EDR	1907-1961	No maps for area after 1961
City Directories	EDR	1920-2013	No directories for the site prior to 1950
Building records	City of Newport Beach Building Department	1960-2007	No building permits for the site prior to 1960
Topographic Maps	EDR	1901-1981	No maps for area after 1981

Note:

EDR - Environmental Data Resources

NA – None Available

USGS - United States Geological Survey



Although one or more of the sources listed above provided limited information with regards to the historical use of the site, the information gathered from the sources reviewed as a whole is adequate to develop a history of the previous uses of the site and the surrounding area in accordance with Section 8.3 of ASTM Practice E 1527-05.

4.1. Historical Aerial Photographs

Historical aerial photographs dated 1938 to 2012 were provided by Environmental Data Resources (EDR). Table 3 presents a summary of our review. Aerial photographs are provided in Appendix C.

Table 3 – Aerial Photograph Review

Photograph Date	Subject Property	Adjacent Properties			
	The site appeared as paved road	North:			
1938	and portions of vacant,	South:	The site vicinity appeared as vacant,		
1936	commercial, or residential	East:	commercial, or residential properties.		
	properties.	West:			
		North:			
1947	The site appeared similar to the	South:	The adjacent properties appeared similar		
1747	1938 aerial photograph.	East:	to the 1938 aerial photograph.		
		West:			
		North:	The adjacent properties appeared similar		
		South:	to the 1947 aerial photograph.		
1953	The site appeared as paved road and portions of commercial or	East:	The site vicinity appeared as vacant, commercial, or residential properties. The adjacent properties appeared similar to the 1938 aerial photograph. The adjacent properties appeared similar to the 1947 aerial photograph. The adjacent properties to the east appeared to be Newport Beach City Hall and commercial properties. The adjacent properties to the west appeared to be vacant, commercial, or residential. The adjacent properties appeared similar to the 1953 aerial photograph. The adjacent properties to the west appeared to be commercial or residential. The adjacent properties appeared similar to the 1963 aerial photograph.		
	city owned properties.	West:	The adjacent properties to the west appeared to be vacant, commercial, or		
		North:	The ediceent muoneuties empered similar		
	The site appeared similar to that	South:			
1963	observed in the 1953 aerial	East:	to the 1933 derial photograph.		
	photograph.	West:			
	The side of the state of the st	North:			
1972	The site appeared similar to that observed in the 1963 aerial	South:	The adjacent properties appeared similar		
1972	photograph.	East:	to the 1963 aerial photograph.		
	photograph.	West:			
	771	North:			
1077	The site appeared similar to that observed in the 1972 aerial	South:	The adjacent properties appeared similar		
1977		East:	to the 1968 aerial photograph.		
	photograph.	West:	7		

Table 3 – Aerial Photograph Review

Photograph Date	Subject Property	Adjacent Properties			
	The side of the si	North:			
1990	The site appeared similar to that	South:	The adjacent properties appeared similar		
1990	observed in the 1977 aerial photograph.	East:	to the 1977 aerial photograph.		
	photograph.	West:			
	The site engaged similar to that	North:			
1994	The site appeared similar to that observed in the 1990 aerial	South:	The adjacent properties appeared similar		
1774	photograph.	East:	to the 1990 aerial photograph.		
	photograph.	West:			
	The site appeared similar to that	North:			
2005	The site appeared similar to that observed in the 1994 aerial photograph.	South:	The adjacent properties appeared similar		
2003		East:	to the 1994 aerial photograph.		
		West:			
	The site appeared similar to that	North:			
2009	The site appeared similar to that observed in the 2005 aerial photograph.	South:	The adjacent properties appeared similar		
2009		East:	to the 2005 aerial photograph.		
		West:			
	The site appeared similar to that	North:			
2010	The site appeared similar to that observed in the 2009 aerial	South:	The adjacent properties appeared similar		
2010	photograph.	East:	to the 2009 aerial photograph.		
	photograph.	West			
	The site enneared developed	North:	The site vicinity enpeared developed		
2012	The site appeared developed similarly to that observed at the	South:	The site vicinity appeared developed similarly to that observed at the time of the		
2012	time of the site reconnaissance.	East:	site reconnaissance.		
	time of the site recommissance.	West:	sic recommissance.		

The site appeared as a paved roadway and portions of vacant, commercial, or residential properties from at least 1938 through 1947. The site appeared as paved roadway and portions of commercial, residential, or city owned property from at least 1953 through 2012. Based on the use of the site as a roadway prior to the ban on leaded gasoline in 1992, unpaved areas near the roadway such as landscaping may have been impacted with aerially deposited lead (ADL). In addition, lead is suspected in the street paint striping. The potential presence of ADL and lead in paint striping represents RECs for the site.

4.2. Sanborn Fire Insurance Rate Maps

Sanborn Fire Insurance Rate maps dated 1907, 1912, 1922, 1929, 1945, 1959, and 1961 were provided by EDR. The Sanborn Fire Insurance map is provided in Appendix C. The

1907, 1912, and 1922 maps did not show the site, and the site vicinity was occupied by residential properties. Facilities discussed below are presented on Figure 2.

The 1929 maps depicted the majority of the site as developed with Central Avenue in the same alignment as the current Newport Boulevard. The 3204 Marcus Avenue portion of the site was depicted as vacant properties. The 3201, 3300, 3305, and 3531 Newport Boulevard portions of the site and Central Avenue north of 32nd Street were not depicted on the maps. Adjacent properties to the north were not depicted on the maps. Adjacent to the south was 30th Street, beyond which were commercial and residential properties. Adjacent properties to the east included dwellings, a gasoline station at 3020 Central Avenue, and an auto repair business at 3010 Central Avenue. Adjacent properties to the west included a Southern Pacific (SP) railroad and residential properties.

The 1945 maps depicted the majority of the site as developed with Central Avenue in the same alignment as the current Newport Boulevard. The 3204 Marcus Avenue portion of the site was depicted as vacant properties. The 3201, 3300, 3305, and 3531 Newport Boulevard portions of the site and Central Avenue north of 32nd Street were not depicted on the maps. Adjacent properties to the north were not depicted on the maps. Adjacent to the south was 30th Street, beyond which were residential properties as well as a gasoline station at 2920 Central Avenue. Adjacent properties to the east included residential and commercial properties. Adjacent properties to the west included a Southern Pacific (SP) railroad, an auto repair and gasoline station at 3001 Central Avenue, and a printing business at 3011 Central Avenue.

The 1959 and 1961 maps depicted the majority of the site as developed as Newport Boulevard. The 3204 Marcus Avenue portion of the site was depicted as residential properties. The 3201 Newport Boulevard portion of the site was depicted as a gasoline station. The 3300 Newport Boulevard portion of the site was developed as landscaping on the Newport Beach City Hall property. The 3305 Newport Boulevard portion of the site was depicted as a shop. The 3531 Newport Boulevard portion of the site was depicted as a gasoline station. Adjacent to the north was Via Lido, beyond which were residential and



commercial properties including a gasoline station at 3600 Newport Boulevard. Adjacent to the south was 30th Street, beyond which were commercial properties including a gasoline station at 2920 Newport Boulevard. Adjacent properties to the east were commercial properties including a gasoline station at 3000 Newport Boulevard. Adjacent properties to the west included residential and commercial properties including an auto repair and gasoline station at 3001 Newport Boulevard and a gasoline station at 3401 Newport Boulevard.

The gasoline stations at 3000, 3401, 3531, and 3600 Newport Boulevard were associated with closed LUST cases as discussed in Section 6.13 and the facilities do not represent RECs. The gasoline station and auto repair shop at 3001 Newport Boulevard is associated with a LUST case with the regulatory status "open – eligible for closure" and is further discussed in Section 6.13.

The gasoline stations at 2920, 3020, and 3201 Newport Boulevard; the printing business at 3011 Newport Boulevard; and the auto repair shop at 3010 Newport Boulevard represent RECs based on the types of businesses historically occupying the properties, the suspected release of petroleum hydrocarbons and/or volatile organic compounds from the businesses operations, and the lack of regulatory investigation or closure.

The presence of the SP railroad adjacent to the west of the site and crossing the 3201 Newport Boulevard portion of the site represents a REC based on the common applications of pesticides, petroleum hydrocarbons, and metals in railroad right-of-ways.

Based on the use of the site as a roadway prior to the ban on leaded gasoline in 1992, unpaved areas near the roadway such as landscaping may have been impacted with ADL. The potential presence of ADL represents a REC for the site.

4.3. City Directories

Available historical city directories from 1920 through 2013 were reviewed by EDR to evaluate facilities of potential concern, which may have been historically located at or near



the site. City directories are provided in Appendix C. The site addresses were not listed prior to 1950.

Table 4 – Historical City Directory Listings

Table 4 – Historical City Directory Listings					
Year	Site Address Listings	Source			
1920 to 1946	3201, 3300, 3305, and 3531 Newport Boulevard: • Not Listed	Santa Ana Directory Company, Western Directory Company, Kaasen Directory Company, Pacific Telephone, Southern California Telephone Company, McCutcheon & Bragonier.			
1950	3300 Newport Boulevard: • Newport Beach City Hall	Pacific Telephone			
1955	3300 Newport Boulevard: • Newport Beach City Hall	Pacific Telephone			
1966	3201 Newport Boulevard: Collier Hal & Son Signal Serv 3300 Newport Boulevard: Newport Beach City Hall 3305 Newport Boulevard: Les Coiffures 3531 Newport Boulevard: Dawson F C Chevron Serv	Pacific Telephone			
1970	3305 Newport Boulevard: • Hair West	General Telephone Co. of California			
1975	3201 Newport Boulevard: Newport Beach Office 3305 Newport Boulevard: Janzel Import Co. Hair West Janzel Boutique 3531 Newport Boulevard: Crofts Chevron Standard Service	Luskey Brothers and Company			
1980	3201 Newport Boulevard: Newport Beach Office 3300 Newport Boulevard: Newport Beach City Hall 3531 Newport Boulevard: Crofts Chevron Standard Service Crofts Geo & Barbara	Pacific Telephone			
1986	3201 Newport Boulevard: • Newport Beach Office 3305 Newport Boulevard: • Hair West Haircutters	Pacific Bell			



Table 4 – Historical City Directory Listings

\$ 7	Table 4 – Historical City Directory Listings				
Year	Site Address Listings	Source			
1995	3201 Newport Boulevard: • Wells Fargo Bank • Newport Lido 3300 Newport Boulevard: • Newport Beach City Hall 3305 Newport Boulevard: • Sunglass Plus	Pacific Bell			
2002	3201 Newport Boulevard: Blockbuster Inc 3300 Newport Boulevard: Newport Beach City Hall 3305 Newport Boulevard: Las Fajitas Newport Chicken Peninsula Cleaners Smith, Hugh Sunglass Plus Supercuts	Cole Information Services			
2003	3201 Newport Boulevard: • Blockbuster Video • Smith, Hugh 3300 Newport Boulevard: • Newport Beach City Hall 3305 Newport Boulevard: • Supercuts Newport Beach • Las Fajitas	Haines Company			
2008	3300 Newport Boulevard: Newport Beach City Hall 3305 Newport Boulevard: Mi Amore Boutique Sunglasses Plus Torino New Jerseys Pizza Newport Fresh Las Fajitas Phillys Original Cheese Steak Let It Roll Mauve	Cole Information Services			
2013	3300 Newport Boulevard: Newport Beach City Hall 3305 Newport Boulevard: Extract Juice Bar Newport Fresh Japanese Grill Las Fajitas Supercuts	Cole Information Services			



The use of the 3201 Newport Boulevard portion of the site as a gasoline station represents a REC. The use of the 3531 Newport Boulevard portion of the site as a gasoline station is further discussed in Section 6.13. The use of the 3305 Newport Boulevard portion of the site as a dry cleaner represents a REC.

4.4. Historical Title Records

Title records were not provided by the client for review.

4.5. Building Permits

Ninyo & Moore reviewed building permits at the City of Newport Beach Department of Building and Safety for the 3201 Newport Boulevard site address. Building permits were reviewed on the City of Newport Beach website for the 3201, 3300, 3305, and 3531 Newport Boulevard site addresses. No permits were found for the 3300, 3305, and 3531 Newport Boulevard site addresses.

3201 Newport Boulevard: A permit issued in 1960 to Signal Oil Company described the installation of one 7,500-gallon UST. A permit issued in 1965 to Signal Oil Company described the removal of a 7,500-gallon UST because it had leaked and installation of two 5,000-gallon USTs. A permit issued in 1973 to Texaco described the removal of two 7,500-gallon fuel USTs, one 3,000-gallon fuel UST, and one 120-gallon waste oil UST. A permit issued in 1973 to Los Angeles Federal Savings and Loan described the demolition of the service station and construction of the current site building. Various permits indicated that the site was occupied by Signal Oil Company from at least 1960 to 1967, Pride Oil Company in 1969, Texaco in 1973, Los Angeles Federal Savings and Loan from at least 1973 to 1974, Great American Bank from at least 1986 to 1989, Wells Fargo from at least 1990 to 1991, Blockbuster Video in 1997, and Wachovia Bank in 2007.

Based on the presence of USTs at the 3201 Newport Boulevard portion of the site, lack of information regarding potential releases or regulatory closure for the USTs, these documents represent a REC. No other building and safety documents were found pertaining to the site.



3204 Marcus Avenue: A new building permit for a duplex and garages was dated 1952. A permit was found for a single family residence to be demolished was dated 1973. Other general permits associated with the demolition were found. RECs were not identified.

4.6. Division of Oil and Gas Map and Methane

According to the State of California, Department of Conservation, Division of Oil, Gas, and Geothermal Resources (DOGGR), District 1, Regional Wildcat Map W1-6, Los Angeles, Orange, and Southern Los Angeles Basin, the site lies within the administrative boundaries of the Newport Oil Field. Multiple plugged, idle, or active oil wells were observed within a 1 mile radius of the site. No oil wells were observed on the site.

The site is likely within a methane zone of Newport Beach and if habitable structures are planned for the project, they should be designed in accordance with the City of Newport Beach standards.

4.7. Historical Topographic Maps

Historical topographic maps were provided by EDR. Site coverage is available for the years 1901, 1902, 1935, 1942, 1951, 1965, 1972, and 1981. Historical topographic maps are provided in Appendix C.

In the 1901 and 1902 maps, the site appeared to be developed as a road way with the Southern Pacific railroad crossing the site at 3201 Newport Boulevard and the remainder of the site appeared vacant. In the 1935 map, the site was developed with a roadway and the Southern Pacific railroad and the remainder of the site was a mix of developed and vacant properties. In the 1942, 1951, 1965, 1972, and 1981 maps the site appeared to be developed as a roadway in a "built-up" area. Topographic maps were not indicative of a REC at the site. Based on the use of the site as a roadway prior to the ban on leaded gasoline in 1992, unpaved areas near the roadway such as landscaping may have been impacted with ADL. The potential presence of ADL represents a REC for the site.

4.8. Previous Report and Documents

Previous reports and documents were not provided for review.



5. ENVIRONMENTAL REGULATORY AGENCY INQUIRIES

Based on the site reconnaissance, historical research, and environmental database review, information regarding the site was requested from local government agencies for the addresses of interest, and if available, reviewed by Ninyo & Moore. Agency responses are provided in Appendix C.

5.1. Regional Water Quality Control Board (RWQCB)

Ninyo & Moore made a request to the Santa Ana RWQCB to review records that may be available for the addresses of interest. The RWQCB responded that it has records for the 3300 and 3531 Newport Boulevard site addresses. To date, these files have not yet been available for review. This is considered a data gap.

Ninyo & Moore reviewed records on the State Water Resources Control Boards (SWRCB) GeoTracker website (GeoTracker) for additional information regarding the site. No additional information was found.

5.2. South Coast Air Quality Management District

Ninyo & Moore reviewed the South Coast Air Quality Management Districts (SCAQMD's) Facility Information Detail Search (FINDS) website for permits regarding the addresses of interest. According to the FINDS website, no records are available for the site.

5.3. Orange County Fire Authority

Ninyo & Moore made a request to the Orange County Fire Authority (OCFA) records that may be available for the addresses of interest. The OCFA has not responded to that request at the time of this writing. This is considered a data gap.

5.4. Orange County Health Care Agency (OCHCA)

Ninyo & Moore made requests to the OCHCA records that may be available for the addresses of interest. The OCHCA responded that it has records for the 3300 and 3305 Newport Boulevard addresses for UST and hazardous waste, respectively. To date, these files have not yet been available for review. This is considered a data gap.



5.5. California Department of Toxic Substances Control (DTSC)

Ninyo & Moore made requests to the DTSC for records that may be available for the addresses of interest. According to the DTSC records for the site do not exist.

6. ENVIRONMENTAL DATABASE REPORT REVIEW

EDR performed a computerized environmental information database search dated October 11, 2013 (Appendix D). The EDR report included federal, state, and local databases. The search radius was expanded by ¼-mile from the site boundary with the exception of the National Priority List (NPL) and RCRA Treatment, Storage, and Disposal (TSD) Facilities, which were expanded by 1 mile and 0.5 mile, respectively. A summary of the environmental databases searched, their corresponding search distance, and number of noted sites of potential environmental concern are presented in the following table.

Table 5 – Summary of Environmental Database Search

Database Name	Agency	Search Radius (miles)	Facilities Listed		
Federal Records					
National Priority List (NPL)	EPA	1	0		
Delisted NPL	EPA	0.25	0		
Sites currently or formerly under review by EPA (CERCLIS)	EPA	0.25	1		
No Further Remedial Activities Planned (CERC-NFRAP)	EPA	0.25	2		
RCRA Corrective Action (CORRACTS)	EPA	0.25	0		
RCRA Treatment, Storage, and Disposal (TSD) Facilities	EPA	0.5	0		
RCRA Large/Small Quantity Generators List (LQ/SQ-GEN)	EPA	0.25	7		
Federal Engineering and Institutional Controls (IC/EC)	EPA	0.25	0		
Emergency Response Notification System (ERNS) List	EPA	0.25	16		
State and Local Reco	rds				
State Sites	DTSC	0.25	3		
Permitted solid waste facility/landfills (SWF/LF)	CIWMB	0.25	0		
Leaking Underground Storage Tank (LUST) Lists	SWRCB	0.25	13		
Spills, Leaks, Investigation, and Cleanup (SLIC) List	RWQCB	0.25	0		
Registered UST List	SWRCB	0.25	13		
Voluntary Cleanup Program Sites (VCP)	DTSC	0.25	0		
Additional Environmental Records					
Cortese	DTSC/SWRCB	0.25	1		
Historical Cortese	DTSC/SWRCB	0.25	10		

Table 5 – Summary of Environmental Database Search

Database Name	Agency	Search Radius (miles)	Facilities Listed
US Brownfields	EPA	0.25	0
Indian Reservations	USGS	0.25	0

Notes:

CERCLIS - Comprehensive Environmental Response, Compensation and Liability Information System

CIWMB - California Integrated Waste Management Board

DTSC - Department of Toxic Substances Control

EPA - United States Environmental Protection Agency

RWQCB - California Regional Water Quality Control Board

SWRCB - State Water Resources Control Board

USACE - United States Army Corps of Engineers

The following paragraphs describe the databases that contain noted properties of potential environmental concern and include a discussion of the regulatory status of the facilities and potential environmental impact to the subject site. Based on our review of groundwater monitoring data from the 3001 Newport Boulevard facility located adjacent to the southwestern portion of the site, groundwater flow in the site vicinity is tidally influenced and has been recorded flowing generally to the northeast. Locations of potential areas of concern are shown on Figure 3.

6.1. National Priorities List (NPL): Distance Searched – 1 mile

The NPL is the United States Environmental Protection Agency (EPA) database of uncontrolled or abandoned hazardous waste properties listed for priority remedial actions under the Superfund program.

Neither the site nor properties located within the searched distance are listed on this database.

6.2. Proposed and Delisted National Priorities List (NPL): Distance Searched – ¹/₄ mile

The Proposed NPL database lists properties that are currently being evaluated for priority remedial actions for the Superfund program. The Delisted NPL database includes properties that are deleted from the NPL database based upon the National Oil and Hazardous



Substances Pollution Contingency Plan. This deletion takes place after no further response to the NPL is appropriate.

Neither the site nor properties located within the searched distance are listed on this database.

6.3. Comprehensive Environmental Response, Compensation and Liability Information System (CERCLIS) List: Distance Searched – ½ mile

The CERCLIS database contains properties which are either proposed or on the NPL and properties which are in the screening and assessment phase for possible inclusion on the NPL.

The site was not listed on this database. One facility, Cagney Trust, at the southwest corner of 32nd Street and Newport Boulevard was listed on this database. The facility was adjacent to the southwest and upgradient of the site. The status of the facility is "NFRAP-Site does not qualify for the NPL based on existing information" as of 2000. Based on the regulatory status, it is unlikely this facility listing has impacted the environmental integrity of the site.

6.4. CERCLIS/No Further Remedial Action Planned (NFRAP) List: Distance Searched $-\frac{1}{4}$ mile

CERCLIS sites designated as NFRAP have been removed from the CERCLIS database following an initial investigation where no contamination was found, contamination was removed quickly without the need for the site to be placed on the NPL, or the contamination was not serious enough to require Federal Superfund action or NPL consideration.

The site was not listed on this database. Two facilities were listed on this database. Newport Plating Co. #3 at 2815 Villa Way was located approximately 0.11 miles south-southeast and crossgradient of the site. Newport Plating Co at 2810 Villa Way was located approximately 0.13 miles south-southeast and crossgradient of the site. The status of the facilities were listed as "NFRAP-Site does not qualify for the NPL base on existing information" in 1988 and 1989, respectively. Based on the regulatory status, distance, and direction relative to



groundwater flow, it is unlikely the facilities have impacted the environmental integrity of the site.

6.5. Corrective Action Report: Distance Searched – ¼ mile

The EPA maintains this database of RCRA facilities that are undergoing corrective action. A corrective action order is issued when a release of hazardous waste or constituents into the environment from a RCRA facility has occurred.

Neither the site nor properties located within the searched distance are listed on this database.

6.6. Resource Conservation and Recovery Act (RCRA) Treatment, Storage and Disposal (TSD) Facilities List: Distance Searched – ½ mile

The RCRA TSD database is a compilation by the EPA of facilities that report generation, storage, transportation, treatment, or disposal of hazardous waste.

Neither the site nor properties located within the searched distance are listed on this database.

6.7. Resource Conservation and Recovery Act (RCRA) Generators List: Distance Searched $-\frac{1}{4}$ mile

This list identifies sites that generate hazardous waste as defined by RCRA. Inclusion on this list is for permitting purposes and is not indicative of a release.

The site address of 3305 Newport Boulevard, Suites C and D is listed on this database as Peninsula Cleaners. Peninsula Cleaners was listed on the database as a small quantity generator with no violations as of 1993. However, because the site occupant was a dry cleaner, the database listing represents a REC.

Four facilities: Philips One Hour Photo, Sea Crest Cleaners, Image Graphic, and Newport Plating Co were listed on the database and located either crossgradient or downgradient from the site. The four facilities had no violations. Based on the direction relative to



groundwater flow and the lack of violations, it is unlikely these facilities impacted the environmental integrity of the site.

Two facilities were listed on the database and located upgradient of the site. World Oil Co at 3401 Newport Boulevard adjacent to the west of the site had no violations and is further discussed in Section 6.13. VIP Cleaners at 3121 West Balboa Boulevard was approximately 500 feet southwest of the site and had no violations. Based on the lack of violations and distance from the site, it is unlikely the VIP Cleaners facility impacted the environmental integrity of the site.

6.8. United States Engineering Controls: Distance Searched – ¼ mile

This database is an EPA listing of sites with engineering controls in place, such as various forms of caps, building foundations, liners, and treatment methods intended to eliminate pathways for regulated substances to enter environmental media or affect human health.

Neither the site nor properties located within the searched distance are listed on this database.

6.9. United States Institutional Controls: Distance Searched – ¼ mile

This database is an EPA listing of sites with institutional controls in place, such as administrative measures, groundwater use restrictions, construction restrictions, property use restrictions, and post remediation care requirements, intended to prevent exposure to contaminants remaining on site.

Neither the site nor properties located within the searched distance are listed on this database.

6.10. Emergency Response Notification System (ERNS) List: Distance Searched – ¹/₄ mile

The ERNS database contains information of reported releases of oil and hazardous substances and is maintained by the EPA.



The site is not listed on this database. Sixteen records of releases of oil and/or hazardous substances were listed on the database. Thirteen of the listed facilities were either downgradient or crossgradient of the site and therefore it is not likely that the facilities have impacted the environmental integrity of the site. Three of the facilities were upgradient of the site and separated from the site by a channel of Newport Bay making it unlikely that the upgradient facilities have impacted the environmental integrity of the site.

6.11. State Sites: Distance Searched – 1/4 mile

The State Sites database consists of potential or confirmed hazardous substance release properties.

The site was not listed on this database. Three facilities were listed on this database. The Former Lido Cleaners facility at 3424 Via Lido was located approximately 0.07 miles northeast and downgradient of the site. The status of the facility was refer: local agency as of 2007. The Newport Plating Company #3 facility at 2815 Villa Way was located approximately 0.11 miles south-southeast and crossgradient of the site. The facility status was listed as no further action as of 1988. The Newport Plating Company facility at 2810 Villa Way was located approximately 0.13 mile south-southeast and crossgradient of the site. The status of the facility was listed as "Refer: Other Agency" as of 1987. Based on the distance, direction relative to groundwater flow, and/or regulatory status, it is unlikely these facilities have impacted the environmental integrity of the site.

6.12. Solid Waste Facility/Landfill (SWF/LF) Sites: Distance Searched – ¼ mile

The SWF/LF database consists of open and closed solid waste disposal facilities and transfer stations. The data comes from the Integrated Waste Management Unit Database.

Neither the site nor properties located within the searched distance are listed on this database.



6.13. State Leaking Underground Storage Tank (LUST) Lists: Distance Searched – ¹/₄ mile

Databases of the LUST information system are maintained by the California State Regional Water Quality Control Boards.

The site is listed twice on this database. The site address 3531 Newport Boulevard is listed on the database as Chevron #7100 with the regulatory status "Completed- Case Closed" as of 2001. The site address 3300 Newport Boulevard is listed on the database as Newport Beach City Hall with the regulatory status "Completed-Case Closed" as of 1991. Based on the regulatory status, the listing of the site addresses does not represent a REC.

The following 11 facilities located within the searched distance are listed on the LUST database (some addresses listed multiple times):



Facility, Address, Facility ID Number	Distance/ Direction from Site	Groundwater Gradient (General for Vicinity Flow)	Case Number	Regulatory Status	Closure Date (if applicable)	Environm ental Concern (Y/N)
Unocal #5310 3001 Newport Boulevard	adjacent west	upgradient	*86UT008	Completed – Case Closed	9/16/1986	Y
Unocal #5310 3001 Newport Boulevard	adjacent west	upgradient	T0605937174	Open – Eligible for Closure	3/28/13	Y
German Autos 3000 Newport Boulevard	adjacent northeast	downgradient	T0605900804	Completed – Case Closed	8/5/1988	N
German Autos 3000 Newport Boulevard	adjacent northeast	downgradient	*88UT124	Completed – Case Closed	8/5/1988	N
World Oil Station #42 3401 Newport Boulevard	adjacent west	upgradient	T0605901106	Completed – Case Closed	6/15/2004	N
Mobil 3600 Newport Boulevard	adjacent northeast	downgradient	T0605901340	Completed – Case Closed	12/17/1993	N
Undesignated Parking Area 2809 Newport Boulevard	0.11 mile south- southeast	crossgradient	T0605901199	Completed – Case Closed	11/07/1990	N
Shell Oil 3600 Coast Highway	0.15 mile north	crossgradient	T0605926684	Completed – Case Closed	8/1/2006	N
Harbor Club Marina 3333 Coast Highway	0.23 mile north- northeast	downgradient	T0605901381	Completed – Case Closed	3/10/1997	N
Lido Park Condominiums 601 Lido Park Drive	0.19 mile east- southeast	downgradient	T0605902220	Completed – Case Closed	12/3/1999	N
Delaneys 634 Lido Park Drive	0.21 mile east- southeast	downgradient	T0605901362	Completed – Case Closed	2/18/1993	N

Notes:

* – Record Identification for Orange County LUST

The facility at 3001 Newport Boulevard originally achieved case closure in 1986; however, the facility is currently listed with the regulatory status "Open – Eligible for Closure." The most recent maximum reported concentrations of total petroleum hydrocarbons as gasoline (TPHg) (3,700 micrograms per liter [mg/l]) and benzene (780 mg/l) exceed the cleanup goals for the site and pose a potential vapor encroachment condition (VEC). Based on the reported concentrations of TPHg and benzene in groundwater, the shallow depth to groundwater in the vicinity, and the location of the facility adjacent to the west and upgradient of the site, this facility represents a REC.

Based on the regulatory status of the remaining facilities, the listings on this database do not represent RECs.

6.14. Spills, Leaks, Investigation, and Cleanup (SLIC) List: Distance Searched – ¼ mile Databases of the SLIC Region come from the RWQCB.

Neither the site nor facilities within the searched distance are listed on this database.

6.15. Underground Storage Tank (UST) Registration List: Distance Searched – ¹/₄ mile

UST records are provided by the State Water Resources Control Board's Hazardous Substance Storage Container Database. Inclusion of facilities on this list does not necessarily indicate a release.

The site is listed twice on this database. The site address 3531 Newport Boulevard is listed on the database as Chevron #7100 and is associated with a LUST case with the regulatory status "Completed- Case Closed" as of 2001. The site address 3300 Newport Boulevard is listed on the database as Newport Beach City Hall and is associated with a LUST case with the regulatory status "Completed-Case Closed" as of 1991. Based on the regulatory status, the listing of the site addresses does not represent a REC.

Eleven facilities were listed on this database. Some facilities were listed more than once. Nine of the facilities were located downgradient or crossgradient from the site and therefore it is unlikely that the facilities have impacted the environmental integrity of the site.

The upgradient UNOCAL #5301 facility at 3001 Newport Boulevard adjacent to the west and upgradient of the site was listed on the database. The facility is associated with a LUST case with the status "Open – Eligible for Closure" as of 2013. The most recent maximum reported concentrations of TPHg (3,700 mg/l) and benzene (780 mg/l) exceed the cleanup goals for the site and pose a potential VEC. Based on the reported concentrations of TPHg and benzene in groundwater, the shallow depth to groundwater in the vicinity, and the location of the facility adjacent to the west and upgradient of the site, this facility represents a REC.



The upgradient World Oil Station #42 facility at 3401 Newport Boulevard adjacent to the west and upgradient of the site was listed on this database. The facility is associated with a LUST case with the status "Completed – Case Closed" as of 1986. Based on the regulatory status of the two upgradient facilities, it is unlikely that the facility has impacted the environmental integrity of the site.

6.16. Voluntary Cleanup Program Sites: Distance Searched – ¼ mile

This database is a California Environmental Protection Agency listing of properties involved in the voluntary remediation program.

Neither the site nor properties located within the searched distance are listed on this database.

6.17. Brownfields: Distance Searched – ¼ mile

This database is a DTSC tracking system of California Brownfields sites.

Neither the site nor properties located within the searched distance are listed on this database.

6.18. Cortese List: Distance Searched – ¼ mile

The sites for this list are designated by the SWRCB, CIWMB, and DTSC for tracking of LUST, SWF/LFS, and EnviroStor/Response facilities.

The site was not listed on this database. One facility, Newport Plating Company at 2810 Villa Way approximately 0.13 mile south-southeast and crossgradient of the site was listed on this database. The status of the facility was "Refer: Other Agency as of 1987. Based on the distance and direction relative to groundwater flow, it is unlikely the facility impacted the environmental integrity of the site.



6.19. Historical Cortese List: Distance Searched – ¼ mile

The sites for this list are designated by the SWRCB, CIWMB, and DTSC for tracking of LUST, SWF/LFS, and EnviroStor/Response facilities. This database is no longer updated by the agencies.

The site is listed twice on this database. The site address 3531 Newport Boulevard is listed on the database as Chevron #7100 and is associated with a LUST case with the regulatory status "Completed- Case Closed" as of 2001. The site address 3300 Newport Boulevard is listed on the database as Newport Beach City Hall and is associated with a LUST case the regulatory status "Completed-Case Closed" as of 1991. Based on the regulatory status, the listing of the site addresses does not represent a REC.

Eight facilities were listed on this database. Six facilities were located downgradient or crossgradient and had regulatory status of "Completed – Case Closed." Based on the distance, direction relative to groundwater flow, and/or regulatory status, it is unlikely these facilities impacted the environmental integrity of the site.

The upgradient UNOCAL #5301 facility at 3001 Newport Boulevard adjacent to the west and upgradient of the site was listed on the database. The facility is associated with a LUST case with the status "Open – Eligible for Closure" as of 2013. The most recent maximum reported concentrations of TPHg (3,700 mg/l) and benzene (780 mg/l) exceed the cleanup goals for the site and pose a VEC. Based on the reported concentrations of TPHg and benzene in groundwater, the shallow depth to groundwater in the vicinity, and the location of the facility adjacent to the west and upgradient of the site, this facility represents a REC.

The upgradient World Oil Station #42 facility at 3401 Newport Boulevard adjacent to the west and upgradient of the site was listed on this database. The facility is associated with a LUST case with the status "Completed – Case Closed" as of 1986. Based on the regulatory status of the two upgradient facilities, it is unlikely that the facility has impacted the environmental integrity of the site.



6.20. Indian Reservation: Distance Searched – ¼ mile

USGS map layer portrays Indian administered land within the United States with an area equal to or greater than 640 acres.

No Indian reservation land was found to be within the searched distance.

7. PHYSICAL SETTING

The following sections include discussions of topographic, geologic, and hydrogeologic conditions in the vicinity of the site based upon our document review and our visual reconnaissance of the site and adjacent areas.

7.1. Topographic Conditions

Based on our review of the USGS 7.5-Minute Series Newport Beach, California, Topographic Quadrangle Map, dated 1965 (Photorevised 1981), the site has a surface elevation of approximately 10 feet above mean seal level (MSL). Drainage in the vicinity slopes gently to the northwest toward Newport Harbor.

7.2. Geologic Conditions

The site is located along the southwesterly edge of the Los Angeles Basin approximately 0.25 miles from the Pacific Ocean. The site is located in a region which contains several active faults, including the Newport-Inglewood fault zone which is approximately 1.5 miles from the site. Review of referenced geologic maps (Morton, 2004) indicates that the site is underlain by eolian and estuarine deposits. These deposits are described as consisting of unconsolidated sand, silt, and clay with variable amounts of organic matter.

7.3. Soil Conditions

Review of referenced geologic maps (Morton, 2004) indicates that the site is underlain by eolian and estuarine deposits. These deposits are described as consisting of unconsolidated sand, silt, and clay with variable amounts of organic matter.



7.4. Hydrogeologic Conditions

Groundwater information for the site was not available. Ninyo & Moore reviewed the SWRCB GeoTracker website for groundwater information in the site vicinity. According to GeoTracker, World Oil Marketing Company Service Station #42 at 3401 Newport Boulevard, adjacent to the west of the site, groundwater was measured in 2004, at elevations between 2.5 and 6.5 feet below ground surface (bgs). Groundwater flow direction was reportedly only minimally tidally influenced and had been recorded flowing generally to the northeast.

The nearest surface water to the site is Newport Harbor located adjacent to the west of the 3201 Newport Boulevard and 3204 Marcus Avenue portions of the site and approximately 500 feet to the north and east of the site. The Pacific Ocean is located approximately 1,500 feet southwest of the site. No other natural surface water bodies, including ponds, streams, or other bodies of water, are present within the site vicinity.

8. SITE RECONNAISSANCE

On October 10, 2013, Mr. Patrick Cullip of Ninyo & Moore conducted a site reconnaissance of the site. Selected photographs taken during the site reconnaissance are included in Appendix A. The inspection included a reconnaissance of the site, and the adjacent area.

During the site reconnaissance, Ninyo & Moore looked for several indicators of potential environmental impacts to the project including significant staining or degraded pavement, USTs, aboveground storage tanks (ASTs), storage of hazardous materials and wastes, groundwater monitoring wells and remediation systems, dry cleaning facilities, transformers, pesticide use, industrial facilities, current or historic gasoline stations, distressed vegetation, and the presence of pits, ponds, or lagoons.

8.1. Newport Boulevard From Via Lido to 30th Street

Newport Boulevard is an asphalt-paved two-lane road (in both directions) with a landscaped median at the intersection of Via Lido. No evidence of hazardous waste storage or use was



observed in this area. No indication of spills, releases or storage of hazardous substances was observed in this area. RECs were not identified for this area of the site.

8.2. 3201, 3300, 3305, and 3531 Newport Boulevard and 3204 Marcus Avenue

The property at 3201 Newport Boulevard is an unoccupied commercial building. The property at 3204 Marcus Avenue is an asphalt-paved parking lot. The portion of the property at 3300 Newport Boulevard included in the site is landscaped with grass. The portion of the property at 3305 Newport Boulevard included in the site is commercial buildings. The portion of the property at 3531 Newport Boulevard included in the site is landscaped with grass. No evidence of hazardous waste storage or use was observed in this area. No indication of spills, releases or storage of hazardous substances was observed in this area. RECs were not identified for this area of the site. In addition, based on the age of construction, this building is suspected to contain asbestos containing materials, lead based pain, and universal waste.

8.3. Adjacent Properties

Adjacent properties to the north, south, east, and west were occupied by commercial and residential properties. A 76 gasoline station at 3401 Newport Boulevard was located adjacent to the west of the site. The facility is associated with a closed LUST case (further discussed in Section 6.13) and it is unlikely the facility has impacted the environmental integrity of the site.

8.4. Physical Limitations

Entry to the site building at 3201 Newport Boulevard was not provided at the time of the site reconnaissance. As this building is currently unoccupied and was formerly used as a bank, video rental store, and city offices, it is unlikely that this former occupant's use of the site building has impacted the environmental integrity of the site. However, as discussed in Section 4.5, the site formerly was a gasoline station and the UST may still be present.



8.5. Use and Storage of Hazardous Substances and Petroleum Products

No hazardous substance or petroleum product storage or use was observed on the site. No hazardous substances were observed stored outside any of the adjacent businesses during the site reconnaissance with the exception of the gasoline stations discussed in Section 6.13.

8.6. Storage and Disposal of Hazardous Wastes

Evidence of on-site hazardous waste generation, storage, or disposal was not observed on the site during the site reconnaissance.

8.7. Unidentified Substance Containers

No unidentified substance containers were observed on the site during the site reconnaissance.

8.8. Aboveground and Underground Storage Tanks

No indications of ASTs or USTs were observed on the site during the site reconnaissance.

8.9. Evidence of Releases

Indications of a potential release of hazardous substance, including stressed vegetation or soil staining, odors, leaks, pools of liquids, or spills, were not observed on the site during the site reconnaissance.

8.10. Polychlorinated Biphenyls

Neither pole-mounted or pad mounted transformers were observed on the site at the time of the site reconnaissance.

8.11. Suspect Asbestos-Containing Materials (ACMs)

This ISA does not include an asbestos survey.

8.12. Lead-Based Paint (LBP)

This ISA does not include a LBP survey. However, due to the construction age of the building at 3201 Newport Boulevard, LBPs are suspected. In addition, lead is also suspected in the street paint striping.



8.13. Wastewater Systems

Wastewater systems, such as clarifiers, sumps, pits, grease traps, and floor drains, were not observed at the subject site or adjacent properties at the time of the reconnaissance.

8.14. Storm Water Systems

Storm water systems were observed on the Newport Boulevard portion of the site at the time of the site reconnaissance. Storm water was directed via gutters to storm drains. Stains or odors were not observed in gutters or storm drains.

8.15. Wells

Groundwater monitoring wells were observed on the 3001 Newport Boulevard property adjacent to the west of the site. One groundwater monitoring well associated with the 3001 Newport Boulevard facility was observed in Newport Boulevard on the site. Other evidence of wells was not observed during the site reconnaissance on the site or adjacent properties.

8.16. Other On-Site and Off-Site Potential Environmental Concerns

Other on or off-site potential environmental concerns were not noted.

8.17. Surface/Subsurface Structures

No subsurface structures were observed during the site reconnaissance.

8.18. Other Environmental Issues

No other environmental issues were noted during site reconnaissance.

9. INTERVIEW

The site owners/representatives were not available for interview.

Ninyo & Moore provided a copy of the all appropriate inquiries (AAI) questionnaire to the City of Newport Beach, which was completed by Mr. Andy Tran. Mr. Tran was not aware of any information relevant to RECs for the site.



10. FINDINGS, OPINIONS, AND CONCLUSIONS

Based upon the results of this ISA, the following findings, opinions, and conclusions are provided.

10.1. Findings and Opinions

The following presents a summary of findings and opinions associated with this ISA performed for the site, including known or potential RECs, historical RECs, and de minimis environmental conditions (i.e., conditions that generally do not present a material risk of harm to public health or the environment):

- The project site is Newport Boulevard from the intersection of Via Lido (in the north) to 30th Street (in the south) as well as portions of 3300, 3305 and 3531 Newport Boulevard and the entire properties at 3201 Newport Boulevard 3204 Marcus Avenue in the city of Newport Beach, California. Newport Boulevard is an asphalt-paved two-lane road in both directions, with a landscaped median at the intersection of Via Lido. The property at 3201 Newport Boulevard is an unoccupied commercial building. The property at 3204 Marcus Avenue is an asphalt-paved parking lot. The portion of the property at 3300 Newport Boulevard included in the site is landscaped with grass. The portion of the property at 3305 Newport Boulevard included in the site is commercial buildings. The portion of the property at 3531 Newport Boulevard included in the site is landscaped grass.
- The Newport Boulevard portion of the site has been a paved roadway since at least 1929 to the present. The road was identified as Central Avenue from at least 1929 until 1945. From 1945 to the present the roadway was identified as Newport Boulevard. The long term use of the site as a roadway prior to the ban on leaded gasoline in 1992 represents a REC based on the potential presence of ADL. In addition, lead is suspected to be present in the street paint striping.
- The 3201 Newport Boulevard portion of the site was occupied by a Southern Pacific railroad ROW from at least 1929 to 1945. From approximately 1945 to at least 1966 this portion of the site was occupied by a gasoline station. From approximately 1966 to at least 2008 this portion of the site was occupied by a commercial building used as offices, banks, and a video rental store. At the time of the site reconnaissance the site building was unoccupied. The presence of the Southern Pacific railroad ROW and the gasoline service station represent RECs. In addition, based on the age of construction, this building is suspected to contain asbestos containing materials, lead based pain, and universal waste.
- The 3204 Marcus Avenue portion of the site was vacant from at least 1929 to 1945. From approximately 1945 to 1966 this portion of the site was occupied by residential



properties. From at least 1966 to the time of the site reconnaissance this portion of the site was occupied by a parking lot.

- The 3305 Newport Boulevard portion of the site was occupied by a Southern Pacific railroad ROW from at least 1929 to 1945. From approximately 1945 to the present, this portion of the site was occupied by commercial businesses including hair dressers and restaurants and from at least 1993 to 2002 this portion of the site (Suite M) was occupied by a dry cleaner. The presence of the Southern Pacific railroad ROW and the dry cleaner represent RECs.
- The 3300 Newport Boulevard portion of the site was vacant from approximately 1929 to 1950. From approximately 1950 to the present, this portion of the site has been occupied by Newport Beach City Hall. The Newport Beach City Hall buildings were unoccupied at the time of the site reconnaissance. The 3300 Newport Boulevard address was identified on the LUST database with a closure date of 1991.
- The 3531 Newport Boulevard portion of the site was occupied by a Southern Pacific railroad ROW from at least 1929 to 1945. From approximately 1945 to 1980 this portion of the site was occupied by a gasoline station. The gasoline station was a LUST case which received closure in 2001. From approximately 2001 to the present, this portion of the site has been a landscaped park.
- Adjacent properties to the north are commercial and residential properties. Adjacent properties to the south are commercial and residential properties. Adjacent properties to the east are commercial properties and the former Newport Beach City Hall. Adjacent properties to the west are commercial including a gasoline station at 3401 Newport Boulevard associated with a LUST case which received closure in 2004.
- The following former facilities were identified in Sanborn Fire Insurance Maps: gasoline stations at 2920, 3020, and 3201 Newport Boulevard; a printing business at 3011 Newport Boulevard; and an auto repair shop at 3010 Newport Boulevard. These former facilities represent RECs based on the types of businesses historically occupying the properties, the likely release of petroleum hydrocarbons and/or volatile organic compounds from the businesses operations, and the lack of regulatory investigation or closure.
- The upgradient former UNOCAL #5301 facility (currently vacant property) at 3001 Newport Boulevard adjacent to the west and upgradient of the site was listed on the LUST database. Multiple monitoring wells were observed on the facility and one monitoring well was located in Newport Boulevard on the site. The facility is associated with a LUST case with the status "Open Eligible for Closure" as of 2013. The most recent maximum reported concentrations of TPHg (3,700 mg/l and benzene (780 mg/l) exceed the cleanup goals for the site and pose a potential VEC. Based on the reported concentrations of TPHg and benzene in groundwater, the shallow depth to groundwater in the



vicinity, and the location of the facility adjacent to the west and upgradient of the site, this facility represents a REC.

- Other facilities listed on the databases do not represent RECs.
- Groundwater monitoring wells associated with the facility at 3001 Newport Boulevard were observed adjacent to the west of the site and one groundwater monitoring well was observed on the site in Newport Boulevard.
- The site is located in the Newport Oil Field. The potential presence of methane in soil gas is a suspected REC for the site.
- Neither pole-mounted or pad-mounted transformers were observed on the site at the time of the site reconnaissance.
- The Santa Ana RWQCB and the OCHCA responded to Ninyo & Moore's request for records for site addresses. To date, these files have not yet come available for review. To date, the Orange County Fire Authority has not yet responded to our request for records. This is considered a data gap.

10.2. Conclusions

RECs were evaluated generally as defined in ASTM Practice E 1527-05; however, the ISA was not conducted in accordance with ASTM Practice E1527-05. This assessment revealed the following RECs;

- The long term use of the site as a roadway prior to the ban on leaded gasoline in 1992 represents a REC based on the potential presence of ADL. In addition, lead is suspected to be present in street traffic striping.
- The presence of the SP railroad adjacent to the west of the site and crossing the 3201 Newport Boulevard portion of the site represents a REC based on the common applications of pesticides, petroleum hydrocarbons, and metals in railroad ROWs.
- The following former facilities identified in Sanborn Fire Insurance Maps represent RECs: gasoline stations at 2920, 3020, and 3201 Newport Boulevard; a printing business at 3011 Newport Boulevard; and an auto repair shop at 3010 Newport Boulevard.
- The former dry cleaner at the 3305 Newport Boulevard portion of the site identified in City Directory records represents a REC.
- The open LUST case at 3001 Newport Boulevard represents a potential VEC and a REC.



- Recommendations
- Ninyo & Moore recommends the following:
- Review records at the Santa Ana RWQCB and OCHCA for the site, when available and update this report as appropriate.
- Perform a subsurface investigation and human health risk assessment at the site to determine potential impacts to the health of construction workers involved in subsurface activities.
- Conduct ADL and traffic paint stripe surveys for the site.
- Survey for ACMs, LBP, and universal waste should be conducted for the building at 3201 Newport Boulevard, prior to demolition.
- If habitable structures are planned for the project, they should also be designed in accordance with applicable requirements of the City of Newport Beach with regard to methane.



11. ENVIRONMENTAL PROFESSIONAL STATEMENT

I declare that, to the best of my professional knowledge and belief, I meet the definition of Environmental Professional as defined by §312.10 of 40 Code of Federal Regulations (CFR) 312. I have the specific qualifications based on education, training, and experience to assess a property of the nature, history, and setting of the subject property. I have developed and performed the all appropriate inquiries in conformance with the standards and practices set forth in 40 CFR Part 312.

John Jay Roberts, PG, CEG

Senior Geologist

October 30, 2013

Date




12. REFERENCES

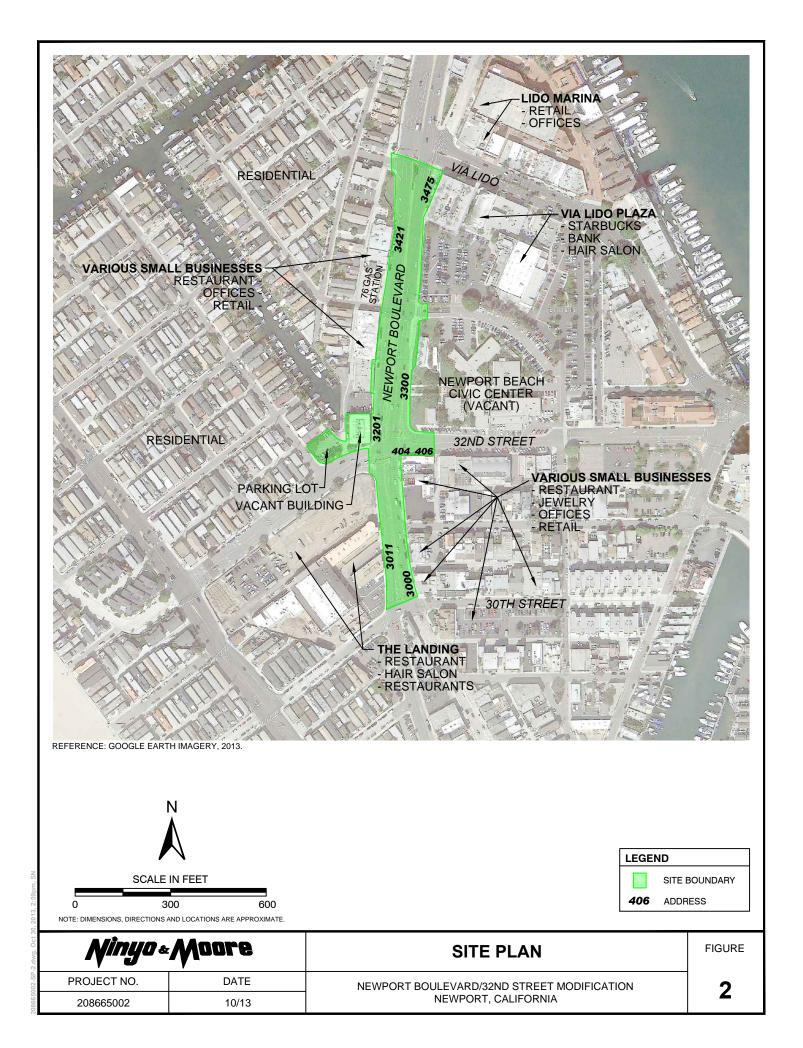
- California State Water Resources Board, 2013, GeoTracker Website, http://geotracker.swrcb.ca.gov/.
- City of Newport Beach, 2013, Permit Search by Address Website, http://www.newportbeachca.gov/index.aspx?page=1062.
- EDR, 2013a, The EDR Radius Map Report, Newport Boulevard, dated October 11.
- EDR, 2013b, The EDR Aerial Photo Decade Package, Newport Boulevard, dated October 1.
- EDR, 2013c, Certified Sanborn Map Report, Newport Boulevard, dated September 30.
- EDR, 2013d, EDR Historical Topographic Map Report, Newport Boulevard, dated September 27.
- EDR, 2013e, The EDR City Directory Abstract, Newport Boulevard, dated October 14.
- Morton, D.M., 2004, Preliminary Digital Geologic Map of the Santa Ana 30' x 60' Quadrangle, Southern California, Version 2.0: United States Geological Survey, Open-File Report 99-172, Scale 1:100,000.
- United States Geological Survey, 1965 (Photorevised 1981), 7.5-Minute Topographic Quadrangle Map Newport Beach, California.

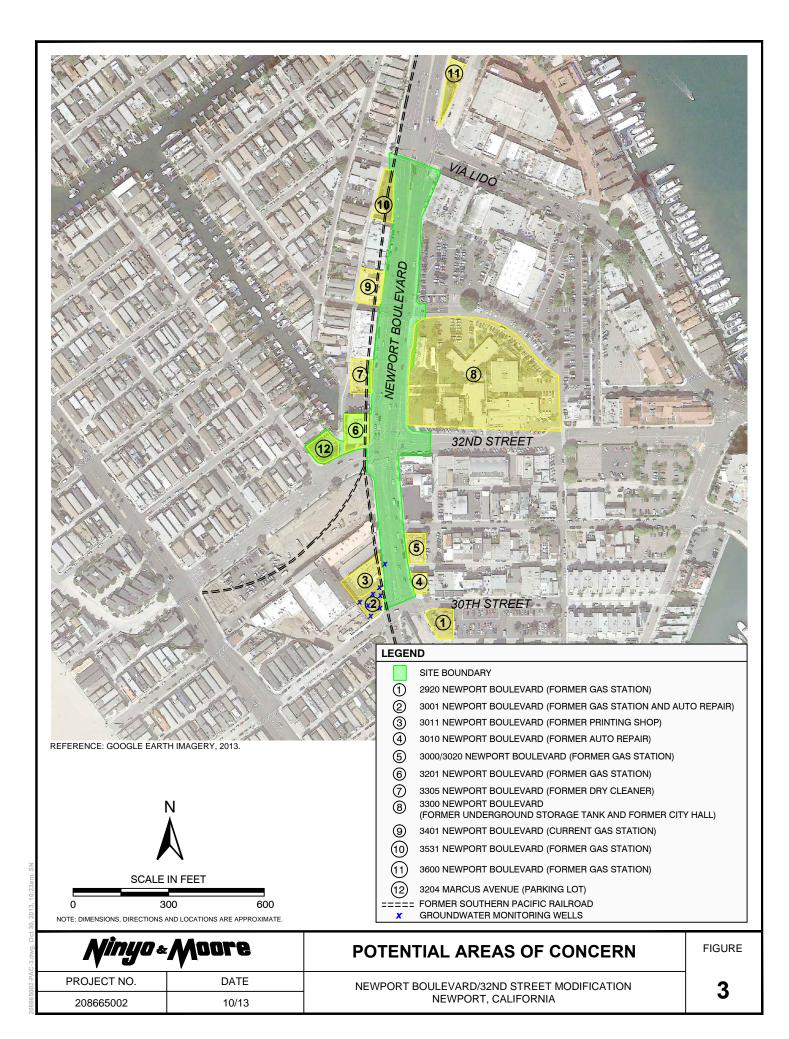






-1.dwg, Oct	<i>Ninyo «</i> Moore		SITE LOCATION		
002-SL	PROJECT NO.	DATE	NEWPORT BOULEVARD/32ND STREET MODIFICATION	1	
2086650	208665002	10/13	NEWPORT, CALIFORNIA		





APPENDIX A

PHOTOGRAPHIC DOCUMENTATION





Photograph 1: Looking south at the northern portion of the site.



Photograph 2: Looking north at the northern portion of the site.



Photograph 3: Looking southwest at the northern portion of the site, beyond which is a small park.



Photograph 4: Looking west at the northern portion of the site, beyond which is the 76 service station at 3401 Newport Boulevard.



Photograph 5: Looking northwest at the central portion of the site and former bank building at 3201 Newport Boulevard.



Photograph 6: Looking southwest at the parking lot at 3204 Newport Boulevard on the southern portion of the site.



Photograph 7: Looking east at the former Civic Center at 3300 Newport Boulevard.



Photograph 8: Looking west at the central portion of the site, beyond which is 3305 Newport Boulevard.



Photograph 9: Looking north at the southern portion of the site.



Photograph 10: Looking south at the southern portion of the site.

5



Photograph 11: Looking northwest away from the site at the Newport Boulevard/Via Lido intersection, beyond which are residential properties.



Photograph 12: Looking east away from the northern portion of the site at Via Lido and various small businesses.



Photograph 13: Looking east away from the southern portion of the site at 30th Street and various small businesses.



Photograph 14: Looking south away from the site at Newport Boulevard/30th Street, beyond which are various small businesses.

7



Photograph 15: Looking west away from the southern portion of the site at 30th Street and residential properties.

APPENDIX B

USER PROVIDED INFORMATION



PHASE I ESA QUESTIONNAIRE

Purpose: The property described below is referred hereafter as the "Site". The purpose of this questionnaire is to facilitate the Environmental Professional in conducting an Environmental Assessment of the Site on behalf of its Client. Please answer this questionnaire to the best of your ability by providing your personal as well as the institutional knowledge of your organization regarding the Site.

Site description:					
City public right-of-way, Newport Blvd between 30th St to Via Lido					
Form Completed By:	A 1 =				
Name:	Andy Iran	You are:			
Organization:	aty of Newport Beach	The current owner			
Address:	100 Civic Center Drive, Newport Beach, CA	The current occupant			
Telephone Number:	100 Civic Center Drive, Newport Beach, CA 949-644-3315	Past owner			
Email:	atran@newportbeachca.gov	Past occupant			
Signature:	Mus Jum	eate Completed: 10-24-13			
•	t not limited to) hazardous materials, pesticides, herbicid	les, petroleum products, or			
hazardous waste Currently or Formerly Brought/Used/Stored on Site?					
Has the site been graded or fill	material ever brought onto the Site?				
Are or were Underground or Aboveground Storage Tanks Currently or Formerly Present On Site?					
No					
Are you aware of any releases of hazardous materials or petroleum products onto the ground, groundwater or surface					
waters of the Site?					
Are or were there any wells, septic systems, or clarifier on the Site?:					

Documents of Interest		Available	
Do You Have Any of the Following Documents of Interest With Respect to the Site:	YES	NO	
Phase I Environmental Site Assessment Reports		×	
Phase II Environmental Site Assessment with Subsurface Investigation Reports		X	
Environmental Audit Reports		X	
Property Information Sheet (Non-Residential properties)		X	
Environmental Permits (NPDES, industrial wastewater, solid waste, hazardous waste, etc.)		X	
Underground or Aboveground Tank Registration		X	
Hazardous Waste Generator Notices or Reports		X	
Material Safety Data Sheets (for chemicals in quantities greater than 5 gallons)		入	
Community Right-to-Know Plans		X	
Spill Prevention and Control Plans		X	
Past or Current Violation Notices at the Site		X	
Environmental Liens on the Site		X	
Geotechnical Investigations or Studies		X	
Other Reports		X	

Knowledge With Respect to the Subject Property		
Do You Possess Knowledge Regarding Any of the Following with Respect to the Subject Site:	YES	NO
Pending, Threatened, Past Litigation Involving Hazardous Materials/Petroleum Products		X
Pending, Threatened, Past Admin. Proceedings Involving Hazardous Materials/Petroleum Products		X
Government Notice of Violation of Environmental Laws		义
Government Notice of Possible Liability Involving Hazardous Materials/Petroleum Products		X

According to the All Appropriate Inquiry (A Environmental Site Assessments, the "use mental professional in order to qualify for Brownfields Revitalization Act of 2001. Ple site. Failure to provide this information cou	er" of the assessment Landowner Liability Pr ease check yes or no a	must provide the following informati otections (LLPs) offered by the Sma and provide any additional informati	ion, if available, to the environ- all Business Liability Relief and on you may have regarding the
(1) Environmental cleanup liens that are Are you aware of any environmental clean law?			der federal, tribal, state, or local
Yes If yes, please explain:	No		
(2) Activity and land use limitations tha	at are in place on the	site or that have been filed or rec	corded in a registry (40 CFR
312.26). Are you aware of any activity use limitation are in place at the site and/or have been fi	ns (AULs), such as en	gineering controls, land use restrict	ions, or institutional controls that
☐ Yes	No		
If yes, please explain:			
(3) Specialized knowledge or experience	e of the nerson/dens	ertment requesting the Phase I Es	A and socking to qualify for
the landowner liability protections (40 C As the user of this ESA, do you have any sexample, are you involved in the same line so that you would have specialized knowled	CFR 312.28). specialized knowledge e of business as the ci	or experience related to the prope urrent or former occupants of the pr	rty or adjoining properties? For operty or an adjoining property
☐ Yes	X No		
If yes, please explain:			
(4) Relationship of the purchase price to	o the fair market val	so of the muonesty if it was not	out winets d (40 OFF 040 00)
Does the purchase price offered for this price between the purchase price and the fair mation is known or believed to be at the property of th	roperty reasonably refi narket value, have you operty?	ect the fair market value of the prop considered whether the lower purc	perty? If there is a difference hase price is because contami-
		he City's public righ	
(5) Commonly known or reasonably as a Are you aware of commonly known or reasonably as a environmental professional to identify cond (a) Do you know the past uses of the prop (b) Do you know of specific chemicals that (c) Do you know of spills or other chemical (d) Do you know of any environmental clear	sonably ascertainable ditions indicative of rel erty? t are present or once value of the service to the taken th	information about the property that eases or threatened releases? For vere present at the property? iken place at the property?	would help the example, as user,
☐ Yes 1	No No		
If yes, please explain:			
(6) The degree of obviousness of the pr the contamination by appropriate inves As the user of this ESA, based on your kn point to the presence or likely presence of	stigation (40 CFR 312 owledge and experien	.31). ce related to the property, are there	8 8 8 8 8 8 8 8 8 8 8 8 8 8 8 8 8 8 8 8
☐ Yes	No No		
If yes, please explain:	A NO		
Andy Tran	Mu	no Juli	10-24-13
Print Name	Signature	0	Date

PHASE I ESA/AAI REQUIREMENTS

APPENDIX C

HISTORICAL DOCUMENTATION AND AGENCY RESPONSES



NEWPORT BLVD

NEWPORT BLVD Newport Beach, CA 92663

Inquiry Number: 3742509.5

October 01, 2013

The EDR Aerial Photo Decade Package



EDR Aerial Photo Decade Package

Environmental Data Resources, Inc. (EDR) Aerial Photo Decade Package is a screening tool designed to assist environmental professionals in evaluating potential liability on a target property resulting from past activities. EDR's professional researchers provide digitally reproduced historical aerial photographs, and when available, provide one photo per decade.

When delivered electronically by EDR, the aerial photo images included with this report are for ONE TIME USE ONLY. Further reproduction of these aerial photo images is prohibited without permission from EDR. For more information contact your EDR Account Executive.

Thank you for your business.
Please contact EDR at 1-800-352-0050
with any questions or comments.

Disclaimer - Copyright and Trademark Notice

This Report contains certain information obtained from a variety of public and other sources reasonably available to Environmental Data Resources, Inc. It cannot be concluded from this Report that coverage information for the target and surrounding properties does not exist from other sources. NO WARRANTY EXPRESSED OR IMPLIED, IS MADE WHATSOEVER IN CONNECTION WITH THIS REPORT. ENVIRONMENTAL DATA RESOURCES, INC. SPECIFICALLY DISCLAIMS THE MAKING OF ANY SUCH WARRANTIES, INCLUDING WITHOUT LIMITATION, MERCHANTABILITY OR FITNESS FOR A PARTICULAR USE OR PURPOSE. ALL RISK IS ASSUMED BY THE USER. IN NO EVENT SHALL ENVIRONMENTAL DATA RESOURCES, INC. BE LIABLE TO ANYONE, WHETHER ARISING OUT OF ERRORS OR OMISSIONS, NEGLIGENCE, ACCIDENT OR ANY OTHER CAUSE, FOR ANY LOSS OF DAMAGE, INCLUDING, WITHOUT LIMITATION, SPECIAL, INCIDENTAL, CONSEQUENTIAL, OR EXEMPLARY DAMAGES. ANY LIABILITY ON THE PART OF ENVIRONMENTAL DATA RESOURCES, INC. IS STRICTLY LIMITED TO A REFUND OF THE AMOUNT PAID FOR THIS REPORT. Purchaser accepts this Report AS IS. Any analyses, estimates, ratings, environmental risk levels or risk codes provided in this Report are provided for illustrative purposes only, and are not intended to provide, nor should they be interpreted as providing any facts regarding, or prediction or forecast of, any environmental risk for any property. Only a Phase I Environmental Site Assessment performed by an environmental professional can provide information regarding the environmental risk for any property. Additionally, the information provided in this Report is not to be construed as legal advice.

Copyright 2013 by Environmental Data Resources, Inc., All rights reserved. Reproduction in any media or format, in whole or in part, of any report or map of Environmental Data Resources, Inc., or its affiliates, is prohibited without prior written permission.

EDR and its logos (including Sanborn and Sanborn Map) are trademarks of Environmental Data Resources, Inc. or its affiliates. All other trademarks used herein are the property of their respective owners.

Date EDR Searched Historical Sources:

Aerial Photography October 01, 2013


Target Property:

NEWPORT BLVD


Newport Beach, CA 92663

<u>Year</u>	<u>Scale</u>	<u>Details</u>	<u>Source</u>
1938	Aerial Photograph. Scale: 1"=500'	Flight Year: 1938	Laval
1947	Aerial Photograph. Scale: 1"=500'	Flight Year: 1947	Fairchild
1953	Aerial Photograph. Scale: 1"=500'	Flight Year: 1953	Pacific Air
1963	Aerial Photograph. Scale: 1"=500'	Flight Year: 1963	EDR
1972	Aerial Photograph. Scale: 1"=500'	Flight Year: 1972	EDR
1977	Aerial Photograph. Scale: 1"=500'	Flight Year: 1977	Teledyne
1990	Aerial Photograph. Scale: 1"=500'	Flight Year: 1990	USGS
1994	Aerial Photograph. Scale: 1"=500'	/DOQQ - acquisition dates: 1994	EDR
2005	Aerial Photograph. Scale: 1"=500'	Flight Year: 2005	EDR
2009	Aerial Photograph. Scale: 1"=500'	Flight Year: 2009	EDR
2010	Aerial Photograph. Scale: 1"=500'	Flight Year: 2010	EDR
2012	Aerial Photograph. Scale: 1"=500'	Flight Year: 2012	EDR












INQUIRY #: 3742509.5

YEAR: 1972


= 500'




















NEWPORT BLVD

NEWPORT BLVD Newport Beach, CA 92663

Inquiry Number: 3742509.3

September 30, 2013

Certified Sanborn® Map Report



Certified Sanborn® Map Report

9/30/13

Site Name: Client Name:

NEWPORT BLVD Ninyo & Moore

NEWPORT BLVD 475 Goddard

Newport Beach, CA 92663 Irvine, CA 92618

EDR Inquiry # 3742509.3 Contact: Beth Padgett



The complete Sanborn Library collection has been searched by EDR, and fire insurance maps covering the target property location provided by Ninyo & Moore were identified for the years listed below. The certified Sanborn Library search results in this report can be authenticated by visiting www.edrnet.com/sanborn and entering the certification number. Only Environmental Data Resources Inc. (EDR) is authorized to grant rights for commercial reproduction of maps by Sanborn Library LLC, the copyright holder for the collection.

Certified Sanborn Results:

Site Name: NEWPORT BLVD Address: NEWPORT BLVD

City, State, Zip: Newport Beach, CA 92663

Cross Street:

P.O. # 208665002 Project: 208665002 Certification # 0653-4A0C-8513

Maps Provided:

1961 1907

1959

1945

1929

1922 1912



Sanborn® Library search results Certification # 0653-4A0C-8513

The Sanborn Library includes more than 1.2 million Sanborn fire insurance maps, which track historical property usage in approximately 12,000 American cities and towns. Collections searched:

Library of Congress

University Publications of America

✓ EDR Private Collection

The Sanborn Library LLC Since 1866™

Limited Permission To Make Copies

Ninyo & Moore (the client) is permitted to make up to THREE photocopies of this Sanborn Map transmittal and each fire insurance map accompanying this report solely for the limited use of its customer. No one other than the client is authorized to make copies. Upon request made directly to an EDR Account Executive, the client may be permitted to make a limited number of additional photocopies. This permission is conditioned upon compliance by the client, its customer and their agents with EDR's copyright policy; a copy of which is available upon request.

Disclaimer - Copyright and Trademark notice

This Report contains certain information obtained from a variety of public and other sources reasonably available to Environmental Data Resources, Inc. It cannot be concluded from this Report that coverage information for the target and surrounding properties does not exist from other sources. NO WARRANTY EXPRESSED OR IMPLIED, IS MADE WHATSOEVER IN CONNECTION WITH THIS REPORT. ENVIRONMENTAL DATA RESOURCES, INC. SPECIFICALLY DISCLAIMS THE MAKING OF ANY SUCH WARRANTIES, INCLUDING WITHOUT LIMITATION, MERCHANTABILITY OR FITNESS FOR A PARTICULAR USE OR PURPOSE. ALL RISK IS ASSUMED BY THE USER. IN NO EVENT SHALL ENVIRONMENTAL DATA RESOURCES, INC. BE LIABLE TO ANYONE, WHETHER ARISING OUT OF ERRORS OR OMISSIONS, NEGLIGENCE, ACCIDENT OR ANY OTHER CAUSE, FOR ANY LOSS OF DAMAGE, INCLUDING, WITHOUT LIMITATION, SPECIAL, INCIDENTAL CONSEQUENTIAL, OR EXEMPLARY DAMAGES. ANY LIABILITY ON THE PART OF ENVIRONMENTAL DATA RESOURCES, INC. IS STRICTLY LIMITED TO A REFUND OF THE AMOUNT PAID FOR THIS REPORT. Purchaser accepts this Report "AS IS". Any analyses, estimates, ratings, environmental risk levels or risk codes provided in this Report are provided for illustrative purposes only, and are not intended to provide, nor should they be interpreted as providing any facts regarding, or prediction or forecast of, any environmental risk for any property. Only a Phase I Environmental Site Assessment performed by an environmental professional can provide information regarding the environmental risk for any property. Additionally, the information provided in this Report is not to be construed as legal advice.

Copyright 2013 by Environmental Data Resources, Inc. All rights reserved. Reproduction in any media or format, in whole or in part, of any report or map of Environmental Data Resources, Inc., or its affiliates, is prohibited without prior written permission.

EDR and its logos (including Sanborn and Sanborn Map) are trademarks of Environmental Data Resources, Inc. or its affiliates. All other trademarks used herein are the property of their respective owners.

Sanborn Sheet Thumbnails

This Certified Sanborn Map Report is based upon the following Sanborn Fire Insurance map sheets.



1961 Source Sheets







Volume 1, Sheet 4

Volume 1, Sheet 5

Volume 1, Sheet 6

1959 Source Sheets







Volume 1, Sheet 4

Volume 1, Sheet 5

Volume 1, Sheet 6

1945 Source Sheets







Volume 1, Sheet 4

Volume 1, Sheet 5

Volume 1, Sheet 6

1929 Source Sheets







Volume 1, Sheet 4

Volume 1, Sheet 5

Volume 1, Sheet 6

1922 Source Sheets





Volume 1, Sheet Keymap/Sheet1

Volume 1, Sheet 2

Volume 1, Sheet 4

1912 Source Sheets



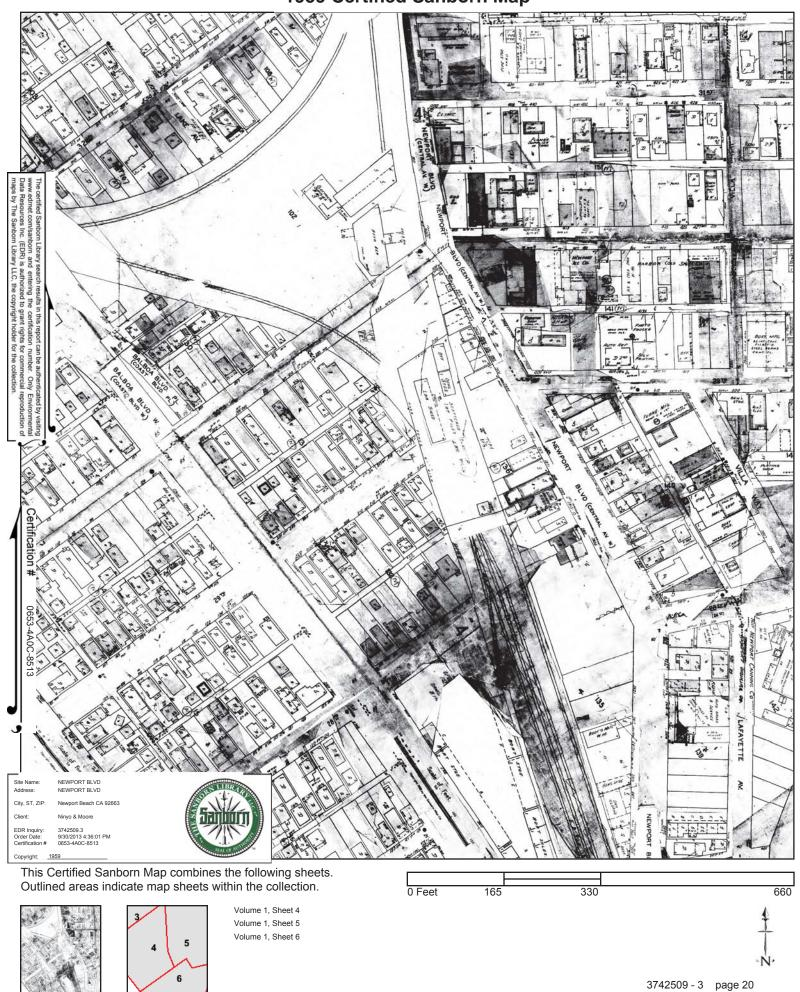
Volume 1, Sheet 2

1907 Source Sheets



Volume 1, Sheet 2















NEWPORT BLVD

NEWPORT BLVD Newport Beach, CA 92663

Inquiry Number: 3742509.3

September 30, 2013

Certified Sanborn® Map Report



Certified Sanborn® Map Report

9/30/13

Site Name: Client Name:

NEWPORT BLVD Ninyo & Moore

NEWPORT BLVD 475 Goddard

Newport Beach, CA 92663 Irvine, CA 92618

EDR Inquiry # 3742509.3 Contact: Beth Padgett



The complete Sanborn Library collection has been searched by EDR, and fire insurance maps covering the target property location provided by Ninyo & Moore were identified for the years listed below. The certified Sanborn Library search results in this report can be authenticated by visiting www.edrnet.com/sanborn and entering the certification number. Only Environmental Data Resources Inc. (EDR) is authorized to grant rights for commercial reproduction of maps by Sanborn Library LLC, the copyright holder for the collection.

Certified Sanborn Results:

Site Name: NEWPORT BLVD Address: NEWPORT BLVD

City, State, Zip: Newport Beach, CA 92663

Cross Street:

P.O. # 208665002 Project: 208665002 Certification # 0653-4A0C-8513

Maps Provided:

1961

1959

1945

1929



Sanborn® Library search results Certification # 0653-4A0C-8513

The Sanborn Library includes more than 1.2 million Sanborn fire insurance maps, which track historical property usage in approximately 12,000 American cities and towns. Collections searched:

✓ Library of Congress

University Publications of America

▼ EDR Private Collection

The Sanborn Library LLC Since 1866™

Limited Permission To Make Copies

Ninyo & Moore (the client) is permitted to make up to THREE photocopies of this Sanborn Map transmittal and each fire insurance map accompanying this report solely for the limited use of its customer. No one other than the client is authorized to make copies. Upon request made directly to an EDR Account Executive, the client may be permitted to make a limited number of additional photocopies. This permission is conditioned upon compliance by the client, its customer and their agents with EDR's copyright policy; a copy of which is available upon request.

Disclaimer - Copyright and Trademark notice

This Report contains certain information obtained from a variety of public and other sources reasonably available to Environmental Data Resources, Inc. It cannot be concluded from this Report that coverage information for the target and surrounding properties does not exist from other sources. NO WARRANTY EXPRESSED OR IMPLIED, IS MADE WHATSOEVER IN CONNECTION WITH THIS REPORT. ENVIRONMENTAL DATA RESOURCES, INC. SPECIFICALLY DISCLAIMS THE MAKING OF ANY SUCH WARRANTIES, INCLUDING WITHOUT LIMITATION, MERCHANTABILITY OR FITNESS FOR A PARTICULAR USE OR PURPOSE. ALL RISK IS ASSUMED BY THE USER. IN NO EVENT SHALL ENVIRONMENTAL DATA RESOURCES, INC. BE LIABLE TO ANYONE, WHETHER ARISING OUT OF ERRORS OR OMISSIONS, NEGLIGENCE, ACCIDENT OR ANY OTHER CAUSE, FOR ANY LOSS OF DAMAGE, INCLUDING, WITHOUT LIMITATION, SPECIAL, INCIDENTAL CONSEQUENTIAL, OR EXEMPLARY DAMAGES. ANY LIABILITY ON THE PART OF ENVIRONMENTAL DATA RESOURCES, INC. IS STRICTLY LIMITED TO A REFUND OF THE AMOUNT PAID FOR THIS REPORT. Purchaser accepts this Report "AS IS". Any analyses, estimates, ratings, environmental risk levels or risk codes provided in this Report are provided for illustrative purposes only, and are not intended to provide, nor should they be interpreted as providing any facts regarding, or prediction or forecast of, any environmental risk for any property. Only a Phase I Environmental Site Assessment performed by an environmental professional can provide information regarding the environmental risk for any property. Additionally, the information provided in this Report is not to be construed as legal advice.

Copyright 2013 by Environmental Data Resources, Inc. All rights reserved. Reproduction in any media or format, in whole or in part, of any report or map of Environmental Data Resources, Inc., or its affiliates, is prohibited without prior written permission.

EDR and its logos (including Sanborn and Sanborn Map) are trademarks of Environmental Data Resources, Inc. or its affiliates. All other trademarks used herein are the property of their respective owners.

Sanborn Sheet Thumbnails

This Certified Sanborn Map Report is based upon the following Sanborn Fire Insurance map sheets.



1961 Source Sheets





Volume 1, Sheet 25

Volume 1, Sheet 29

1959 Source Sheets





Volume 1, Sheet 25

Volume 1, Sheet 29

1945 Source Sheets



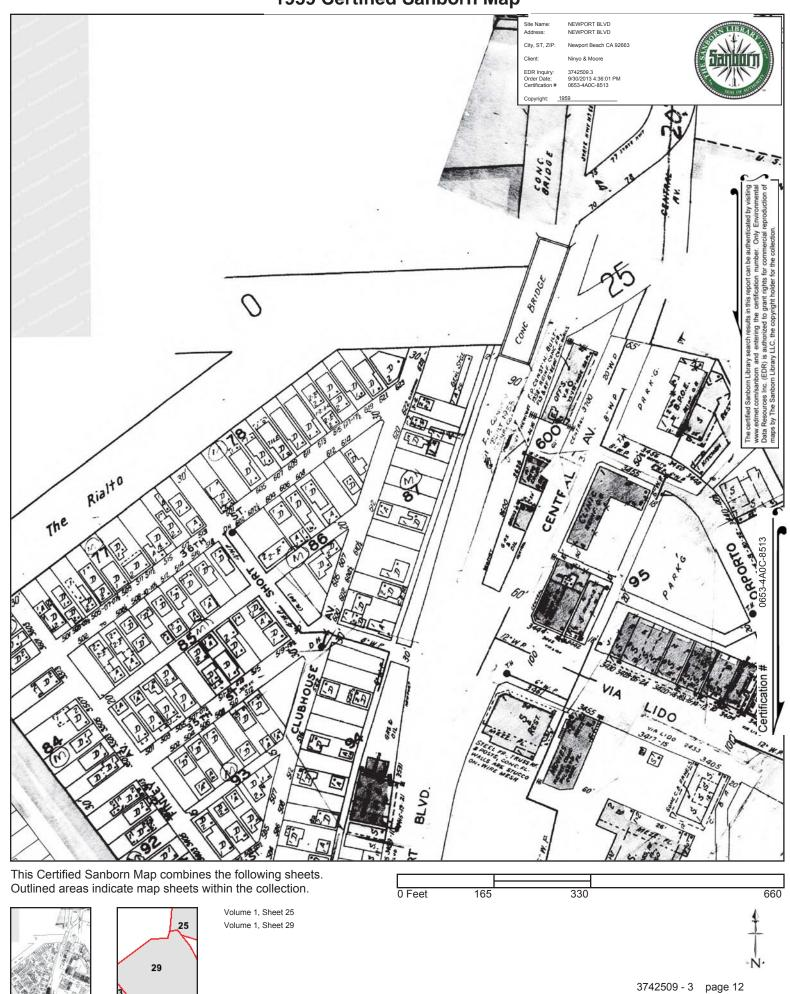
Volume 1, Sheet 25


1929 Source Sheets




Volume 1, Sheet 25









3742509 - 3 page 14

NEWPORT BLVD

NEWPORT BLVD Newport Beach, CA 92663

Inquiry Number: 3742509.3

September 30, 2013

Certified Sanborn® Map Report



Certified Sanborn® Map Report

9/30/13

Site Name: Client Name:

NEWPORT BLVD Ninyo & Moore

NEWPORT BLVD 475 Goddard

Newport Beach, CA 92663 Irvine, CA 92618

EDR Inquiry # 3742509.3 Contact: Beth Padgett



The complete Sanborn Library collection has been searched by EDR, and fire insurance maps covering the target property location provided by Ninyo & Moore were identified for the years listed below. The certified Sanborn Library search results in this report can be authenticated by visiting www.edrnet.com/sanborn and entering the certification number. Only Environmental Data Resources Inc. (EDR) is authorized to grant rights for commercial reproduction of maps by Sanborn Library LLC, the copyright holder for the collection.

Certified Sanborn Results:

Site Name: NEWPORT BLVD Address: NEWPORT BLVD

City, State, Zip: Newport Beach, CA 92663

Cross Street:

P.O. # 208665002 Project: 208665002 Certification # 0653-4A0C-8513

Maps Provided:

1961

1959

1945

1929



Sanborn® Library search results Certification # 0653-4A0C-8513

The Sanborn Library includes more than 1.2 million Sanborn fire insurance maps, which track historical property usage in approximately 12,000 American cities and towns. Collections searched:

✓ Library of Congress

University Publications of America

✓ EDR Private Collection

The Sanborn Library LLC Since 1866™

Limited Permission To Make Copies

Ninyo & Moore (the client) is permitted to make up to THREE photocopies of this Sanborn Map transmittal and each fire insurance map accompanying this report solely for the limited use of its customer. No one other than the client is authorized to make copies. Upon request made directly to an EDR Account Executive, the client may be permitted to make a limited number of additional photocopies. This permission is conditioned upon compliance by the client, its customer and their agents with EDR's copyright policy; a copy of which is available upon request.

Disclaimer - Copyright and Trademark notice

This Report contains certain information obtained from a variety of public and other sources reasonably available to Environmental Data Resources, Inc. It cannot be concluded from this Report that coverage information for the target and surrounding properties does not exist from other sources. NO WARRANTY EXPRESSED OR IMPLIED, IS MADE WHATSOEVER IN CONNECTION WITH THIS REPORT. ENVIRONMENTAL DATA RESOURCES, INC. SPECIFICALLY DISCLAIMS THE MAKING OF ANY SUCH WARRANTIES, INCLUDING WITHOUT LIMITATION, MERCHANTABILITY OR FITNESS FOR A PARTICULAR USE OR PURPOSE. ALL RISK IS ASSUMED BY THE USER. IN NO EVENT SHALL ENVIRONMENTAL DATA RESOURCES, INC. BE LIABLE TO ANYONE, WHETHER ARISING OUT OF ERRORS OR OMISSIONS, NEGLIGENCE, ACCIDENT OR ANY OTHER CAUSE, FOR ANY LOSS OF DAMAGE, INCLUDING, WITHOUT LIMITATION, SPECIAL, INCIDENTAL CONSEQUENTIAL, OR EXEMPLARY DAMAGES. ANY LIABILITY ON THE PART OF ENVIRONMENTAL DATA RESOURCES, INC. IS STRICTLY LIMITED TO A REFUND OF THE AMOUNT PAID FOR THIS REPORT. Purchaser accepts this Report "AS IS". Any analyses, estimates, ratings, environmental risk levels or risk codes provided in this Report are provided for illustrative purposes only, and are not intended to provide, nor should they be interpreted as providing any facts regarding, or prediction or forecast of, any environmental risk for any property. Only a Phase I Environmental Site Assessment performed by an environmental professional can provide information regarding the environmental risk for any property. Additionally, the information provided in this Report is not to be construed as legal advice.

Copyright 2013 by Environmental Data Resources, Inc. All rights reserved. Reproduction in any media or format, in whole or in part, of any report or map of Environmental Data Resources, Inc., or its affiliates, is prohibited without prior written permission.

EDR and its logos (including Sanborn and Sanborn Map) are trademarks of Environmental Data Resources, Inc. or its affiliates. All other trademarks used herein are the property of their respective owners.

Sanborn Sheet Thumbnails

This Certified Sanborn Map Report is based upon the following Sanborn Fire Insurance map sheets.



1961 Source Sheets









Volume 1, Sheet 3

Volume 1, Sheet 4

Volume 1, Sheet 5

Volume 1, Sheet 29

1959 Source Sheets









Volume 1, Sheet 3

Volume 1, Sheet 4

Volume 1, Sheet 5

Volume 1, Sheet 29

1945 Source Sheets







Volume 1, Sheet 3

Volume 1, Sheet 4

Volume 1, Sheet 5

1929 Source Sheets



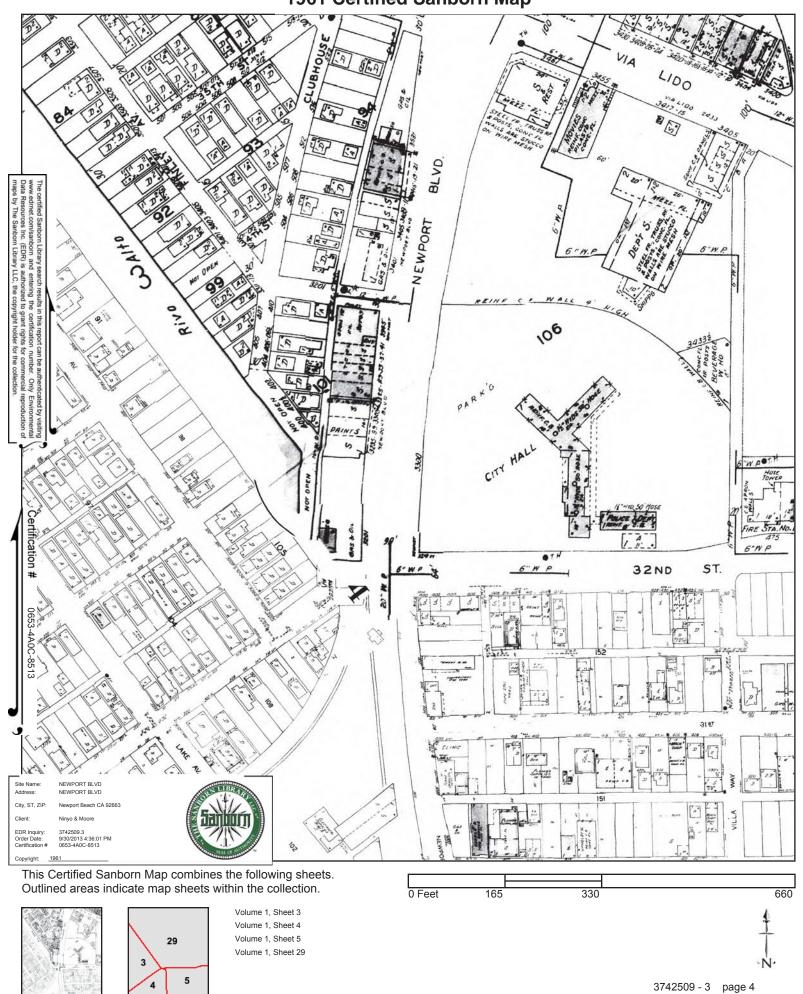


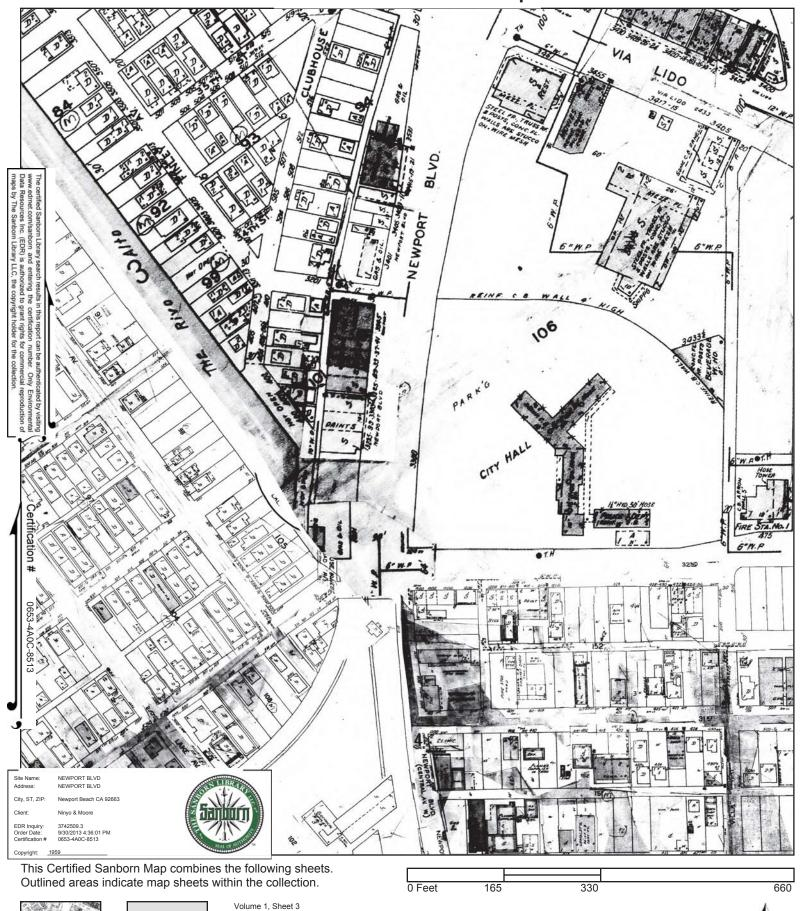


Volume 1, Sheet 3

Volume 1, Sheet 4

Volume 1, Sheet 5





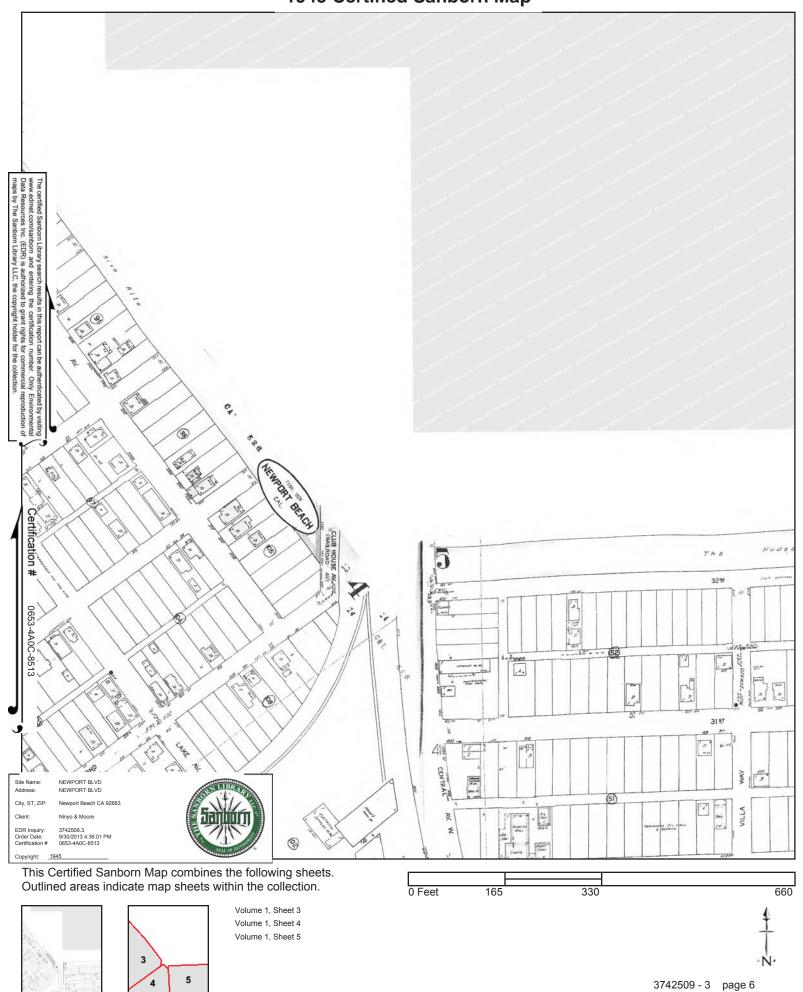


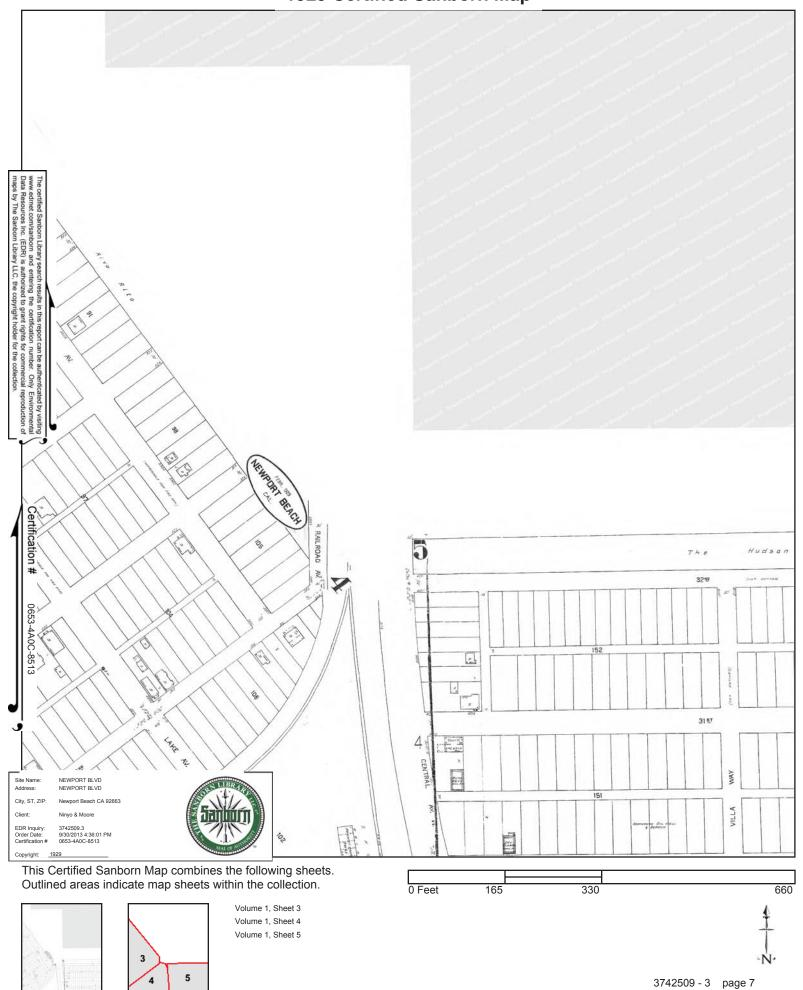


Volume 1, Sheet 3

Volume 1, Sheet 5

Volume 1, Sheet 29





NEWPORT BLVD

NEWPORT BLVD Newport Beach, CA 92663

Inquiry Number: 3742509.4

September 27, 2013

EDR Historical Topographic Map Report



EDR Historical Topographic Map Report

Environmental Data Resources, Inc.s (EDR) Historical Topographic Map Report is designed to assist professionals in evaluating potential liability on a target property resulting from past activities. EDRs Historical Topographic Map Report includes a search of a collection of public and private color historical topographic maps, dating back to the early 1900s.

Thank you for your business.
Please contact EDR at 1-800-352-0050 with any questions or comments.

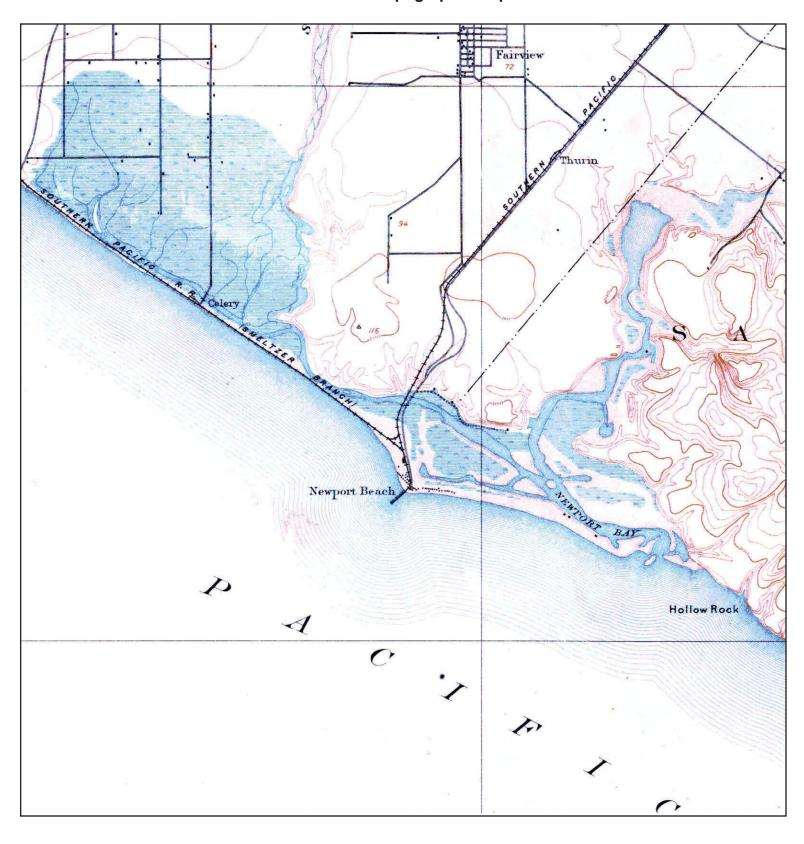
Disclaimer - Copyright and Trademark Notice

This Report contains certain information obtained from a variety of public and other sources reasonably available to Environmental Data Resources, Inc. It cannot be concluded from this Report that coverage information for the target and surrounding properties does not exist from other sources. NO WARRANTY EXPRESSED OR IMPLIED, IS MADE WHATSOEVER IN CONNECTION WITH THIS REPORT. ENVIRONMENTAL DATA RESOURCES, INC. SPECIFICALLY DISCLAIMS THE MAKING OF ANY SUCH WARRANTIES, INCLUDING WITHOUT LIMITATION, MERCHANTABILITY OR FITNESS FOR A PARTICULAR USE OR PURPOSE. ALL RISK IS ASSUMED BY THE USER. IN NO EVENT SHALL ENVIRONMENTAL DATA RESOURCES, INC. BE LIABLE TO ANYONE, WHETHER ARISING OUT OF ERRORS OR OMISSIONS, NEGLIGENCE, ACCIDENT OR ANY OTHER CAUSE, FOR ANY LOSS OF DAMAGE, INCLUDING, WITHOUT LIMITATION, SPECIAL, INCIDENTAL, CONSEQUENTIAL, OR EXEMPLARY DAMAGES. ANY LIABILITY ON THE PART OF ENVIRONMENTAL DATA RESOURCES, INC. IS STRICTLY LIMITED TO A REFUND OF THE AMOUNT PAID FOR THIS REPORT. Purchaser accepts this Report AS IS. Any analyses, estimates, ratings, environmental risk levels or risk codes provided in this Report are provided for illustrative purposes only, and are not intended to provide, nor should they be interpreted as providing any facts regarding, or prediction or forecast of, any environmental risk for any property. Only a Phase I Environmental Site Assessment performed by an environmental professional can provide information regarding the environmental risk for any property. Additionally, the information provided in this Report is not to be construed as legal advice.

Copyright 2013 by Environmental Data Resources, Inc. All rights reserved. Reproduction in any media or format, in whole or in part, of any report or map of Environmental Data Resources, Inc., or its affiliates, is prohibited without prior written permission.

EDR and its logos (including Sanborn and Sanborn Map) are trademarks of Environmental Data Resources, Inc. or its affiliates. All other trademarks used herein are the property of their respective owners.

Historical Topographic Map



N

TARGET QUAD

NAME: SANTA ANA

MAP YEAR: 1901

SERIES: 15

SCALE: 1:62500

SITE NAME: NEWPORT BLVD

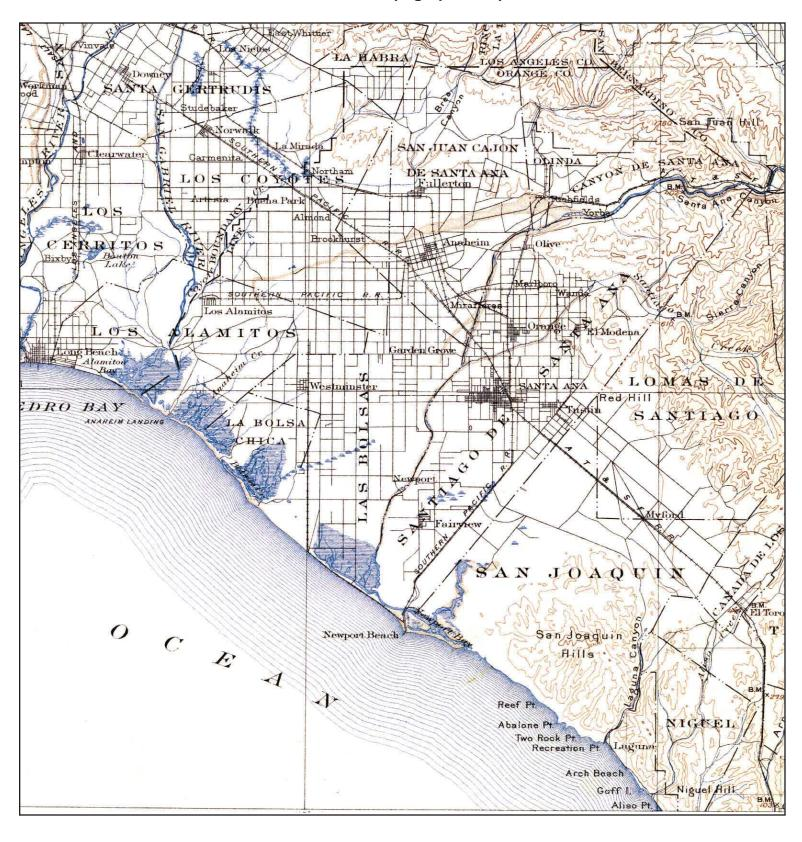
ADDRESS: NEWPORT BLVD

Newport Beach, CA 92663

LAT/LONG: 33.6166 / -117.9304

CLIENT: Ninyo & Moore CONTACT: Beth Padgett

INQUIRY#: 3742509.4 RESEARCH DATE: 09/27/2013



N

TARGET QUAD

NAME: SOUTHERN CA SHEET 1

MAP YEAR: 1901

SERIES: 60

SCALE: 1:250000

SITE NAME: NEWPORT BLVD ADDRESS: NEWPORT BLVD

Newport Beach, CA 92663

LAT/LONG: 33.6166 / -117.9304

CONTACT: Beth Padgett INQUIRY#: 3742509.4 RESEARCH DATE: 09/27/2013

Ninyo & Moore

CLIENT:



N

TARGET QUAD NAME: CORONA

MAP YEAR: 1902

SERIES: 30 SCALE: 1:125000 SITE NAME: ADDRESS:

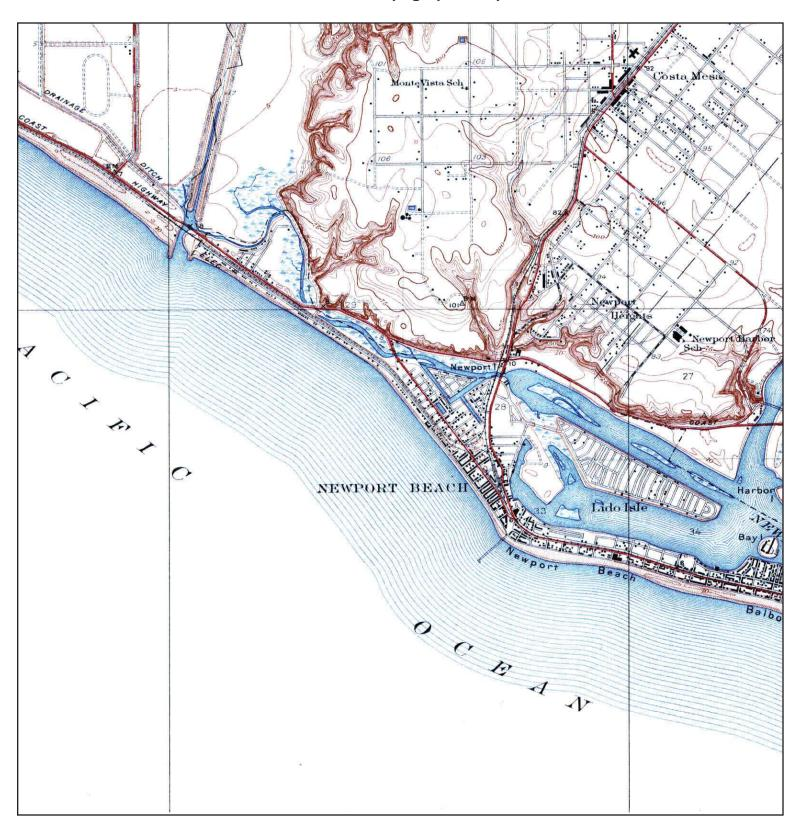
NEWPORT BLVD

NEWPORT BLVD Newport Beach, CA 92663

LAT/LONG: 33.6166 / -117.9304

CLIENT: CONTACT: Ninyo & Moore Beth Padgett 3742509.4

INQUIRY#: 3742509.4 RESEARCH DATE: 09/27/2013



N

TARGET QUAD

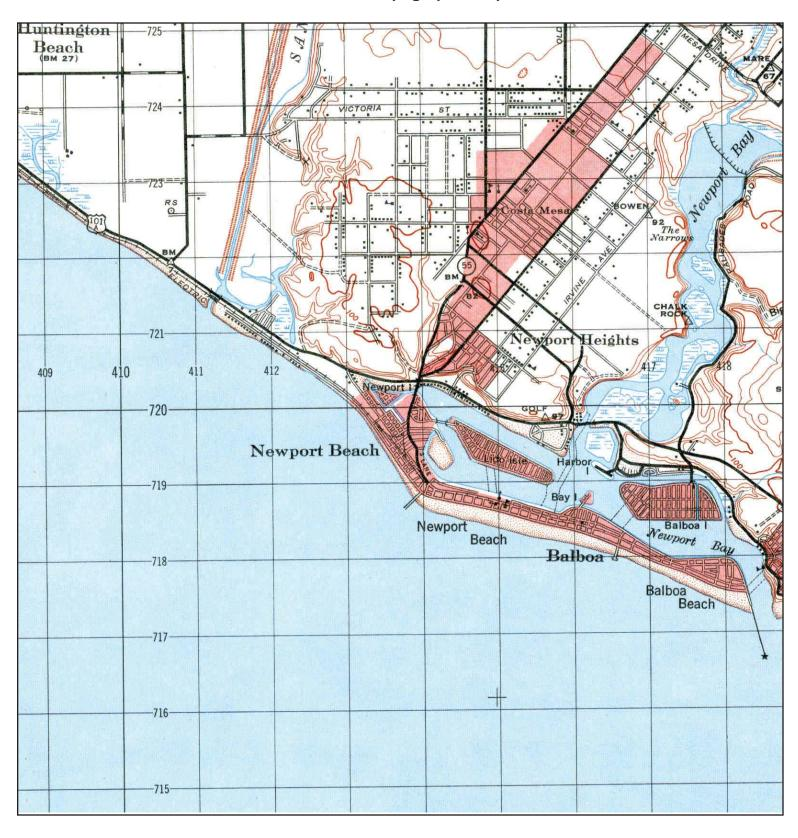
NAME: NEWPORT BEACH

MAP YEAR: 1935

SERIES: 7.5 SCALE: 1:31680 SITE NAME: NEWPORT BLVD ADDRESS: NEWPORT BLVD

Newport Beach, CA 92663

LAT/LONG: 33.6166 / -117.9304



N

TARGET QUAD

NAME: SANTA ANA

MAP YEAR: 1942

SERIES: 15 SCALE: 1:50000 SITE NAME: NEWPORT BLVD

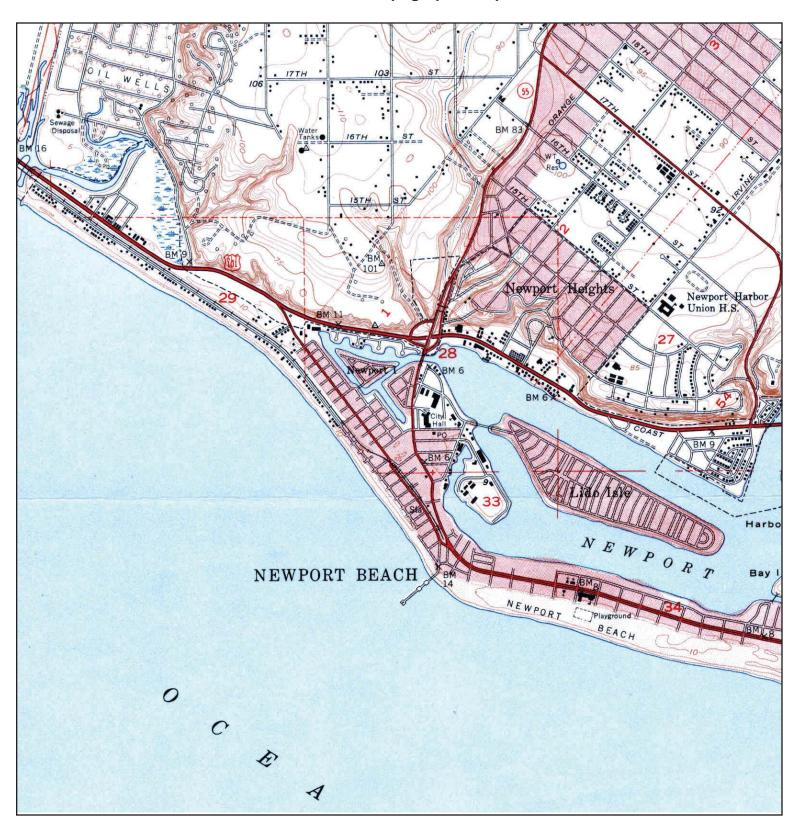
ADDRESS: NEWPORT BLVD

Newport Beach, CA 92663

LAT/LONG: 33.6166 / -117.9304

CLIENT: Ninyo & Moore
CONTACT: Beth Padgett
INQUIRY#: 3742509.4

RESEARCH DATE: 09/27/2013





TARGET QUAD

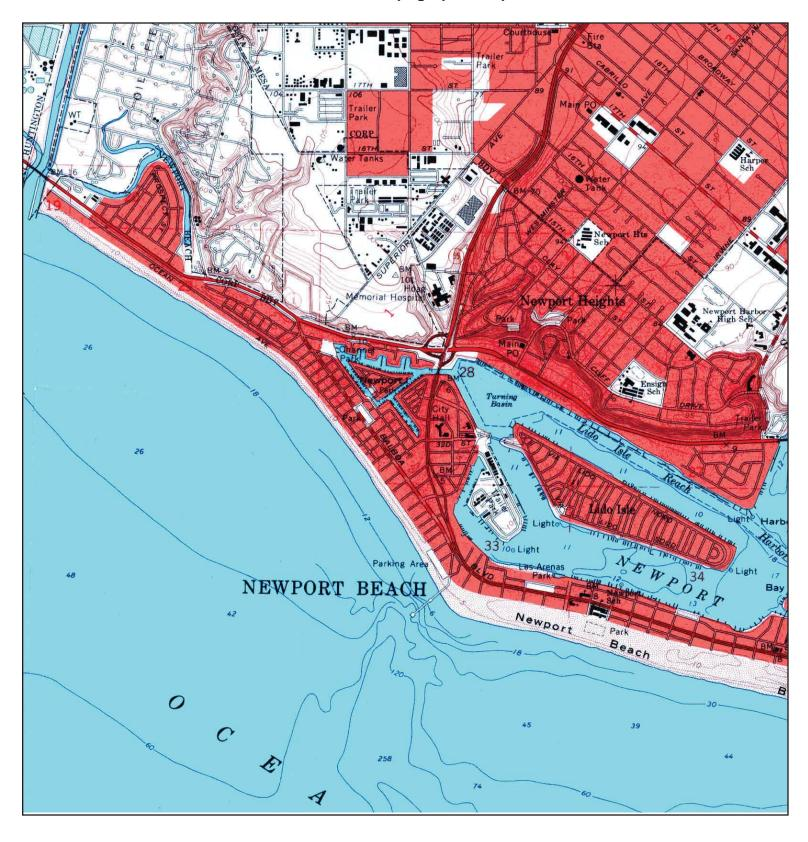
NAME: NEWPORT BEACH

MAP YEAR: 1951

SERIES: 7.5 SCALE: 1:24000 SITE NAME: NEWPORT BLVD ADDRESS: NEWPORT BLVD

Newport Beach, CA 92663

LAT/LONG: 33.6166 / -117.9304



N

TARGET QUAD

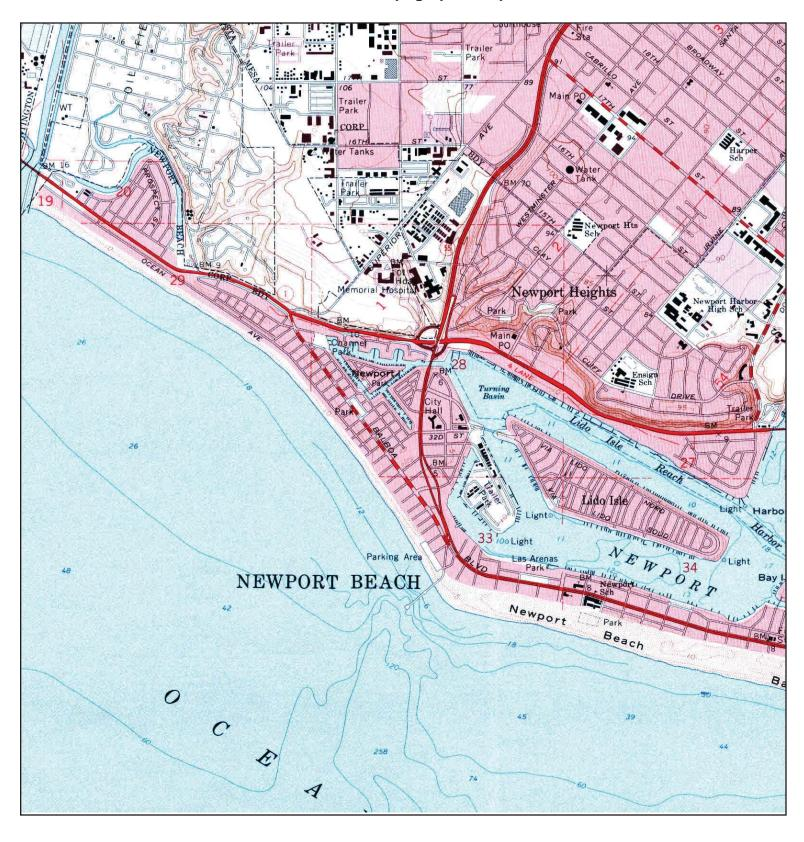
NAME: NEWPORT BEACH

MAP YEAR: 1965

SERIES: 7.5 SCALE: 1:24000 SITE NAME: NEWPORT BLVD ADDRESS: NEWPORT BLVD

Newport Beach, CA 92663

LAT/LONG: 33.6166 / -117.9304



N

TARGET QUAD

NAME: NEWPORT BEACH

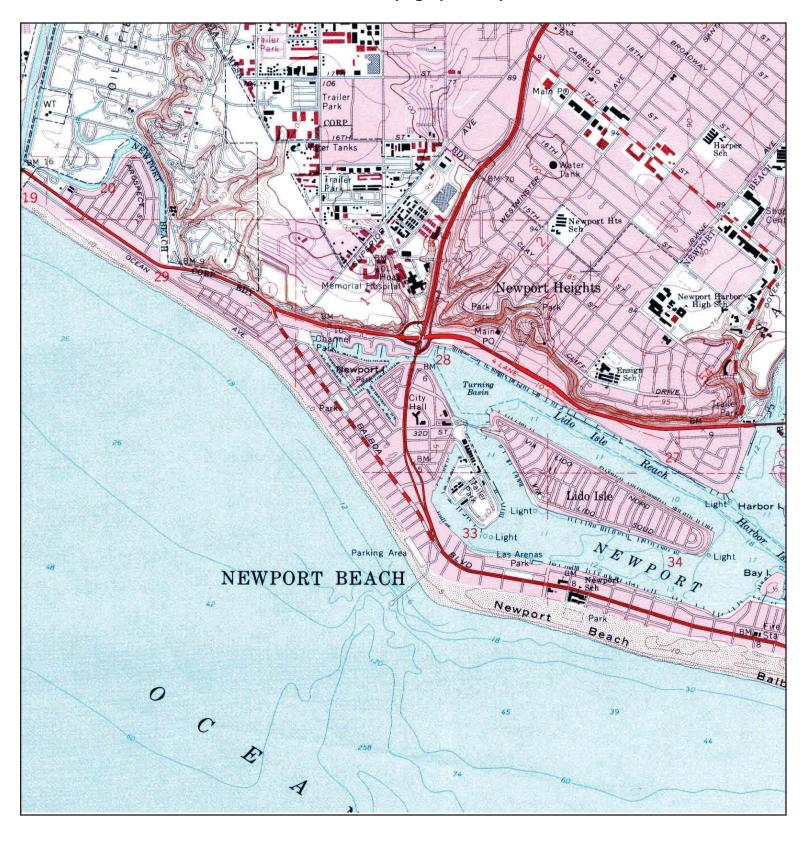
MAP YEAR: 1972

PHOTOREVISED FROM: 1965

SERIES: 7.5 SCALE: 1:24000 SITE NAME: NEWPORT BLVD ADDRESS: NEWPORT BLVD

Newport Beach, CA 92663

LAT/LONG: 33.6166 / -117.9304





TARGET QUAD

NAME: NEWPORT BEACH

MAP YEAR: 1981

PHOTOREVISED FROM: 1965

SERIES: 7.5 SCALE: 1:24000 SITE NAME: NEWPORT BLVD ADDRESS: NEWPORT BLVD

Newport Beach, CA 92663

LAT/LONG: 33.6166 / -117.9304

NEWPORT BLVD

NEWPORT BLVD Newport Beach, CA 92663

Inquiry Number: 3742509.6

October 14, 2013

The EDR-City Directory Abstract



TABLE OF CONTENTS

SECTION

Executive Summary

Findings

City Directory Images

Thank you for your business.Please contact EDR at 1-800-352-0050 with any questions or comments.

Disclaimer - Copyright and Trademark Notice

This Report contains certain information obtained from a variety of public and other sources reasonably available to Environmental Data Resources, Inc. It cannot be concluded from this Report that coverage information for the target and surrounding properties does not exist from other sources. NO WARRANTY EXPRESSED OR IMPLIED, IS MADE WHATSOEVER IN CONNECTION WITH THIS REPORT. ENVIRONMENTAL DATA RESOURCES, INC. SPECIFICALLY DISCLAIMS THE MAKING OF ANY SUCH WARRANTIES, INCLUDING WITHOUT LIMITATION, MERCHANTABILITY OR FITNESS FOR A PARTICULAR USE OR PURPOSE. ALL RISK IS ASSUMED BY THE USER. IN NO EVENT SHALL ENVIRONMENTAL DATA RESOURCES, INC. BE LIABLE TO ANYONE, WHETHER ARISING OUT OF ERRORS OR OMISSIONS, NEGLIGENCE, ACCIDENT OR ANY OTHER CAUSE, FOR ANY LOSS OR DAMAGE, INCLUDING, WITHOUT LIMITATION, SPECIAL, INCIDENTAL, CONSEQUENTIAL, OR EXEMPLARY DAMAGES. ANY LIABILITY ON THE PART OF ENVIRONMENTAL DATA RESOURCES, INC. IS STRICTLY LIMITED TO A REFUND OF THE AMOUNT PAID FOR THIS REPORT. Purchaser accepts this Report "AS IS". Any analyses, estimates, ratings, environmental risk levels or risk codes provided in this Report are provided for illustrative purposes only, and are not intended to provide, nor should they be interpreted as providing any facts regarding, or prediction orforecast of, any environmental risk for any property. Only a Phase I Environmental Site Assessment performed by an environmental professional can provide information regarding the environmental risk for any property. Additionally, the information provided in this Report is not to be construed as legal advice.

Copyright 2013 by Environmental Data Resources, Inc. All rights reserved. Reproduction in any media or format, in whole or in part, of any report or map of Environmental Data Resources, Inc. or its affiliates is prohibited without prior written permission.

EDR and its logos (including Sanborn and Sanborn Map) are trademarks of Environmental Data Resources, Inc. or its affiliates. All other trademarks used herein are the property of their respective owners.

EXECUTIVE SUMMARY

DESCRIPTION

Environmental Data Resources, Inc.'s (EDR) City Directory Abstract is a screening tool designed to assist environmental professionals in evaluating potential liability on a target property resulting from past activities. EDR's City Directory Abstract includes a search and abstract of available city directory data. For each address, the directory lists the name of the corresponding occupant at five year intervals.

Business directories including city, cross reference and telephone directories were reviewed, if available, at approximately five year intervals for the years spanning 1920 through 2013. This report compiles information gathered in this review by geocoding the latitude and longitude of properties identified and gathering information about properties within 660 feet of the target property.

A summary of the information obtained is provided in the text of this report.

RESEARCH SUMMARY

The following research sources were consulted in the preparation of this report. An "X" indicates where information was identified in the source and provided in this report.

<u>Year</u>	Source	<u>TP</u>	<u>Adjoining</u>	Text Abstract	Source Image
2013	Cole Information Services	-	Χ	X	-
2008	Cole Information Services	-	X	X	-
2003	Cole Information Services	-	X	Χ	-
2002	Haines Company	-	X	X	-
2001	Pacific Telephone	-	-	-	-
1997	Pacific Bell	-	-	-	-
1995	Pacific Bell	-	X	Χ	-
1992	Pacific Bell	-	-	-	-
1991	Pacific Bell	-	X	Χ	-
1986	Pacific Bell	-	X	Χ	-
1980	Pacific Telephone	-	X	Χ	-
1975	Luskey Brothers & Co., Inc.	-	X	Χ	-
1971	Luskey Brothers Co., Inc.	-	-	-	-
1970	General Telephone Co., of California	-	X	X	-
1966	Pacific Telephone	-	X	Χ	-
1965	Ross Publications, Inc.,	-	-	-	-
1961	Luskey Brothers & Co.,	-	-	-	-
1960	Luskey Brothers & Co.,	-	-	-	-
1956	Luskey Brothers & Co., Inc.	-	-	-	-
1955	The Pacific Telephone and Telegraph Co.	-	X	Χ	-
1952	Luskeys Directory Service Co.	-	-	-	-
1950	The Pacific Telephone and Telegraph Co.	-	X	X	-
1946	Southern California Telephone Co.	-	X	Χ	-
1945	McCutcheon & Bragonier	-	-	-	-
1941	Southern California Telephone Co.	-	-	-	-

EXECUTIVE SUMMARY

<u>Year</u>	Source	<u>TP</u>	<u>Adjoining</u>	Text Abstract	Source Image
1936	Western Directory Co.	-	-	-	-
1930	Western Directory Co.	-	-	-	-
1926	Pacific Telephone	-	-	-	-
1925	Western Directory Co.	-	-	-	-
1922	Kaasen Directory Co.	-	-	-	-
1921	Western Directory Co.	-	-	-	-
1920	Santa Ana Directory Co.	-	-	-	-

EXECUTIVE SUMMARY

SELECTED ADDRESSES

The following addresses were selected by the client, for EDR to research. An "X" indicates where information was identified.

<u>Address</u>	<u>Type</u>	<u>Findings</u>
3001 newport blvd	Client Entered	X
3000 newport blvd	Client Entered	X
404 32nd St	Client Entered	
406 32nd st	Client Entered	
3201 newport blvd	Client Entered	X
3401 newport blvd	Client Entered	X

TARGET PROPERTY INFORMATION

ADDRESS

NEWPORT BLVD Newport Beach, CA 92663

FINDINGS DETAIL

Target Property research detail.

ADJOINING PROPERTY DETAIL

The following Adjoining Property addresses were researched for this report. Detailed findings are provided for each address.

<u>31ST</u>

400 31ST

<u>Year</u>	<u>Uses</u>	<u>Source</u>
1955	Clarke Theo F dntst	The Pacific Telephone and Telegraph Co.

407 31ST

<u>Year</u>	<u>Uses</u>	<u>Source</u>
1991	BALBOA IMPORT REPAIR	Pacific Bell
1980	Stephenson Motors	Pacific Telephone
	QUALITY DE TAILIN G polshng & waxng	Pacific Telephone
	r Stephenson Nancy I	Pacific Telephone

408 31ST

<u>Year</u>	<u>Uses</u>	<u>Source</u>
1991	CEC Construction & Engineering Co	Pacific Bell
1986	Plumb Cecil L Jr	Pacific Bell
	Plumb Cecil L Jr	Pacific Bell

409 31ST

<u>Year</u>	<u>Uses</u>	<u>Source</u>
1980	Cornucopia Antiques	Pacific Telephone

410 31ST

<u>Year</u>	<u>Uses</u>	<u>Source</u>
1991	City Lights	Pacific Bell
1986	Gilsand Company The	Pacific Bell

411 31ST

<u>Year</u>	<u>Uses</u>	<u>Source</u>
1995	Seaside Marine Electronics	Pacific Bell
1980	Keane Thomas P Electronics Marine Division Of Bilacs Inc	Pacific Telephone
	Electronics Marine Division Of Bilecs Inc	Pacific Telephone

412 31ST

<u>Year</u>	<u>Uses</u>	<u>Source</u>
1995	Parvin Rose A MFCT	Pacific Bell

413 31ST

<u>Year</u>	<u>Uses</u>	<u>Source</u>
1995	Village Home Design	Pacific Bell
	Carol Mc Cann Interiors	Pacific Bell
1991	From Newport Beach Telephones Call	Pacific Bell

414 31ST

<u>Year</u>	<u>Uses</u>	<u>Source</u>
1995	Renet Financial Cdastal Mortgage Services	Pacific Bell
	Peters Gary DC	Pacific Bell
1991	Crumpacker Sam A	Pacific Bell
1986	Accent On You	Pacific Bell
	Janet Kaye Professional MakeUp Artistry	Pacific Bell

416 31ST

<u>Year</u>	<u>Uses</u>	<u>Source</u>
1995	Cannery Paints	Pacific Bell
	South Of France	Pacific Bell
1980	Hilary imes AS ID & Associates	Pacific Telephone
	Sham & Kent archts	Pacific Telephone
	Sham Zachary James archt	Pacific Telephone

417 31ST

<u>Year</u>	<u>Uses</u>	<u>Source</u>
1991	Cox Pacific General Contractors	Pacific Bell
1980	I Moss Louis C	Pacific Telephone
	I Lenores	Pacific Telephone

420 31ST

<u>Year</u>	<u>Uses</u>	<u>Source</u>
1995	Lido Computer Systems	Pacific Bell
	Tax Man	Pacific Bell
	Salvo Anthony Graphic Design	Pacific Bell
1991	Income Tax Man The	Pacific Bell
1980	Grey Rabbit The gift & antiques	Pacific Telephone
	Top Shop	Pacific Telephone

421 31ST

<u>Year</u>	<u>Uses</u>	<u>Source</u>
1995	GRUNOYBILL REALTOR	Pacific Bell
	Shepardson Anthony	Pacific Bell
1980	Brass Light Power Co	Pacific Telephone

422 31ST

<u>Year</u>	<u>Uses</u>	<u>Source</u>
1995	Conlin Mary Co Inc	Pacific Bell
1991	Conlin Mary Co Inc	Pacific Bell
1980	Ziesing R Paul & Betty	Pacific Telephone
	JON ATHANS AN TIQUE S	Pacific Telephone

423 31ST

<u>Year</u>	<u>Uses</u>	<u>Source</u>
1991	Dobbie Schley&8 Associates	Pacific Bell
1986	BRAS E LLE DE S IGN COMPANZ intr desgnr	Pacific Bell
1980	Grandmas Attic	Pacific Telephone
	Parley J Richard & Associates	Pacific Telephone
	BRAS E LLE DE S IGN COMPANZ intr desgnr	Pacific Telephone
	Behind The Times Antiques	Pacific Telephone

425 31ST

<u>Year</u>	<u>Uses</u>	<u>Source</u>
1980	Antique Tiffany House Of Newport Beach	Pacific Telephone
	Tiffany House Antiques Oh Newport &Ich	Pacific Telephone

426 31ST

<u>Year</u>	<u>Uses</u>	<u>Source</u>
1995	Sober LIv Ing By The Sea	Pacific Bell
1986	Portobello Antiques Dorothy Stansburys	Pacific Bell
	Nestkeepers The	Pacific Bell
	Stansbury s Dorothy Portobello Antiques	Pacific Bell
1980	A Little Bit Of Everything	Pacific Telephone
	Braeutigam Dennis & Associates	Pacific Telephone
	Brafford Brad	Pacific Telephone

427 31ST

<u>Year</u>	<u>Uses</u>	<u>Source</u>
1980	Smith Graylin	Pacific Telephone

<u>Year</u> <u>Uses</u> <u>Source</u>

1980 Smith Graphics & Design Pacific Telephone
Smith Graphics & Design Pacific Telephone

Crenshaw Stephen Agency Pacific Telephone

428 31ST

<u>Year</u> <u>Uses</u> <u>Source</u>

1986 Lawrence Ross Salon Pacific Bell

430 31ST

<u>Year</u> <u>Uses</u> <u>Source</u>

1986 Bryant Tommy Pacific Bell

LIDO E LE CTRIC CO Pacific Bell

431 31ST

<u>Year</u> <u>Uses</u> <u>Source</u>

1980 Griset Development Corp Pacific Telephone

riset Georgia Interiors Pacific Telephone

439 31ST

<u>Year</u> <u>Uses</u> <u>Source</u>

1986 Stansbury Tom Antiques Pacific Bell

1980 Marxen Jan AS ID Pacific Telephone

500 31ST

<u>Year</u> <u>Uses</u> <u>Source</u>

1980 Kaai Ernest Pacific Telephone

501 31ST

YearUsesSource1995Gilbert Marlynn BPacific Bell

1995 Gilbert Marlynn B Pacific Bell1991 Castle Designs Inc Pacific Bell

502 31ST

<u>Year</u> <u>Uses</u> <u>Source</u>

1980 Sutton Paul Pacific Telephone
i Mendoza S Pacific Telephone

I Becket K Pacific Telephone

504 31ST

YearUsesSource1986Ransomiller IncPacific Bell

<u>Year</u>	<u>Uses</u>	<u>Source</u>
1986	Miller Plazi Submarine Engineering Assoc	Pacific Bell
	Miller Lorenzo C Submarine Engineering Assoc	Pacific Bell
1980	Miller R	Pacific Telephone
	Miller R	Pacific Telephone
	Mi lier Plazi Submarine Engineering Assoc	Pacific Telephone

505 31ST

<u>Year</u>	<u>Uses</u>	<u>Source</u>
1986	PATfl S ON S AIL DE S IGN	Pacific Bell
1980	PATTIS ON S AIL DE S IGN	Pacific Telephone
	Dinghy Supply Co	Pacific Telephone

506 31ST

<u>Year</u>	<u>Uses</u>	<u>Source</u>
1995	Alta Coffee& Roasting Co	Pacific Bell
1986	Alta Co The	Pacific Bell
1970	SOFTENERS	General Telephone Co., of California

508 31ST

<u>Year</u>	<u>Uses</u>	<u>Source</u>
1986	Bus	Pacific Bell
1980	I Village Emporium The	Pacific Telephone
	VILLAGE E S CROW CO IN C	Pacific Telephone

509 31ST

<u>Year</u>	<u>Uses</u>	<u>Source</u>
1995	Arena Design	Pacific Bell
1980	Merritt James S	Pacific Telephone

510 31ST

<u>Year</u>	<u>Uses</u>	<u>Source</u>
1995	Interport Limited	Pacific Bell
	Grogg Tom Artists & Designers	Pacific Bell
1991	G Grisamore Design Inc	Pacific Bell
1986	CalGil Financial	Pacific Bell
1980	Merritt Jim Picture Framing	Pacific Telephone
	Calif Automotive Research	Pacific Telephone

31ST NS

416 31ST NS

<u>Year</u> <u>Uses</u> <u>Source</u>

1980 Hilary Imes AS ID Pacific Telephone

<u>31ST NB</u>

423 31ST NB

<u>Year</u> <u>Uses</u> <u>Source</u>

1970 Carver Wm P General Telephone Co., of California

506 31ST NB

<u>Year</u> <u>Uses</u> <u>Source</u>

1970 Sealts Herbert S General Telephone Co., of California

31ST ST

400 31ST ST

<u>Year</u>	<u>Uses</u>	<u>Source</u>
1955	Hafenfeld & Co pub accts	The Pacific Telephone and Telegraph Co.
1950	Dolan W J dntst	The Pacific Telephone and Telegraph Co.

402 31ST ST

<u>Year</u>	<u>Uses</u>	Source
1966	Klip Joint The	Pacific Telephone

407 31ST ST

<u>Year</u>	<u>Uses</u>	Source
2013	BEAR FISH COMPANY	Cole Information Services
2003	BALBOA IMPORT REPAIR	Cole Information Services
2002	WESTREMJohn	Haines Company
	BALBOA IMPORT RPR	Haines Company
1995	Balboa Import Repair	Pacific Bell
1986	Balboa Imports	Pacific Bell
1975	LIDO AUTO MARINE	Luskey Brothers & Co., Inc.
1970	LIDO AUTO MARINE	General Telephone Co., of California
1966	LIDO AUTO MARINE	Pacific Telephone
1950	Radio Parts Mfg	The Pacific Telephone and Telegraph Co.

408 31ST ST

<u>Year</u>	<u>Uses</u>	<u>Source</u>
2002	4 BA 9 GERene A	Haines Company
1991	Plumb Cecil L Jr	Pacific Bell

409 31ST ST

<u>Year</u>	<u>Uses</u>	<u>Source</u>
2003	FINTON ASSOCS	Cole Information Services
2002	FINTON ASSOCIATES	Haines Company
1986	Cornucopia Antiques	Pacific Bell
1975	Cornucopia	Luskey Brothers & Co., Inc.
1970	West East	General Telephone Co., of California

410 31ST ST

<u>Year</u>	<u>Uses</u>	<u>Source</u>
2003	USA LOAN	Cole Information Services
	OCCIDENTAL MORTGAGE CORP	Cole Information Services
	SUNBURST MORTGAGE CORP	Cole Information Services
2002	SUNBURST MORTGAGE	Haines Company
	GILCHRISTJenny	Haines Company
1995	Matthews Fred	Pacific Bell
1991	Movin Video Inc	Pacific Bell
	Westport Entertainment Group	Pacific Bell
1975	Galloways	Luskey Brothers & Co., Inc.
1955	GILLMAN PLUMBNG CO	The Pacific Telephone and Telegraph Co.
1950	Gillman Plumbng Co	The Pacific Telephone and Telegraph Co.

411 31ST ST

<u>Year</u>	<u>Uses</u>	Source
2003	SEASIDE MARINE ELECTRONICS	Cole Information Services
2002	ELECTRONICS	Haines Company
	SEASIDEMARINE	Haines Company
1986	Seaside Marine Electronics	Pacific Bell
	Ferry Manne Electnc	Pacific Bell
1975	Electronics Marine Division Of Bilecs Inc	Luskey Brothers & Co., Inc.
	Keane Thomas P Electronics Marine Division Of Bilecs Inc	Luskey Brothers & Co., Inc.
1955	ABC Heating & Ventilating Co	The Pacific Telephone and Telegraph Co.
	Bangert Mary Jane Secretarial Serv	The Pacific Telephone and Telegraph Co.
	Bangert Russell W Inc heatng & ventitng	The Pacific Telephone and Telegraph Co.
	Greene Mary Jane Secretarial Serv	The Pacific Telephone and Telegraph Co.

412 31ST ST

<u>Year</u>	<u>Uses</u>	<u>Source</u>
2013	WENDI YOUNG DESIGN	Cole Information Services
	OATMAN ARCHITECTS INC	Cole Information Services
2008	GREEN TREE FINANCIAL SERVICES	Cole Information Services
	NEWQUIST BERGSTROM EEL RIVE	Cole Information Services
	DESIGN ONE GALLERY	Cole Information Services
	INSIDE FOCUS	Cole Information Services
2003	NEWQUIST & BERGSTROM	Cole Information Services
2002	NEWOUISTJohn	Haines Company
	NEWOUIST&BERGSTR	Haines Company
1995	Kappeler Thomas MD	Pacific Bell
1991	PARVIN ROSE A MFCT	Pacific Bell
	PARVIN CENTER FOR PATTERNS OF EXCELLENCE	Pacific Bell
1986	Newport Harbour Imports	Pacific Bell

413 31ST ST

<u>Year</u>	<u>Uses</u>	<u>Source</u>
2003	MERIDIAN INTERIORS LLC	Cole Information Services
	INSIDE FOCUS	Cole Information Services
2002	INS 1 DEFOCUS	Haines Company
1986	J B Interiors Of Newport	Pacific Bell
1975	Hausers Decor	Luskey Brothers & Co., Inc.
1970	BUTCHER GEO E Electronics Mar Ine	General Telephone Co., of California
1966	ELECTRONICS MARINE	Pacific Telephone
	BUTCHER GEO E Electronics Marine	Pacific Telephone
1955	Beacon Personnel Agcy	The Pacific Telephone and Telegraph Co.
	Brunk Cabinet Shop	The Pacific Telephone and Telegraph Co.

414 31ST ST

<u>Year</u>	<u>Uses</u>	<u>Source</u>
2013	SOME LIKE IT HAUTE	Cole Information Services
	MADDOX A LEE DDS	Cole Information Services
	LE SOLEIL TAILORING & ALTERATION	Cole Information Services
2008	17TH STREET HOLDING LLC	Cole Information Services
	HAUTE MEDICAL INC	Cole Information Services
	A LEE MADDOX DDS A PROFESSIONAL LAW	Cole Information Services
2003	CANNERY EXCHANGE	Cole Information Services
	CANNERY CREATIVES	Cole Information Services

<u>Year</u>	<u>Uses</u>	<u>Source</u>
2002	ROSS Amy	Haines Company
	MINER Guy	Haines Company
	CANNERY EXCHANGE	Haines Company
	CANNERYCREATIVES	Haines Company
	ATSOURCE COMINC	Haines Company
1995	Abraham Steve Renet Financial Coastal Mortgage Services	Pacific Bell
1991	Woolery William R	Pacific Bell

416 31ST ST

<u>Year</u>	<u>Uses</u>	<u>Source</u>
2013	SOUTH OF FRANCE	Cole Information Services
	CANNERY PAINTS	Cole Information Services
2008	CANNERY PAINTS	Cole Information Services
	SOUTH OF FRANCE	Cole Information Services
2003	SOUTH OF FRANCE	Cole Information Services
	CANNERY PAINTS	Cole Information Services
2002	SOUTH OF FRANCE	Haines Company
	CANNERY PAINTS	Haines Company
1991	Brooks Katy	Pacific Bell
1975	Expressions gallry	Luskey Brothers & Co., Inc.
1966	Moyer Surf Boards	Pacific Telephone
1955	Thinline Mfg Co wire fabrctn	The Pacific Telephone and Telegraph Co.
1950	Kraemer & Co scales	The Pacific Telephone and Telegraph Co.

417 31ST ST

<u>Year</u>	<u>Uses</u>	<u>Source</u>
2013	CALIFORNIA HOMES MAGAZINE	Cole Information Services
	EL CAMINO ANTIQUES	Cole Information Services
	AEO CORP	Cole Information Services
	CASEY OCALLAGHAN GOLF COURSE DESIGN	Cole Information Services
2008	HAMPSHIRE GROUP LLC	Cole Information Services
	BEECH TREE LENDING	Cole Information Services
2003	EL CAMINO ANTIQUES	Cole Information Services
	CHRISTINE EISENBERG	Cole Information Services
2002	ART&ACCSSRY	Haines Company
	ELCAMINOAANTIQUES	Haines Company
	BROOKSAUCTION	Haines Company
	L EISENBERG C REP	Haines Company

<u>Year</u>	<u>Uses</u>	Source
1991	Country Elegance Antiques	Pacific Bell
1986	Marshall Antiques	Pacific Bell
	Lenores	Pacific Bell
	Cotner Antiques	Pacific Bell
1975	Mandigo Cecile A graphc arts	Luskey Brothers & Co., Inc.
	MacDonald Jas B	Luskey Brothers & Co., Inc.
	Lenores	Luskey Brothers & Co., Inc.
	ABODE	Luskey Brothers & Co., Inc.
1970	Tuttle L L	General Telephone Co., of California
	Cannery Gallery	General Telephone Co., of California
1966	Bull Chas H Mrs	Pacific Telephone
1955	Bull Chas H Mrs	The Pacific Telephone and Telegraph Co.
	Newport Laundryette	The Pacific Telephone and Telegraph Co.
1950	Laundryette	The Pacific Telephone and Telegraph Co.

418 31ST ST

<u>Year</u>	<u>Uses</u>	<u>Source</u>
2013	KELLY CONSTRUCTION	Cole Information Services
2002	JACKSON Roy	Haines Company
1991	Jackson David Antiques	Pacific Bell
1975	Clapsattles Country Cupboard	Luskey Brothers & Co., Inc.

419 31ST ST

<u>Year</u>	<u>Uses</u>	Source
2008	KAHLEE	Cole Information Services
2003	BRENDA ANTIN INTERIORS	Cole Information Services
	GALERIE B PETIT	Cole Information Services
	MARIE LITTLE INTERIOR DESIGN	Cole Information Services
	STUDIO LA RUE	Cole Information Services
	STUDIO LARUE ART STUDIO	Cole Information Services
	CASTROREALE PTRC STD LA RUE	Cole Information Services
2002	STUDIOLARUE	Haines Company
	PETITGALERIEBELLA	Haines Company
	FINAMORESnucnae	Haines Company
	PATRICIA	Haines Company
	CASTROREALE	Haines Company
	STUDIO	Haines Company
	STUDIOLA RUE JANET	Haines Company
	JACOBY STUDIO	Haines Company

<u>Year</u>	<u>Uses</u>	<u>Source</u>
2002	MARGIETALLEY STUDIOLA RUEART	Haines Company

420 31ST ST

420 3151 51			
<u>Year</u>	<u>Uses</u>	Source	
2013	HANNAH GORDON DESIGN	Cole Information Services	
	INCOME TAX MAN THE	Cole Information Services	
	PHOTOGRAPHY BY MAX	Cole Information Services	
	CARI BLAKE INTERIOR DESIGN	Cole Information Services	
2008	PARKVIEW TOWNHOMES HOA	Cole Information Services	
	NEWPORT SASH & DOOR	Cole Information Services	
	DESIGN CURVE INC	Cole Information Services	
	JLI	Cole Information Services	
	PHOTOGRAPHY BY MAX	Cole Information Services	
	COMPLEX BUS LITIGATION GROUP	Cole Information Services	
	LA CAZE JENNIFER	Cole Information Services	
2003	HANNAH GORDON DESIGN	Cole Information Services	
	INCOME TAX MAN	Cole Information Services	
	PHOTOGRAPHY BY MAX	Cole Information Services	
	DIMENSION THREE	Cole Information Services	
	KM MATOL BOTANICAL INTRNTNL	Cole Information Services	
	ILONKA DESIGN	Cole Information Services	
	COMPLEX BUSINESS LTGTN GROUP	Cole Information Services	
2002	COMPLEX BSNS	Haines Company	
	LITIGATN GRP PC	Haines Company	
1995	lionka Design	Pacific Bell	
	llona Of Hungary Crystal Court At South Coast Plaza COSTA MESA	Pacific Bell	
	Income Tax Man The	Pacific Bell	
	Ma Belle Provence	Pacific Bell	
	Photography Art	Pacific Bell	
	Photography By Max	Pacific Bell	
1991	Salvo Anthony Graphic Design	Pacific Bell	
	Salvo C	Pacific Bell	
	Photography @Artesia@	Pacific Bell	
	Coastlands Foundation Inc	Pacific Bell	
	Ilonka Design	Pacific Bell	
	Lido Computer Systems	Pacific Bell	
	Photography By Max	Pacific Bell	
	Regulatory & Clinical Development	Pacific Bell	

<u>Year</u>	<u>Uses</u>	Source
1991	Regulatory Consultants The	Pacific Bell
	Tax Man	Pacific Bell
	Tracy George E chpln USNR	Pacific Bell
	Walter Karen	Pacific Bell
1975	Top Shop	Luskey Brothers & Co., Inc.
	TOPA THRIFT AND LOAN ASSOCIATION	Luskey Brothers & Co., Inc.
	Village Antiques	Luskey Brothers & Co., Inc.
	Walleens Village Antiques	Luskey Brothers & Co., Inc.
1966	Innerspace Research	Pacific Telephone

421 31ST ST

<u>Year</u>	<u>Uses</u>	Source
2013	DEFINING ELEMENTS	Cole Information Services
2008	PATTERSON CONSTRUCTION INC	Cole Information Services
	BILL GRUNDY REALTORS	Cole Information Services
2003	GRUNDY BILL REALTOR	Cole Information Services
	LE CANARD INTERIORS & ANTIQUES	Cole Information Services
2002	GRUNDYBILL	Haines Company
	REALTOR LE CANARD	Haines Company
1995	LE CANARD INTERIORS & ANTIQUES	Pacific Bell
1991	Marxen Jan ASID	Pacific Bell
	LE CANARD INTERIORS & ANTIQUES	Pacific Bell
1986	Le Canard Interiors & Antiques	Pacific Bell
	Marxen Jan AS ID	Pacific Bell
	Shepardson Anthony	Pacific Bell
	Shepardson Helen Interior Design	Pacific Bell
1975	Thirty First Street	Luskey Brothers & Co., Inc.
1966	Carver Wm P	Pacific Telephone
1950	Vatland T I Capt r	The Pacific Telephone and Telegraph Co.
1946	Munson C Lloyd r	Southern California Telephone Co.

422 31ST ST

<u>Year</u>	<u>Uses</u>	<u>Source</u>
2003	MARY CONLIN CO	Cole Information Services
2002	CONLINMARYCOINC	Haines Company
	I BEYESGomm	Haines Company
1995	Beach Properties	Pacific Bell
1986	Palm & Psychic Reading	Pacific Bell

n Co.

423 31ST ST

<u>Year</u>	<u>Uses</u>	Source
2008	BRASELLE DESIGN CO	Cole Information Services
	DOBBIE DESIGN GROUP	Cole Information Services
2003	BRASELLE DESIGN CO	Cole Information Services
	DOBBIE DESIGN GROUP	Cole Information Services
2002	BRASELLE DESIGN CO	Haines Company
1995	Dobbie Schley & Associates	Pacific Bell
	Schley Kevin A archt	Pacific Bell
1991	BRASELLE DESIGN COMPANY intr desgnr	Pacific Bell
1986	Dobbie Steven L & Company	Pacific Bell
1975	LAURIE INSPIRATIONS IN GOLD	Luskey Brothers & Co., Inc.
	Lillians Antiques	Luskey Brothers & Co., Inc.
	Serge Patrick	Luskey Brothers & Co., Inc.
	Michells Custom Shirts	Luskey Brothers & Co., Inc.
1970	Russell Fred Co	General Telephone Co., of California
	Rivera Josephbne	General Telephone Co., of California
1966	FACTORY ELECTRONICS	Pacific Telephone
	Rivera Josephine	Pacific Telephone
	Seachrest E L Mrs	Pacific Telephone
1955	Acme TV & Radio Repair	The Pacific Telephone and Telegraph Co.

424 31ST ST

<u>Year</u>	<u>Uses</u>	Source
2003	STACEYS SALON STUDIO	Cole Information Services
	ATTITUDES BY AMY	Cole Information Services
	SUMMERS DREAM	Cole Information Services
	SUMMERS DREAM HAIR SALON	Cole Information Services
2002	SALON	Haines Company
	SUMMERS DREAM HAIR	Haines Company
	ATTITUDES BY AMY	Haines Company
1995	Robin Summers Salon	Pacific Bell
	Elegant Hands By Lori	Pacific Bell

<u>Year</u>	<u>Uses</u>	Source
1975	Strawberry Fields gift shop	Luskey Brothers & Co., Inc.
1955	Briggs S E electrcl contr	The Pacific Telephone and Telegraph Co.
1950	Briggs S E electrcl contr	The Pacific Telephone and Telegraph Co.

425 31ST ST

<u>Year</u>	<u>Uses</u>	Source
2013	HILTON BUILDERS	Cole Information Services
2008	H CONSTRUCTION INC	Cole Information Services
2002	HILTON BUILDERS	Haines Company
	HILTON Danny	Haines Company
1995	Hilton Dan C	Pacific Bell
1991	Antique Tiffany House Of Newport Beach	Pacific Bell
	Hilton Dan C	Pacific Bell
	Hilton Dan C & Patricia	Pacific Bell
	Hilton Lupe	Pacific Bell
	Tiffany House Antiques Of Newport Beach	Pacific Bell
	Antique Tiffany House Of Newport Beach	Pacific Bell
1986	Antique Tiffany House Of Newport Beach	Pacific Bell
1975	Hilton Lupe	Luskey Brothers & Co., Inc.
1970	Hilton Lupe	General Telephone Co., of California
1966	Hilton Lupe	Pacific Telephone

426 31ST ST

<u>Year</u>	<u>Uses</u>	Source
2013	CROUL PUBLICATIONS	Cole Information Services
2002	WILLIAMSONMary	Haines Company
1991	From Santa Ana Telephones Call	Pacific Bell
	From Capustrans Valley Telephones Call	Pacific Bell
	Leasing Service Corporation	Pacific Bell
1975	Williamson Jack motn pictr prodctn	Luskey Brothers & Co., Inc.
1970	Williamson Jack motn pictr prodctn	General Telephone Co., of California
1966	Johoy Inc	Pacific Telephone
	Haughey Johoy Inc	Pacific Telephone
1955	Marquis Tool Co	The Pacific Telephone and Telegraph Co.

427 31ST ST

<u>Year</u>	<u>Uses</u>	<u>Source</u>
2013	VILLA RENTALS INC	Cole Information Services
2008	VILLA RENTALS INC	Cole Information Services

<u>Source</u>
Cole Information Services
Haines Company
Haines Company
Pacific Bell
Pacific Bell
Pacific Bell
Pacific Bell
The Pacific Telephone and Telegraph Co.

428 31ST ST

<u>Year</u>	<u>Uses</u>	<u>Source</u>
2002	DIXONThomas	Haines Company
1991	Lawrence Ross Salon	Pacific Bell

430 31ST ST

<u>Year</u>	<u>Uses</u>	Source
2013	ARDENIA CAPANNELLI	Cole Information Services
2008	ARDENIA CAPANNELLI ART RESTORATION	Cole Information Services
2003	ARDENIA CAPANNELLI ART RSTRTN	Cole Information Services
2002	r ARDENIACAPANNELLI	Haines Company
	ARTRSTRTN	Haines Company
	QUINNOHenry	Haines Company
1995	Gibeaut Randy & Candy	Pacific Bell
	Gbeaut Randy Hatty	Pacific Bell
1991	Quinn Cameron J atty	Pacific Bell
1975	LIDO ELECTRIC CO	Luskey Brothers & Co., Inc.
	Bryant Tommy	Luskey Brothers & Co., Inc.
1970	LIDO ELECTRIC CO	General Telephone Co., of California
1966	LIDO ELECTRIC CO	Pacific Telephone
1955	Lacy Hal & Associate drftsmen	The Pacific Telephone and Telegraph Co.
	HARBOR CEMENT WORKS	The Pacific Telephone and Telegraph Co.
	BUTLER PAUL T Harbor Cement Works	The Pacific Telephone and Telegraph Co.

431 31ST ST

<u>Year</u>	<u>Uses</u>	Source
2002	NEWCOMBJohn	Haines Company
1991	Stansbury Tom Antiques	Pacific Bell
1975	Scarborough Fair	Luskey Brothers & Co., Inc.

433 31ST ST

<u>Year</u>	<u>Uses</u>	Source
2002	XXXX	Haines Company
1975	Coriander gift shop	Luskey Brothers & Co., Inc.

439 31ST ST

<u>Year</u>	<u>Uses</u>	<u>Source</u>
2002	NOBILIANTIOUES	Haines Company
1995	La Vie En Rose	Pacific Bell
1991	Stansburys Dorothy Antiques	Pacific Bell
1975	Store Room The antiqs & decrtng	Luskey Brothers & Co., Inc.

500 31ST ST

<u>Year</u>	<u>Uses</u>	<u>Source</u>
2002	STURGIS William	Haines Company
1970	Benbow Hazel	General Telephone Co., of California
1955	Saunders Eugene O paintng contr	The Pacific Telephone and Telegraph Co.

501 31ST ST

<u>Year</u>	<u>Uses</u>	<u>Source</u>
2013	VILLA PILATES & YOGA	Cole Information Services
2008	SAND MOUNTAIN INC	Cole Information Services
	TIMREE INC	Cole Information Services
2003	31ST STREET CLOTHING CO	Cole Information Services
	PARHELION	Cole Information Services
	BENECKE JOHN W INTRR DSGN ASID	Cole Information Services
2002	CLOTHING CO	Haines Company
	VES VIRGINIA	Haines Company
	GILBERT Manlynn B	Haines Company
1995	Brooke interiors	Pacific Bell
1991	Gilbert Marilynn B	Pacific Bell
1986	Crew West Marine Electronics	Pacific Bell
	Ice Cream Industries Inc	Pacific Bell
1975	Sham Zachary James archt	Luskey Brothers & Co., Inc.
	Hilary Imes & Associates	Luskey Brothers & Co., Inc.
	Imes Hilary & Associates	Luskey Brothers & Co., Inc.
	Kent Richard A archt	Luskey Brothers & Co., Inc.
	Sham & Kent archts	Luskey Brothers & Co., Inc.
1970	Dowry Chest The antiqs	General Telephone Co., of California
1955	Johnston Glenn E	The Pacific Telephone and Telegraph Co.

<u>Year</u> <u>Uses</u> <u>Source</u>	
1950 Johnston Glenn E r The Pacif	ic Telephone and Telegraph Co.
1946 Johnston Glenn E r Southern	California Telephone Co.

502 31ST ST

<u>Year</u>	<u>Uses</u>	<u>Source</u>
2002	IWESTREMJohn	Haines Company
1991	Thompson Steve &Lot @Westminster@	Pacific Bell
	Thompson Steve	Pacific Bell
1975	Sutton Paul	Luskey Brothers & Co., Inc.
	Murphy Jas Patrick	Luskey Brothers & Co., Inc.
1970	Jones Franklin H	General Telephone Co., of California
1955	Jelensky Robt F Mrs	The Pacific Telephone and Telegraph Co.

503 31ST ST

<u>Year</u>	<u>Uses</u>	Source
2013	HP ORTHOMERICA	Cole Information Services
2008	LAVIE ENROSE WAREHOUSE	Cole Information Services
2002	XXXX	Haines Company
1991	Manuck Rich	Pacific Bell
	Buchanan Architects & Associates	Pacific Bell
	Core Indscpe archt	Pacific Bell
	La Roche Denis archt	Pacific Bell
1955	Pacific Provision Co	The Pacific Telephone and Telegraph Co.
1950	Pacific Provision Co	The Pacific Telephone and Telegraph Co.
1946	Lindsay Ralph B r	Southern California Telephone Co.

504 31ST ST

<u>Year</u>	<u>Uses</u>	<u>Source</u>
1986	S UBMARIN E E N GIN E E RIN G AS S OC	Pacific Bell

505 31ST ST

<u>Year</u>	<u>Uses</u>	Source
2008	ORTHOMERICA PRODUCTS INC	Cole Information Services
2003	ORTHOMERICA PRODUCTS INC	Cole Information Services
2002	XXXX	Haines Company
1975	FARYMANN MARINE ENGINE DISTRIBUTOR Smith Charles E Co Inc engns	Luskey Brothers & Co., Inc.
	PERKINS MARINE ENGINE DISTRIBUTOR Smith Charles E Co Inc engns	Luskey Brothers & Co., Inc.

<u>Year</u>	<u>Uses</u>	Source
1975	SMITH CHARLES E CO INC engns	Luskey Brothers & Co., Inc.
1970	Gray Marine Motors	General Telephone Co., of California
	PERKINS MARINE DISTRIBUTOR Smith Charies E Co engns	General Telephone Co., of California
	SMITH CHARLES E CO engns	General Telephone Co., of California
	GRAY MARINE MOTOR CO DIMI	General Telephone Co., of California
1966	SMITH CHARLES E engns	Pacific Telephone
	PERKINS MARINE DISTR Smith Charles E engns	Pacific Telephone
	Gray Marine Motors	Pacific Telephone
	GRAY MARINE MOTOR CO DISTR	Pacific Telephone

506 31ST ST

<u>Year</u>	<u>Uses</u>	Source
2013	ALTA COFFEE CO	Cole Information Services
2008	ALTA COFFEE & ROASTING CO	Cole Information Services
2003	ALTA COFFEE CO	Cole Information Services
2002	LEWIS Stephen	Haines Company
	COFFEE&ROASTNG FLETCHERMalihew J	Haines Company
1995	Wilson Anthony	Pacific Bell
	Wilson Anthony	Pacific Bell
1975	Sealts Herbert S	Luskey Brothers & Co., Inc.
	AMERICAN WATER PRODUCTS	Luskey Brothers & Co., Inc.
1970	Newport Beach	General Telephone Co., of California
	SOFTENERS	General Telephone Co., of California
1966	Sealts Herbert S	Pacific Telephone
1955	Dorris Robt furn refinshng	The Pacific Telephone and Telegraph Co.

508 31ST ST

<u>Year</u>	<u>Uses</u>	<u>Source</u>
2002	FLUTER Russell	Haines Company
1991	Reday M	Pacific Bell
	Redburn BL	Pacific Bell
	Redco Transport	Pacific Bell
1975	Western Water & Appliance Co	Luskey Brothers & Co., Inc.
1966	Johnson Constance	Pacific Telephone
1955	Christopher Richard T	The Pacific Telephone and Telegraph Co.
1946	Williams C A r	Southern California Telephone Co.

509 31ST ST

<u>Year</u>	<u>Uses</u>	<u>Source</u>
2013	THE VELVET HANGER TAILORING SHOP	Cole Information Services
	SHAMPOO SALON	Cole Information Services
2008	VICTORIA NICHOLS MA	Cole Information Services
	DYNAMIC RE INVESTMENTS	Cole Information Services
	SHAMPOO SALON	Cole Information Services
	BALANCE IN FORM	Cole Information Services
2003	LIVING CREATIONS	Cole Information Services
2002	LIVING CREATIONS	Haines Company
1995	Imagine That	Pacific Bell
	Living Creations	Pacific Bell
1991	Newport Systems	Pacific Bell
	Trollen&Associates	Pacific Bell
	Yachts Of Class intr desgn	Pacific Bell
	W R C Associates Landscape Architecture	Pacific Bell
	Trollinger Chas	Pacific Bell
1986	Earthguide Co Ltd	Pacific Bell
1970	Dietz Louis	General Telephone Co., of California
1946	Owen Florence S rl est	Southern California Telephone Co.

510 31ST ST

<u>Year</u>	<u>Uses</u>	<u>Source</u>
2013	ASO CAL SWEEPING	Cole Information Services
	COAST LINE GRANITE DESIGN	Cole Information Services
	THE ORAL CANCER FOUNDATION	Cole Information Services
2008	LA TERRE LLC	Cole Information Services
	PRIVATE GARDEN LLC THE	Cole Information Services
	TOM GROGG ARTISTS & DESIGNERS	Cole Information Services
2003	TRITON MARKET CO	Cole Information Services
	INTERPORT LTD	Cole Information Services
	KURZE THEODORE MD	Cole Information Services
	SO CAL SWEEPING	Cole Information Services
	ROY P JACKSON	Cole Information Services
	JARDINIER ALTERNATIVE IRGTN	Cole Information Services
	NEWPORT SASH & DOOR	Cole Information Services
2002	SASH&DOOR	Haines Company
	NEWPORT	Haines Company

<u>Year</u>	<u>Uses</u>	Source
2002	SYSTEMS INC KURZETHEODOREMD	Haines Company
	JARDINIER PLANTER	Haines Company
	JACKSON Roy P	Haines Company
	INTERPORTLIMITED	Haines Company
	GROGGTOM ARTISTS	Haines Company
	EDWARD JONES	Haines Company
	ALLEN LANCE	Haines Company
1995	Jackson R Peter Jr	Pacific Bell
	Jackson Roy P	Pacific Bell
1991	Phoenix Expeditions	Pacific Bell
	Phoenix Fiber Classic Diet Cookies	Pacific Bell
	Phoenix Field Engrneernng	Pacific Bell
	Falmouth Yachts Inc	Pacific Bell
	Jackson R Peter Jr	Pacific Bell
	Jackson Roy P	Pacific Bell
	Tastevminc	Pacific Bell
	Toblas & Miner Construction	Pacific Bell
	Newport Sash & Door	Pacific Bell
1975	All American Publication Inc	Luskey Brothers & Co., Inc.
	Calif Automotive Research	Luskey Brothers & Co., Inc.
	NORMANDY METAL REFINISHERS	Luskey Brothers & Co., Inc.
	OCee Ritch Production	Luskey Brothers & Co., Inc.
	Sarkisian Scott	Luskey Brothers & Co., Inc.
1970	Festive Creations by Taylor	General Telephone Co., of California
1966	Hill Cunningham Automatic Pilot Co	Pacific Telephone
	Road Test Publications	Pacific Telephone
	Yamaha World	Pacific Telephone
1955	Terry Sales Co magnets	The Pacific Telephone and Telegraph Co.

511 31ST ST

<u>Year</u>	<u>Uses</u>	<u>Source</u>
2002	XXXX	Haines Company
1970	ARCHER PLUMBING & MECHANICAL CONTRACTORS	General Telephone Co., of California
1955	Ace Plumbing	The Pacific Telephone and Telegraph Co.
1950	Ace Plumbng	The Pacific Telephone and Telegraph Co.

512 31ST ST

<u>Year</u>	<u>Uses</u>	<u>Source</u>
1991	Silas Dean Ltd	Pacific Bell
1986	Perfect Detail	Pacific Bell
1975	SUBRIAR R L DR DC	Luskey Brothers & Co., Inc.
	Miller Plazi Submarine Engineering Associates	Luskey Brothers & Co., Inc.
	SUBMARINE ENGINEERING ASSOCIATES	Luskey Brothers & Co., Inc.
	Miller Lorenzo C Submarine Engineering Associates	Luskey Brothers & Co., Inc.
1966	SERVISOFT OF ORANGE COAST watr sftnrs Newport Beach	Pacific Telephone
1955	SERVISOFT OF ORANGE COAST watr sftnrs Newport Beach	The Pacific Telephone and Telegraph Co.

31ST ST NEWPORT BEACH

425 31ST ST NEWPORT BEACH

<u>Year</u>	<u>Uses</u>	Source
1975	Tiffany House Antiques Of @Newport Beach@	Luskey Brothers & Co., Inc.

<u>31UT</u>

410 31UT

<u>Year</u>	<u>Uses</u>	<u>Source</u>
1991	EITS Video	Pacific Bell

32 DANZIG B

312 32 DANZIG B

<u>Year</u>	<u>Uses</u>	Source
1970	Wright Marshall	General Telephone Co., of California

<u>32ND</u>

301 32ND

<u>Year</u>	<u>Uses</u>	<u>Source</u>
1995	Holley Steve	Pacific Bell
1980	Burrows Rex	Pacific Telephone
	Dunmire La	Pacific Telephone
	Dunmire Lew s @Newport Beach@	Pacific Telephone

303 32ND

Ye	<u>ar</u>	<u>Uses</u>	<u>Source</u>
199	91	Benlamin Andrew & Linda	Pacific Bell
198	86	Johnston Doug	Pacific Bell
198	80	Lopez Grant	Pacific Telephone
		Hamilton L	Pacific Telephone

305 32ND

<u>Year</u>	<u>Uses</u>	Source
1995	Kenny David	Pacific Bell
	Peck Douglas	Pacific Bell
1991	Davidson Bill	Pacific Bell
1980	Woods Chris	Pacific Telephone

307 32ND

<u>Year</u>	<u>Uses</u>	<u>Source</u>
1995	Pttroff Edw J	Pacific Bell
	Pitton Jas A	Pacific Bell
1980	Pittroff Edw J	Pacific Telephone

309 32ND

<u>Year</u>	<u>Uses</u>	<u>Source</u>
1980	Rullo M	Pacific Telephone
	Crompton S I	Pacific Telephone
	Crompton Milt	Pacific Telephone

311 32ND

<u>Year</u>	<u>Uses</u>	<u>Source</u>
1995	Gronowski Chris	Pacific Bell
1980	Zuber Rosemary	Pacific Telephone

411 32ND

<u>Year</u>	<u>Uses</u>	<u>Source</u>
1991	Horst Architectural Design	Pacific Bell

414 32ND

<u>Year</u>	<u>Uses</u>	<u>Source</u>
1995	Newport Beach Alano Club	Pacific Bell
1986	Newport Club	Pacific Bell
1980	Newport Club	Pacific Telephone
	Alano Club Of Newport Beach	Pacific Telephone

416 32ND

<u>Year</u>	<u>Uses</u>	<u>Source</u>
1991	Computer Cove By The C	Pacific Bell

424 32ND

<u>Year</u>	<u>Uses</u>	<u>Source</u>
1980	r Losada Automotive auto cinic	Pacific Telephone

428 32ND

<u>Year</u>	<u>Uses</u>	<u>Source</u>
1995	TInas Tailoring	Pacific Bell
	BALBOA NEWPORT REALTY	Pacific Bell
1991	Balboa Newport Realty	Pacific Bell
1986	Georges Tailoring	Pacific Bell
	BALBOAN E W PORT RE ALTY	Pacific Bell
1980	BALBOA N E W PORT RE ALTY	Pacific Telephone

430 32ND

<u>Year</u>	<u>Uses</u>	<u>Source</u>
1995	Sassoon Salon	Pacific Bell
1991	Employment Services	Pacific Bell

432 32ND

<u>Year</u>	<u>Uses</u>	<u>Source</u>
1995	Chucks Barber Shop	Pacific Bell

434 32ND

<u>Year</u>	<u>Uses</u>	<u>Source</u>
1980	Helenas Interiors i BOil Magnoia @Fountain Valley@	Pacific Telephone
	Helen Lucilles Antiques	Pacific Telephone

436 32ND

<u>Year</u>	<u>Uses</u>	<u>Source</u>
1995	Japan Shiatsu Center	Pacific Bell

475 32ND

<u>Year</u>	<u>Uses</u>	<u>Source</u>
1980	Fire Paramedic&Emergency Calls Only	Pacific Telephone
	Fire Alarms Only	Pacific Telephone
	Fire Prevention	Pacific Telephone
	Business Calls	Pacific Telephone

Source

<u> year</u>	<u>Uses</u>	Source
1980	Newport Beach	Pacific Telephone
	FIRE DE PARTME N T	Pacific Telephone

Business Calls Only Pacific Telephone

503 32ND

YearUsesSource1995Lou Metzger PhotographyPacific BellJolliffe & AssociatesPacific Bell

505 32ND <u>Year</u>

<u>Uses</u>

1980 r Thrift Shop Assistance League Of Pacific Telephone Newport Beach

Thrift Shop Pacific Telephone
Assistance League Of Orange Pacific Telephone
Social Services Ofc Pacific Telephone
Dental Center Pacific Telephone

32ND NB

424 32ND NB

YearUsesSource1970Losada Automotive auto c!nicGeneral Telephone Co., of California

425 32ND NB

YearUsesSource1970Newport Beach City of Look Under
Newport Harbor or Corona Del Mar
CHAMBER OF COMMERCEGeneral Telephone Co., of CaliforniaCIVIL DEFENSE INFORMATIONGeneral Telephone Co., of California

430 32ND NB

<u>Year</u> <u>Uses</u> Source 1970 Hurwitz Robt R Hurwitz Hurwitz & Remer General Telephone Co., of California General Telephone Co., of California Mac Donald James B Hurwitz Hurwitz & Remer attys General Telephone Co., of California Remer Franklin I Hurwitz Hurwitz & Nemer General Telephone Co., of California American Registry The emplymnt matchng General Telephone Co., of California **FAME Franchise Analysts & Marketing** Engineers

<u>Year</u> <u>Uses</u> Source

1970 Hurwitz Max Hurwitz Hurwitz & Remer

attys

Hurwitz Robert R Calif State of Inheritance

Tax Apprsr

General Telephone Co., of California

General Telephone Co., of California

32ND NB 67

305 32ND NB 67

<u>Year</u> **Source** <u>Uses</u>

General Telephone Co., of California 1970 Nooney Lura

32ND NB 675

503 32ND NB 675

Year <u>Uses</u> **Source**

1970 Nash Fred Company Design &

Construction Consultants

General Telephone Co., of California Accu Comp Division of Nascompco Ltd

32ND NB 6751122

430 32ND NB 6751122

<u>Year</u> <u>Uses</u> Source

1970 Foundation for Advanced Computer

Technology

General Telephone Co., of California

General Telephone Co., of California

32ND NEWPORT BEACH

475 32ND NEWPORT BEACH

<u>Year</u> Source <u>Uses</u>

1975 Luskey Brothers & Co., Inc. For Fire & Rescue @Newport Beach@

505 32ND NEWPORT BEACH

Year <u>Uses</u> Source

1975 Luskey Brothers & Co., Inc. Thrift Shop Assistance League Of

@Newport Beach@

32ND NPT BEACH

475 32ND NPT BEACH

<u>Year</u> <u>Uses</u> Source

1966 Pacific Telephone Fire Alarms Only La Habra Business calls

To Report Fires Only Newport Beach

Page 29 3742509-6

32ND ST

271 32ND ST

<u>Year</u>	<u>Uses</u>	<u>Source</u>
2002	XXXX	Haines Company

300 32ND ST

<u>Year</u>	<u>Uses</u>	<u>Source</u>
1970	Olson Marion Miss	General Telephone Co., of California
1966	Olson Marion Miss	Pacific Telephone
1955	Voyles David E	The Pacific Telephone and Telegraph Co.

301 32ND ST

<u>Year</u>	<u>Uses</u>	<u>Source</u>
2002	SKYTTE Chrislan	Haines Company
	MORALES David R	Haines Company
1966	Hamilton Wm G	Pacific Telephone

302 32ND ST

<u>Year</u>	<u>Uses</u>	<u>Source</u>
1970	Adams Lonnie L	General Telephone Co., of California
1966	Torrens Jimmy	Pacific Telephone
1955	Penewell Edw F	The Pacific Telephone and Telegraph Co.

303 32ND ST

<u>Year</u>	<u>Uses</u>	Source
2002	BRENNAN Roland	Haines Company
	FELO Anthony	Haines Company
	MENDONCAAaron A	Haines Company
1986	Davis Reece	Pacific Bell
1975	Halaszyn Jas Michael	Luskey Brothers & Co., Inc.
	Waite Robt	Luskey Brothers & Co., Inc.
1955	Ellis Lyle E	The Pacific Telephone and Telegraph Co.
1946	Souder Everett M r	Southern California Telephone Co.

304 32ND ST

<u>Year</u>	<u>Uses</u>	<u>Source</u>
2002	XXXX	Haines Company
1970	Duursma Wm S	General Telephone Co., of California
	Griset Jas R	General Telephone Co., of California
	Nilsson Wendy J	General Telephone Co., of California

<u>Year</u>	<u>Uses</u>	<u>Source</u>
1966	Gnash S J	Pacific Telephone
	Grayson Chas A	Pacific Telephone

305 32ND ST

<u>Year</u>	<u>Uses</u>	<u>Source</u>
2002	DAVIDSONBIII	Haines Company
	PECK Douglas	Haines Company
	TRAPP Daniel	Haines Company
1991	Peck Douglas	Pacific Bell
	Kenny David	Pacific Bell
1975	Chihak C	Luskey Brothers & Co., Inc.
1970	Cravens Michael W	General Telephone Co., of California
1966	Nooney Bill	Pacific Telephone
	BILLS WINDOW & HOUSE CLEANERS	Pacific Telephone
1950	Claborn K E r	The Pacific Telephone and Telegraph Co.

306 32ND ST

<u>Year</u>	<u>Uses</u>	<u>Source</u>
2002	XXXX	Haines Company
1970	Wylersnki Richard P	General Telephone Co., of California
	Bahai Center	General Telephone Co., of California
1966	Burgess Diane	Pacific Telephone
	Cobb Lorna	Pacific Telephone
	Nielsen Helen Beth	Pacific Telephone

307 32ND ST

<u>Year</u>	<u>Uses</u>	<u>Source</u>
2002	PITTROFFEdward J	Haines Company
1991	Pittroff Edw J	Pacific Bell
1986	Pittroff Edw J	Pacific Bell
1970	Knox Leslie	General Telephone Co., of California
	Wright Tom	General Telephone Co., of California
1955	Osborn Lowell H	The Pacific Telephone and Telegraph Co.
1950	Fluch Jas H r	The Pacific Telephone and Telegraph Co.

308 32ND ST

<u>Year</u>	<u>Uses</u>	<u>Source</u>
2002	XXXX	Haines Company
1970	Abdulrub Ahmed Y	General Telephone Co., of California
	Yafai All Abdurrab	General Telephone Co., of California

<u>Year</u>	<u>Uses</u>	Source
1970	Yasai Abdulla	General Telephone Co., of California
	Yasal Mohamed A	General Telephone Co., of California
1950	Kiddie Melvin L r	The Pacific Telephone and Telegraph Co.
	-	

309 32ND ST

<u>Year</u>	<u>Uses</u>	<u>Source</u>
2002	ALLANACHAnn 949 N	Haines Company
	FLOWERJames	Haines Company
	ALLANACHJack	Haines Company
	ALLANACHJake	Haines Company
1986	Songster R R	Pacific Bell
1975	Larkin C D	Luskey Brothers & Co., Inc.
1955	Shafer Jas L	The Pacific Telephone and Telegraph Co.
1950	Shafer Jas L r	The Pacific Telephone and Telegraph Co.

310 32ND ST

<u>Year</u>	<u>Uses</u>	<u>Source</u>
1970	Higgins David A	General Telephone Co., of California
1966	Mc Daniel Ronald J	Pacific Telephone

311 32ND ST

<u>Year</u>	<u>Uses</u>	<u>Source</u>
2002	FILER Willam	Haines Company
1975	Friend Jim	Luskey Brothers & Co., Inc.
1970	Taylor M	General Telephone Co., of California

312 32ND ST

<u> Year</u>	<u>Uses</u>	Source
1966	Sheridan Katharine	Pacific Telephone

313 32ND ST

<u>Year</u>	<u>Uses</u>	<u>Source</u>
2002	SMITH Greg	Haines Company
1955	Brown Ruth M	The Pacific Telephone and Telegraph Co.
	Golden Cav	The Pacific Telephone and Telegraph Co.

314 32ND ST

<u>Year</u>	<u>Uses</u>	<u>Source</u>
1966	Richards Don T	Pacific Telephone

315 32ND ST

<u>Year</u>	<u>Uses</u>	<u>Source</u>
2002	HATFIELDMark	Haines Company
	TROMMALDJohn	Haines Company
1986	Karoub Mark	Pacific Bell
1975	Neil Agnes	Luskey Brothers & Co., Inc.
1966	Harrold Opal Ruth	Pacific Telephone
1955	Bruce Frances Mrs	The Pacific Telephone and Telegraph Co.
	Herbst Harry Mrs	The Pacific Telephone and Telegraph Co.

318 32ND ST

<u>Year</u>	<u>Uses</u>	<u>Source</u>
1966	Matson Geo	Pacific Telephone
	Tacquard Tim	Pacific Telephone

322 32ND ST

<u>Year</u>	<u>Uses</u>	Source
1966	Traves Cal	Pacific Telephone
1955	Cassi Robt G	The Pacific Telephone and Telegraph Co.

326 32ND ST

<u>Year</u>	<u>Uses</u>	Source
2002	XXXX	Haines Company
1970	Glenn Kay	General Telephone Co., of California
1966	Glenn Kay	Pacific Telephone
1955	Kristiansen Jens	The Pacific Telephone and Telegraph Co.

404 32ND ST

<u>Year</u>	<u>Uses</u>	<u>Source</u>
2003	DANA MATHIEU ANTIQUES	Cole Information Services

406 32ND ST

<u>Year</u>	<u>Uses</u>	Source
2013	SABATINOS SAUSAGE & PIZZA CO	Cole Information Services
2008	MELIA	Cole Information Services
2003	NEWPORT ESCAPE REALTY	Cole Information Services

408 32ND ST

<u>Year</u>	<u>Uses</u>	<u>Source</u>
2013	BASIN STREET HAIR	Cole Information Services
2008	BASIN STREET HAIR	Cole Information Services

<u>Year</u>	<u>Uses</u>	<u>Source</u>
2008	HOME IMPROVEMENT SPECIALISTS	Cole Information Services
	PATRICIA & CO	Cole Information Services
2003	ZOE ANASTACIA SALON	Cole Information Services

410 32ND ST

<u>Year</u>	<u>Uses</u>	<u>Source</u>
2013	DESIGN ASYLUM	Cole Information Services
	NEWPORT ESCAPE REALTY	Cole Information Services
	ELEGANT NAILS BOUTIQUE	Cole Information Services
	ROD A JEHEBER	Cole Information Services
2008	OLD NEWPORT CAPITAL INC	Cole Information Services
	NEWPORT ESCAPE REALTY	Cole Information Services
	DESIGN ASYLUM	Cole Information Services
	ELEGANT NAILS BOUTIQUE	Cole Information Services
	JEHEBER R A DRAFTING & DESIGN CONSUL	Cole Information Services
	NEVER ENOUGH	Cole Information Services
	NEVER ENOUGH BOUTIQUE	Cole Information Services
	DARREN DREILING PHOTOGRAPHY	Cole Information Services
2003	BULLET TRAIN TO VEGAS	Cole Information Services
	DESIGN ASYLUM	Cole Information Services
	RA JEHEBER DRAFTNG D CO	Cole Information Services
	STEPHANIE CHAVEZ INTR DESIGN	Cole Information Services
	ELEGANT NAILS BOUTIQUE	Cole Information Services

414 32ND ST

<u>Year</u>	<u>Uses</u>	Source
2013	NEWPORT BEACH ALANO CLUB	Cole Information Services
2008	NEWPORT BEACH ALANO CLUB	Cole Information Services
2003	NEWPORT BEACH ALANO CLUB	Cole Information Services
2002	NEWPORT BEACH	Haines Company
	ALANOCLUB	Haines Company
1991	Alano Club Of Newport Beach	Pacific Bell
	Newport Club	Pacific Bell
1986	Alano Club Of Newport Beech	Pacific Bell
1975	Huntington Engineering Corp	Luskey Brothers & Co., Inc.
1966	FORSHAY JIM bl bnds	Pacific Telephone
	Sturges Max A atty	Pacific Telephone
1955	Chittenden R F MD	The Pacific Telephone and Telegraph Co.

<u>Year</u>	<u>Uses</u>	<u>Source</u>
1955	Kephart Dean A genl contr	The Pacific Telephone and Telegraph Co.
	Schwamb Robt A atty	The Pacific Telephone and Telegraph Co.
	Sturges M A atty	The Pacific Telephone and Telegraph Co.

416 32ND ST

<u>Year</u>	<u>Uses</u>	<u>Source</u>
1991	Caraway Lorne	Pacific Bell
1975	Munce Leesola	Luskey Brothers & Co., Inc.
1970	Munce Robt III	General Telephone Co., of California
1966	Scobey Marian	Pacific Telephone
	Munce Lee	Pacific Telephone
1955	Holfus Patsy A	The Pacific Telephone and Telegraph Co.
	Paden Edith L	The Pacific Telephone and Telegraph Co.
	Smith Joan D	The Pacific Telephone and Telegraph Co.
1950	Boes W P r	The Pacific Telephone and Telegraph Co.
1946	Mc Donald Lloyd L Lt r	Southern California Telephone Co.

424 32ND ST

<u>Year</u>	<u>Uses</u>	<u>Source</u>
2013	CARE WEST INSURANCE	Cole Information Services
2008	COUNTRYWIDE HOME LOANS	Cole Information Services
	GARY L JARVIS INSURANCE AGENCY	Cole Information Services
1975	Losada Automotive auto clnic	Luskey Brothers & Co., Inc.
1966	Orr V Serv garage	Pacific Telephone
1955	Orr V Serv	The Pacific Telephone and Telegraph Co.

425 32ND ST

<u>Year</u>	<u>Uses</u>	Source
2002	XXXX	Haines Company
1970	Newport Beach City of Look Under Newport Harbor or Corona Del Mar CHAMBER OF COMMERCE	General Telephone Co., of California
	POLICE DEPT	General Telephone Co., of California
	Newport Beach	General Telephone Co., of California
	POLICE DEPARTMENTS For Depts Not Listed Below Emergency Calls See Inside Front Cover or Page 1 A Business Calls See Name of City	General Telephone Co., of California
1966	Newport Beach	Pacific Telephone
	Police Depts Anaheim	Pacific Telephone
	POLICE DEPT	Pacific Telephone

<u>Year</u>	<u>Uses</u>	<u>Source</u>
1966	Newport Beach City of CITY HALL	Pacific Telephone
1955	Police Dept	The Pacific Telephone and Telegraph Co.
	Newport Beach	The Pacific Telephone and Telegraph Co.
1950	Police Dept	The Pacific Telephone and Telegraph Co.
	Newport Beach	The Pacific Telephone and Telegraph Co.

427 32ND ST

<u>Year</u>	<u>Uses</u>	<u>Source</u>
1991	PULMONARY SPECIALISTS	Pacific Bell
	Pulmonary Health Services P O Box	Pacific Bell

428 32ND ST

<u>Year</u>	<u>Uses</u>	Source
2003	TINAS TAILORING	Cole Information Services
2002	XXXX	Haines Company
1991	Tinas Tailoring	Pacific Bell
1975	STAINED GLASS WORKS	Luskey Brothers & Co., Inc.
1970	Coryer Jas A	General Telephone Co., of California
	Gorys Corner	General Telephone Co., of California
1966	Mullan Jack rl est	Pacific Telephone
	MULLAN REAL ESTATE	Pacific Telephone
	Mullen Jack rl est See Mullan Jack rl est	Pacific Telephone
1955	Main Ofc	The Pacific Telephone and Telegraph Co.
1950	Newport Beach	The Pacific Telephone and Telegraph Co.

430 32ND ST

<u>Year</u>	<u>Uses</u>	Source
2013	NATIONAL TAX SERVICE	Cole Information Services
	SUMMIT LAND PARTNERS LLC	Cole Information Services
	STACK JOSEPH R CPA	Cole Information Services
	SHANAHAN JOSEPH R	Cole Information Services
2008	HAIR HUNTER SALON	Cole Information Services
	ONTARIO WEST HAVEN ASSOCIATES LLC	Cole Information Services
	SASSOON SALON	Cole Information Services
	JOSEPH R STACK ACCOUNTANCY CORP	Cole Information Services
	ARMADA CAPITAL FUND II LLC	Cole Information Services
2003	HAIR HUNTER SALON	Cole Information Services
	FULLER & ASSOCS	Cole Information Services

<u>Year</u>	<u>Uses</u>	Source
2003	WMC DEVELOPMENT LLC	Cole Information Services
	SASSOON SALON	Cole Information Services
	LOUD ENERGY CO	Cole Information Services
1991	Hilliard Wise & Brown	Pacific Bell
	Redlands Home Systems Inc	Pacific Bell
1975	Soroky William A Hurwitz Hurwitz & Remer attys	Luskey Brothers & Co., Inc.
	Remer Franklin I Hurwitz Hurwitz & Remer attys	Luskey Brothers & Co., Inc.
	Meade Michael J Hurwitz Hurwitz & Remer attys	Luskey Brothers & Co., Inc.
	MacDonald James B Hurwitz Hurwitz & Remer attys	Luskey Brothers & Co., Inc.
	Hurwitz Robert R California State Of Inheritance Tax Referee	Luskey Brothers & Co., Inc.
	Hurwitz Robt R Hurwitz Hurwitz & Remer attys	Luskey Brothers & Co., Inc.
	Hurwitz Hurwitz & Remer attys	Luskey Brothers & Co., Inc.
	Hurwitz Max Hurwitz Hurwitz & Remer attys	Luskey Brothers & Co., Inc.
1970	COMPENSATION APPEALS BOARD	General Telephone Co., of California
	Robert R Hurwitz	General Telephone Co., of California
	Farrell David & Co	General Telephone Co., of California
1966	Remer Franklin I Hurwitz Hurwitz & Remer attys	Pacific Telephone
	Korican Peter Hurwitz Hurwitz & Remer atty	Pacific Telephone
	Klarin Melvin J atty	Pacific Telephone
	Hurwitz Robt R Hurwitz Hurwitz & Remar attys	Pacific Telephone
	Hurwitz Max Hurwitz Hurwitz & Remer attys	Pacific Telephone
	Hurwitz Hurwitz & Remer attys	Pacific Telephone
	Cohen Sam Hurwitz Hurwitz & Remer attys	Pacific Telephone
	Ashton Harry atty	Pacific Telephone

432 32ND ST

<u>Year</u>	<u>Uses</u>	Source
2013	PHLAIRE	Cole Information Services
2008	WACKY SHAK	Cole Information Services
	RICKY CHERRY PHLAIRE SALON	Cole Information Services
2003	CABO SURF TOURS	Cole Information Services

<u>Year</u>	<u>Uses</u>	<u>Source</u>
2003	ROCK	Cole Information Services
2002	CHUCKS BARBER	Haines Company
	MINERMary	Haines Company
1975	Jerrys Barber Shop	Luskey Brothers & Co., Inc.
1970	Harrys Barber Shop	General Telephone Co., of California
	Bane Harry Harrys Barber Shop	General Telephone Co., of California
1966	Jones Mabel gifts	Pacific Telephone
	Harrys Barber Shop	Pacific Telephone
	Bane Harry Harrys Barber Shop	Pacific Telephone
1955	Lido Barber Shop	The Pacific Telephone and Telegraph Co.
	Shade Shop The venetian blinds	The Pacific Telephone and Telegraph Co.

434 32ND ST

<u>Year</u>	<u>Uses</u>	<u>Source</u>
2002	XXXX	Haines Company
1955	Jacobsen Dan A rl est	The Pacific Telephone and Telegraph Co.
1950	Roese Chas J The John Vogel Co	The Pacific Telephone and Telegraph Co.
	Orr V Serv	The Pacific Telephone and Telegraph Co.
	Lido Isle Ofc	The Pacific Telephone and Telegraph Co.

436 32ND ST

<u>Year</u>	<u>Uses</u>	<u>Source</u>
2003	WEB EXAM	Cole Information Services
2002	XXXX	Haines Company
1970	Decker Harold C DOS	General Telephone Co., of California
1966	Decker Harold C DDS	Pacific Telephone
1955	Decker Harold C DDS	The Pacific Telephone and Telegraph Co.
1950	Decker Harold C DDS	The Pacific Telephone and Telegraph Co.

475 32ND ST

<u>Year</u>	<u>Uses</u>	Source
2002	XXXX	Haines Company
1991	Newport Beach	Pacific Bell
1975	FIRE DEPARTMENT	Luskey Brothers & Co., Inc.
1970	FIRE DEPT	General Telephone Co., of California
	Newport Beach City of Look Under Newport Harbor or Corona Del Mar CHAMBER OF COMMERCE	General Telephone Co., of California
	Fire Alarms Only La Habra To Report Fires Only Bu Lsiness calls La Habra Heights Newport Beach	General Telephone Co., of California

<u>Year</u>	<u>Uses</u>	<u>Source</u>
1966	Newport Beach City of CITY HALL	Pacific Telephone
	FIRE DEPT	Pacific Telephone
1955	Fire Dept	The Pacific Telephone and Telegraph Co.
	Newport Beach	The Pacific Telephone and Telegraph Co.

499 32ND ST

<u>Year</u>	<u>Uses</u>	<u>Source</u>
1991	Salrzann F	Pacific Bell

503 32ND ST

303 32ND 31			
<u>Year</u>	<u>Uses</u>	Source	
2013	JOLLIFFE & ASSOCIATES	Cole Information Services	
	RITNER GROUP INC	Cole Information Services	
	JAKOSKY PROPERTIES INC	Cole Information Services	
	SPRINGER T E ASSOCIATES	Cole Information Services	
	CALIFORNIA OUTDOOR ADVERTISING	Cole Information Services	
2008	ROSEVILLE SQ PARTNERS A CALIFO	Cole Information Services	
	JOLLIFFE & ASSOCIATES INC	Cole Information Services	
	ENERGY EFFICENT TECHNOLOGIES	Cole Information Services	
	CALIFORNIA OUTDOOR ADVERTISING INC	Cole Information Services	
	JACKETT FULTON LLC	Cole Information Services	
	SPRINGER T E ASSOCIATES	Cole Information Services	
	HAWK VISION LLC	Cole Information Services	
	JAKOSKY PROPERTIES	Cole Information Services	
2003	TROWBRIDGE CORP	Cole Information Services	
	HISPANIC OUTDOOR ADVERTISING	Cole Information Services	
	REGENCY OUTDOOR ADVERTISING	Cole Information Services	
	HJT HOLLYWOOD	Cole Information Services	
	KURT DONAT ARCHITECT	Cole Information Services	
	CALIFORNIA OUTDOOR ADVERTISING	Cole Information Services	
	QUESTAR ENGINEERING INC	Cole Information Services	
	JAKOSKY PROPERTIES	Cole Information Services	
2002	ADVERTISING TROWBRIDGECORP	Haines Company	
	ENGINEERING INC REGENCY OUTDOOR	Haines Company	
	QUESTAR	Haines Company	
	JOLLIFFE&ASSOCIATE	Haines Company	
	TECHNOLOGIES HISPANIC OUTDOOR	Haines Company	
	ARCHITECT ENERGY EFFICENT	Haines Company	

<u>Year</u>	<u>Uses</u>	<u>Source</u>
2002	ADVERTISING DONATKURT	Haines Company
	v CALIFORNIA OUTDOOR	Haines Company
	ADVERTISING JAKOSKY PROPERTIES	Haines Company
1991	echnical Support Services In	Pacific Bell
	TSSI	Pacific Bell
	Etc Interior Decor	Pacific Bell
	Computype Inc	Pacific Bell
1986	Multi Media Model	Pacific Bell
	Multi Media Group Inc	Pacific Bell
	MultiMedia Advertising	Pacific Bell
	Aureo Exito Inc	Pacific Bell
1970	NASCO THE FRED NASH COMPANY	General Telephone Co., of California
1966	ONeill & Associates bldg desgn	Pacific Telephone
	Ofc	Pacific Telephone
	Nash Fred Co Building Contractors	Pacific Telephone
1955	Seven Islands Realty & Investment Co	The Pacific Telephone and Telegraph Co.

505 32ND ST

<u>Year</u>	<u>Uses</u>	Source
2002	xxxx	Haines Company
1991	Dental Center	Pacific Bell
	Thrift Shop	Pacific Bell
	Assistance League Of Orange	Pacific Bell
	Assistance League Service Center	Pacific Bell
	Thrift Shop Assistance League Of Newport Beach	Pacific Bell
	Thrift Village Thrift Store	Pacific Bell
1986	Dental Center	Pacific Bell
	Thrift Shop	Pacific Bell
	Assistance League Service Center	Pacific Bell
1975	Social Services Ofc	Luskey Brothers & Co., Inc.
	Dental Center	Luskey Brothers & Co., Inc.
	Assistance League Of Orange	Luskey Brothers & Co., Inc.
	Thrift Shop	Luskey Brothers & Co., Inc.
	Service Center	Luskey Brothers & Co., Inc.
1970	Thrift Shop Assistance League of Newport Beach	General Telephone Co., of California
	Thrift Shop	General Telephone Co., of California
	Assistance League of Newport Beach	General Telephone Co., of California
	Social Services Ofc	General Telephone Co., of California

<u>Year</u>	<u>Uses</u>	<u>Source</u>
1970	Assistance League of Newport Beach	General Telephone Co., of California
	Assistance League of Newport Beach	General Telephone Co., of California
	Serv Center	General Telephone Co., of California
1966	Thrift Shop Assistance League of Newport Beach	Pacific Telephone
	Assistance League of Newport Beach social services ofc	Pacific Telephone
	Thrift Shop	Pacific Telephone
	Assistance League of Newport Beach	Pacific Telephone
	Assistance League of Newport Beach	Pacific Telephone
	Serv Center	Pacific Telephone
1955	Serv Center	The Pacific Telephone and Telegraph Co.
	Thrift Shop	The Pacific Telephone and Telegraph Co.

32ND VIA GRANADOS MIEN VLPJO

279 32ND VIA GRANADOS MIEN VLPJO

<u>Year</u>	<u>Uses</u>	<u>Source</u>
1980	Brown N D	Pacific Telephone

32ND WB

503 32ND WB

<u>Year</u>	<u>Uses</u>	Source
1970	Nasco Marine Division of Nasco Ltd	General Telephone Co., of California

<u>33RD</u>

300 33RD

<u>Year</u>	<u>Uses</u>	<u>Source</u>
1995	Prentice Gary	Pacific Bell
	Deakins Myrtle	Pacific Bell
1986	Deakins Myrtle	Pacific Bell
	Prentice Gary	Pacific Bell
1980	Larsen Stella H	Pacific Telephone

301 33RD

<u>Year</u>	<u>Uses</u>	Source
1995	Ward Shirley	Pacific Bell
1980	Ward Shirley	Pacific Telephone

302 33RD

<u>Year</u>	<u>Uses</u>	<u>Source</u>
1995	Clifford Jack& George	Pacific Bell
1980	OBrien Philip J	Pacific Telephone

303 33RD

<u>Year</u>	<u>Uses</u>	<u>Source</u>
1980	Jas F	Pacific Telephone

304 33RD

<u>Year</u>	<u>Uses</u>	Source
1995	Brown Kay	Pacific Bell
1991	Brown Keith	Pacific Bell
	Brown Wm A	Pacific Bell
	Brown Kay	Pacific Bell
1986	Brown Kay	Pacific Bell
	Brown Wm A	Pacific Bell
1980	Brown Wm A	Pacific Telephone

305 33RD

<u>Year</u>	<u>Uses</u>	<u>Source</u>
1995	Kuster David	Pacific Bell
	Kuster David	Pacific Bell
1986	Kustr David	Pacific Bell

306 33RD

<u>Year</u>	<u>Uses</u>	<u>Source</u>
1995	Keuning Mark	Pacific Bell
1986	Keuning Mark	Pacific Bell
1980	Keuning Mark	Pacific Telephone

307 33RD

<u>Year</u>	<u>Uses</u>	<u>Source</u>
1986	Mowatt N A	Pacific Bell
1980	Maestas Rick	Pacific Telephone
	Toll Alan	Pacific Telephone
	TI	Pacific Telephone

308 33RD

<u>Year</u>	<u>Uses</u>	<u>Source</u>
1980	Berry Tom	Pacific Telephone

312 33RD

YearUsesSource1995Yacobucci LPacific Bell

315 33RD

YearUsesSource1995Schultz ErnestPacific Bell1980Schultz ErnestPacific Telephone

33RD NB

303 33RD NB

<u>Year</u> <u>Uses</u> <u>Source</u>

1970 Maxey Lyle D General Telephone Co., of California

310 33RD NB

<u>Year</u> <u>Uses</u> <u>Source</u>

1970 Kauppi Frederick J General Telephone Co., of California

33RD NBLVD

305 33RD NBLVD

<u>Year</u> <u>Uses</u> <u>Source</u>

1970 Ferguson Ronald W General Telephone Co., of California

33RD ST

285 33RD ST

YearUsesSource1986Amodt AlPacific Bell

300 33RD ST

<u>Year</u>	<u>Uses</u>	<u>Source</u>
2002	PRENTICE Gary	Haines Company
	DEAKINS Myrtle	Haines Company
1991	Deakins Myrtle	Pacific Bell
	Prentice Gary	Pacific Bell
1975	Larsen Stella H	Luskey Brothers & Co., Inc.
1970	Larsen Stella H	General Telephone Co., of California
1966	Larsen Stella H	Pacific Telephone

301 33RD ST

_	<u>Year</u>	<u>Uses</u>	<u>Source</u>
2	2002	WARDShirley	Haines Company
		i ROVINSKYJe V	Haines Company
1	1975	Limbird Richard E	Luskey Brothers & Co., Inc.
1	1970	Limbird Richard E	General Telephone Co., of California
1	1966	Steckbauer Stephen L	Pacific Telephone
		Peoples Ruth M	Pacific Telephone

302 33RD ST

<u>Year</u>	<u>Uses</u>	<u>Source</u>
2002	CLIFFORD Jack	Haines Company
1970	Winkler Phil G	General Telephone Co., of California

303 33RD ST

<u>Year</u>	<u>Uses</u>	Source
1991	Hale Randy & Kara	Pacific Bell
1975	Maxey Ellen	Luskey Brothers & Co., Inc.
	Kazarian Ken	Luskey Brothers & Co., Inc.
1966	Laun Dorothy F	Pacific Telephone
1955	Hansen Elizabeth R	The Pacific Telephone and Telegraph Co.

304 33RD ST

<u>Year</u>	<u>Uses</u>	Source
2008	AMERICA AMERICA	Cole Information Services
2002	DOWNS Clifford	Haines Company
	BROWN William A	Haines Company
	BROWN Kay	Haines Company
1975	Brown Wm A	Luskey Brothers & Co., Inc.
	Nelson J	Luskey Brothers & Co., Inc.
1970	Brown Wm A	General Telephone Co., of California
1966	Brown Wm A	Pacific Telephone
1955	Maffer Guy	The Pacific Telephone and Telegraph Co.
1950	Bohna V L r	The Pacific Telephone and Telegraph Co.

305 33RD ST

<u>Year</u>	<u>Uses</u>	<u>Source</u>
2008	ELITE CONSULTING SERVICES	Cole Information Services
2002	HYATT Dean	Haines Company
	BELLINOJrm	Haines Company
1991	Kuster David	Pacific Bell

<u>Source</u>

<u>Year</u>

<u>Uses</u>

<u>rear</u>	<u>USES</u>	<u>Source</u>
1975	Sutherland Donald J	Luskey Brothers & Co., Inc.
1966	Taylor Skip	Pacific Telephone
1950 Routt Alice C r Th		The Pacific Telephone and Telegraph Co.
306 33RD	ST	
<u>Year</u>	<u>Uses</u>	Source
2002	FORD James C	Haines Company
1991	Keuning Mark	Pacific Bell
1975	ODaly Pat	Luskey Brothers & Co., Inc.
1970	Trager Thos K	General Telephone Co., of California
1950	Newberry Smith r	The Pacific Telephone and Telegraph Co.
307 33RD	ST	
<u>Year</u>	<u>Uses</u>	Source
2008	ELITE CONSULTING SERVICES	Cole Information Services
2002	i SANDOVALMike Jr	Haines Company
	ORUSHMORE David	Haines Company
1991	Mowatt NA	Pacific Bell
1986	Sands Robt	Pacific Bell
1975	MacGrath A Patrick	Luskey Brothers & Co., Inc.
1966	Schneider D	Pacific Telephone
1955	Routt Alice C	The Pacific Telephone and Telegraph Co.
1950	Edgar T E r	The Pacific Telephone and Telegraph Co.
308 33RD	ST	
<u>Year</u>	<u>Uses</u>	<u>Source</u>
2002	DEWBERRYMichael	Haines Company
	DENBERRYJenni ler	Haines Company
1991	Paquette David & Joanne	Pacific Bell
	Griffith C	Pacific Bell
1986	Berry Tom	Pacific Bell
1975	Weldon Vicki	Luskey Brothers & Co., Inc.
	Berry Tom	Luskey Brothers & Co., Inc.
1970	Kelso Steven M	General Telephone Co., of California
1955	Thompson Roland	The Pacific Telephone and Telegraph Co.
1950	Guertin Frank D r	The Pacific Telephone and Telegraph Co.
309 33RD	ST	
<u>Year</u>	<u>Uses</u>	Source
2002	MACORITTOWal ler	Haines Company

Page 45 3742509-6

<u>Year</u>	<u>Uses</u>	Source
2002	A URBANSKIMicheal J	Haines Company
1991	Poole Lynnette	Pacific Bell
	Poole M	Pacific Bell
1975	Zapata Cesar A	Luskey Brothers & Co., Inc.
	Ross Frank J	Luskey Brothers & Co., Inc.
1970	Ross Frank J	General Telephone Co., of California
1966	Miller Lorenzo C	Pacific Telephone
1950	Durocher A R r	The Pacific Telephone and Telegraph Co.

310 33RD ST

<u>Year</u>	<u>Uses</u>	<u>Source</u>
2002	BRACHMANJames	Haines Company
1975	Wagner Marlea Faye	Luskey Brothers & Co., Inc.
	Cantor Geo	Luskey Brothers & Co., Inc.
	Brachman Jas B	Luskey Brothers & Co., Inc.
1970	Cantor Geo	General Telephone Co., of California
1966	Cantor Geo	Pacific Telephone

311 33RD ST

<u>Year</u>	<u>Uses</u>	<u>Source</u>
2008	AMBYANCE COM	Cole Information Services
2002	MATTSON Jennifer	Haines Company
1991	Cancilla J	Pacific Bell
1975	Squires Leroy C	Luskey Brothers & Co., Inc.
1970	Squires Leroy C	General Telephone Co., of California
1966	Pryor Lois V	Pacific Telephone
1955	Lanenga Johanna	The Pacific Telephone and Telegraph Co.
	Papay M F Dr	The Pacific Telephone and Telegraph Co.

312 33RD ST

<u>Year</u>	<u>Uses</u>	Source
2002	OBELNAPaul	Haines Company
	iy HALE Amy	Haines Company
	HALE Randy	Haines Company
1975	Beltramo M C	Luskey Brothers & Co., Inc.
	Springer Tim C	Luskey Brothers & Co., Inc.
	Kauppi Frederick J	Luskey Brothers & Co., Inc.
1966	Squires Louise H	Pacific Telephone
1955	Hilliker Marlynn	The Pacific Telephone and Telegraph Co.

313 33RD ST

<u>Year</u>	<u>Uses</u>	Source
2002	ODEPUTRON Lourse	Haines Company
1975	Squires Louise H	Luskey Brothers & Co., Inc.
1970	Squires Louise H	General Telephone Co., of California
1950	Hall Stafford M r	The Pacific Telephone and Telegraph Co.

314 33RD ST

<u>Year</u>	<u>Uses</u>	Source
2008	LOAN PROCEEDS CO	Cole Information Services
2002	OCHEHABIHazem	Haines Company
1991	Hovey Brian & Charisse	Pacific Bell
	Hovey Charles Jr	Pacific Bell
1970	Zimmerman Bonnie	General Telephone Co., of California
	Sturm Bradley L	General Telephone Co., of California
1966	Smith Harlan D W	Pacific Telephone
1955	Hughes Helen	The Pacific Telephone and Telegraph Co.
1950	Binder Barbara r	The Pacific Telephone and Telegraph Co.

315 33RD ST

<u>Year</u>	<u>Uses</u>	<u>Source</u>
2002	SCHULTZ Ernest	Haines Company
1991	Schultz Ernest	Pacific Bell
1986	Schultz Ernest	Pacific Bell
1975	Schultz Ernest	Luskey Brothers & Co., Inc.
1970	Sctiultz Ernest	General Telephone Co., of California
1966	Schultz Ernest	Pacific Telephone
1955	Schultz Ernest r	The Pacific Telephone and Telegraph Co.
1950	Schultz Ernest r	The Pacific Telephone and Telegraph Co.

351 33RD ST

<u>Year</u>	<u>Uses</u>	<u>Source</u>
2002	h TIMMONSKelly A	Haines Company

33RD ST WB

311 33RD ST WB

<u>Year</u>	<u>Uses</u>	<u>Source</u>
1966	Mac Innes Priscilla R	Pacific Telephone

34T

313 34T

<u>Year</u> <u>Uses</u> <u>Source</u>

1980 olyman Daniel Pacific Telephone

<u>34TH</u>

303 34TH

YearUsesSource1995Alustiza DPacific Bell1986Gasdia John A JrPacific Bell

304 34TH

YearUsesSource1986Haan Richard GPacific Bell1980English MPacific Telephone

306 34TH

YearUsesSource1986Mc DII MPacific Bell1980Mc DII IMPacific Telephone

308 34TH

YearUsesSource1986Goodz Mrtchell JPacific Bell

309 34TH

YearUsesSource1991Kennedy DennisPacific BellGibson MollyPacific BellFryer BradleyPacific Bell1980Lawlor MEPacific Telephone

313 34TH

YearUsesSource1986Mc Kenae JeanmePacific Bell1980Lilley EdwPacific TelephoneBroggi PaulPacific Telephone

314 34TH

<u>Year</u>	<u>Uses</u>	<u>Source</u>
1995	Gehring Robert Jr	Pacific Bell
1986	Colvin Chris	Pacific Bell
1980	Clark Thos R	Pacific Telephone

315 34TH

<u>Year</u>	<u>Uses</u>	<u>Source</u>
1995	Berbaum Greg	Pacific Bell
1986	Hobart Sheryl Rusty	Pacific Bell
1980	Kruska Jos	Pacific Telephone

501 34TH

<u>Year</u>	<u>Uses</u>	<u>Source</u>
1980	Conover Helen	Pacific Telephone

503 34TH

<u>Year</u>	<u>Uses</u>	<u>Source</u>
1995	Redmon VC	Pacific Bell
1986	Redmon VC	Pacific Bell

<u>34TH ST</u>

302 34TH ST

<u>Year</u>	<u>Uses</u>	Source
1995	Trahanovsky J	Pacific Bell
1991	Trahanovsky J	Pacific Bell
	Guynn Holly	Pacific Bell
1975	Glennon D	Luskey Brothers & Co., Inc.
1966	Barnard Irene M	Pacific Telephone

303 34TH ST

<u>Year</u>	<u>Uses</u>	<u>Source</u>
2002	TRESTERIrwin	Haines Company
1975	Vick Jack Jr	Luskey Brothers & Co., Inc.
	Murgula Anthony L	Luskey Brothers & Co., Inc.
1955	Wilson Jas C	The Pacific Telephone and Telegraph Co.

304 34TH ST

<u> Year</u>	<u>Uses</u>	Source
2002	ENGLISHForrest	Haines Company

<u>Year</u>	<u>Uses</u>	<u>Source</u>
1991	English Scott	Pacific Bell
1975	Von Gunten L	Luskey Brothers & Co., Inc.
1970	Knauss C H	General Telephone Co., of California
1966	Lane Ann	Pacific Telephone
	Freeland Laurie	Pacific Telephone

305 34TH ST

<u>Year</u>	<u>Uses</u>	<u>Source</u>
2002	SCHATZEDER Arhur	Haines Company
1991	Sepe Mike	Pacific Bell
1966	Becker Leonard J Jr	Pacific Telephone

306 34TH ST

<u>Year</u>	<u>Uses</u>	<u>Source</u>
2002	MCDILL Robert	Haines Company
1995	Mc Dill M	Pacific Bell
1991	Mc Di IIM	Pacific Bell
1975	McDill M	Luskey Brothers & Co., Inc.
1970	Mc Dill M	General Telephone Co., of California

307 34TH ST

<u>Year</u>	<u>Uses</u>	<u>Source</u>
2003	SPORTSOPINION CO	Cole Information Services

308 34TH ST

<u>Year</u>	<u>Uses</u>	<u>Source</u>
2002	XXXX	Haines Company
1991	Clayton R W	Pacific Bell
1975	Nicholson Kenneth F	Luskey Brothers & Co., Inc.
	Gaughan Francis J	Luskey Brothers & Co., Inc.
1970	Riddell Orin MD	General Telephone Co., of California
1966	Matheny Jas M	Pacific Telephone
1955	Scherer Richard E	The Pacific Telephone and Telegraph Co.

309 34TH ST

<u>Year</u>	<u>Uses</u>	Source
2002	XXXX	Haines Company
1986	Mason D	Pacific Bell
	Daniels Scott	Pacific Bell
1975	Seidler T	Luskey Brothers & Co., Inc.

<u>Year</u>	<u>Uses</u>	Source
1975	McLemore M Eileen	Luskey Brothers & Co., Inc.
	Dubin Hali	Luskey Brothers & Co., Inc.
1970	Riersgard Debbie	General Telephone Co., of California
	Riersgard Daryl D Lt	General Telephone Co., of California
	Pitts Pamela	General Telephone Co., of California
	Patterson Doug	General Telephone Co., of California
	Howell Judy	General Telephone Co., of California
	Beach David F	General Telephone Co., of California
1966	George Lorne	Pacific Telephone
1955	Stonaker Roy A	The Pacific Telephone and Telegraph Co.
1950	Everette Evalyn r	The Pacific Telephone and Telegraph Co.

310 34TH ST

<u>Year</u>	<u>Uses</u>	<u>Source</u>
2002	JANESNorman	Haines Company
1975	Smith S R	Luskey Brothers & Co., Inc.
1966	Koraers Ronald W	Pacific Telephone

311 34TH ST

<u>Year</u>	<u>Uses</u>	<u>Source</u>
2002	DIPIETRANTONS	Haines Company
1970	Watts Jas W Jr	General Telephone Co., of California
	Bush Richard E	General Telephone Co., of California
1966	Bush Richard E	Pacific Telephone
1955	Trump Clyde	The Pacific Telephone and Telegraph Co.

313 34TH ST

<u>Year</u>	<u>Uses</u>	<u>Source</u>
2002	MCCARTHYBrian	Haines Company
1991	Piotrowski Donna	Pacific Bell
1975	Lilley Edw	Luskey Brothers & Co., Inc.
1970	Zeitler Don	General Telephone Co., of California
1966	Hatfield Greg	Pacific Telephone
	Stout Vic	Pacific Telephone

314 34TH ST

<u>Year</u>	<u>Uses</u>	<u>Source</u>
2002	WAGNERBarbara OO	Haines Company
1995	Zanck Barry E	Pacific Bell
1991	Gehring Robert Jr	Pacific Bell

<u>Year</u>	<u>Uses</u>	<u>Source</u>
1991	Zanck Barry E	Pacific Bell
1975	Clark Thos R	Luskey Brothers & Co., Inc.

315 34TH ST

<u>Year</u>	<u>Uses</u>	<u>Source</u>
2002	WASDENJudd	Haines Company
	r KOZLOWSKISIan	Haines Company
1975	Kruska Max	Luskey Brothers & Co., Inc.
	Barker John W	Luskey Brothers & Co., Inc.
1970	Hart Jas E	General Telephone Co., of California
1966	Ramsay Alex	Pacific Telephone
1955	Phillips E H Mrs	The Pacific Telephone and Telegraph Co.
	Winship Earl B	The Pacific Telephone and Telegraph Co.
1950	West Thelma Mrs r	The Pacific Telephone and Telegraph Co.

347 34TH ST

<u>Year</u>	<u>Uses</u>	<u>Source</u>
2002	LONGOJohn	Haines Company

352 34TH ST

<u>Year</u>	<u>Uses</u>	<u>Source</u>
2002	TRAHANOVSKYJ	Haines Company
	SNOROLUNDMarca	Haines Company

501 34TH ST

<u>Year</u>	<u>Uses</u>	<u>Source</u>
2002	OCONOVERGD	Haines Company
1975	Guss Jas R	Luskey Brothers & Co., Inc.
	Conover Helen	Luskey Brothers & Co., Inc.
1966	Shafer Homer E	Pacific Telephone
	White Nettie M	Pacific Telephone
1955	Shafer Homer E	The Pacific Telephone and Telegraph Co.
	Nelson R L Dick	The Pacific Telephone and Telegraph Co.
1950	Shafer Homer E r	The Pacific Telephone and Telegraph Co.
	Bornefeld G C r	The Pacific Telephone and Telegraph Co.

503 34TH ST

<u>rear</u>	<u>Uses</u>	<u>Source</u>
2002	a TUCKAimee	Haines Company
1991	Redmon V C	Pacific Bell

<u>Year</u>	<u>Uses</u>	Source
1991	Mc Intosh Donald D	Pacific Bell
1975	Redmon V C	Luskey Brothers & Co., Inc.
1970	Pelton F W	General Telephone Co., of California
	Redmon V C	General Telephone Co., of California
1966	Redmon V C	Pacific Telephone
	Pelton F W	Pacific Telephone
1955	Redmon V C r	The Pacific Telephone and Telegraph Co.
	Yellow Cab of Newport & Costa Mesa	The Pacific Telephone and Telegraph Co.
1950	Redmon V C r	The Pacific Telephone and Telegraph Co.
	Yellow Cab of Newport & Costa Mesa	The Pacific Telephone and Telegraph Co.
1946	Seehorn W D r	Southern California Telephone Co.
	Ruiz Frank A r	Southern California Telephone Co.

526 34TH ST

<u>Year</u>	<u>Uses</u>	<u>Source</u>
1991	Balbas Efren & Vicky	Pacific Bell

540 34TH ST

<u>Year</u>	<u>Uses</u>	<u>Source</u>
1991	Campbell P	Pacific Bell

593 34TH ST

<u>Year</u>	<u>Uses</u>	Source
2002	REDMONVC	Haines Company

<u>35 S 1</u>

521 35 S 1

<u>Year</u>	<u>Uses</u>	<u>Source</u>
1995	Gardner R R	Pacific Bell

<u>35 Z 4</u>

582 35 Z 4

<u>Year</u>	<u>Uses</u>	<u>Source</u>
1991	Perry William B Jr	Pacific Bell

<u>35TH</u>

500 35TH

<u>Year</u>	<u>Uses</u>	<u>Source</u>
1995	Kostel TIm	Pacific Bell
1986	Devlin Bradley	Pacific Bell
	Ellis Bernadett	Pacific Bell
	Quigley Sara	Pacific Bell
	Krewson Bryan	Pacific Bell
	Stone Chuck R	Pacific Bell

501 35TH

<u>Year</u>	<u>Uses</u>	<u>Source</u>
1980	Banwell Brent	Pacific Telephone

504 35TH

<u>Year</u>	<u>Uses</u>	<u>Source</u>
1986	Selling Robt L RBD	Pacific Bell
	Seiling Robt L	Pacific Bell
1980	Sailing Robt L	Pacific Telephone

505 35TH

<u>Year</u>	<u>Uses</u>	<u>Source</u>
1986	Jones Casey	Pacific Bell
1980	Archiambault Reed	Pacific Telephone
	Mc Masters Scott	Pacific Telephone
	Wright Douglas D	Pacific Telephone

506 35TH

<u>Year</u>	<u>Uses</u>	<u>Source</u>
1995	Reynolds Hart	Pacific Bell
1986	Reynolds Hart	Pacific Bell
	Reynolds K	Pacific Bell

507 35TH

<u>Year</u>	<u>Uses</u>	<u>Source</u>
1995	Owen James	Pacific Bell
1986	Herballfe	Pacific Bell
1980	Owen Scott	Pacific Telephone

508 35TH

<u>Year</u>	<u>Uses</u>	Source
1991	Jackson Todd A	Pacific Bell
1986	Smith Scott	Pacific Bell
1980	Taytor Gerri	Pacific Telephone
	Voettiner Roger	Pacific Telephone

509 35TH

<u>Year</u>	<u>Uses</u>	<u>Source</u>
1995	Dunmire Larry	Pacific Bell
	Dunmire Larry	Pacific Bell
1980	Brehleney N R	Pacific Telephone
	Brehm Albert J Sr	Pacific Telephone
	Perin Jojo	Pacific Telephone

510 35TH

<u>Year</u>	<u>Uses</u>	<u>Source</u>
1986	Martin M J	Pacific Bell
1980	Scot Martin	Pacific Telephone

511 35TH

<u>Year</u>	<u>Uses</u>	<u>Source</u>
1995	Miller Adam	Pacific Bell
1991	Holt N	Pacific Bell
1986	Holt N	Pacific Bell

512 35TH

<u>Year</u>	<u>Uses</u>	<u>Source</u>
1991	Hill R	Pacific Bell

513 35TH

<u>Year</u>	<u>Uses</u>	<u>Source</u>
1980	L a Vaute Leonard	Pacific Telephone

515 35TH

<u>Year</u>	<u>Uses</u>	<u>Source</u>
1995	Grothus JP	Pacific Bell
1980	Arthur Geo	Pacific Telephone

516 35TH

<u>Year</u>	<u>Uses</u>	<u>Source</u>
1986	Sterling M	Pacific Bell

<u>Year</u> <u>Uses</u> <u>Source</u>

1980 Bel Ier Jack Pacific Telephone

Peaterson Pacific Telephone
Pederson Saen M & Mary L Pacific Telephone

Voeltz J Pacific Telephone

.

517 35TH

<u>Year</u> <u>Uses</u> <u>Source</u>

1995 Jancik Jennifer Pacific Bell

519 35TH

<u>Year</u> <u>Uses</u> <u>Source</u>

1980 I Shanghai Trading Co Pacific Telephone

Luker S E Pacific Telephone

35TH ST

393 35TH ST

<u>Year</u> <u>Uses</u> <u>Source</u>

2002 NAPLES Mchael Haines Company

399 35TH ST

<u>Year</u> <u>Uses</u> <u>Source</u>

2002 HARRIMANEnk D Haines Company

la KENNEDY Shawn Haines Company
HARRIMANIrik Haines Company

500 35TH ST

<u>Year</u> <u>Uses</u> <u>Source</u>

2002 MLLS Charlottes Haines Company
/c DECKER James Haines Company

1975 Bachoc Marianne Luskey Brothers & Co., Inc.

501 35TH ST

1950

Smith Graeme C r

<u>Uses</u> **Source** <u>Year</u> 2002 Haines Company SHATZEN Solly 1986 Ahrens Stan & Laura Pacific Bell 1975 Luskey Brothers & Co., Inc. Smith Paul Crawford General Telephone Co., of California 1970 Smith Pauf Crawford 1966 Smith Paul Crawford Pacific Telephone 1955 The Pacific Telephone and Telegraph Co. Smith Graeme C

3742509-6 Page 56

The Pacific Telephone and Telegraph Co.

502 35TH ST

<u>Year</u>	<u>Uses</u>	<u>Source</u>
2002	MUSGROVESharon	Haines Company
	PALMER L	Haines Company
1995	Palmer Lou	Pacific Bell
1991	Palmer Lou	Pacific Bell
1986	Palmer Lou	Pacific Bell
1975	Palmer Lou	Luskey Brothers & Co., Inc.
1970	Palmer Lou	General Telephone Co., of California
1966	Hill Geo J	Pacific Telephone
1955	Mayhew H F	The Pacific Telephone and Telegraph Co.
1950	Petersen C J r	The Pacific Telephone and Telegraph Co.

503 35TH ST

<u>Year</u>	<u>Uses</u>	Source
1986	Peterson Karen A	Pacific Bell
1975	Hoover Robt D	Luskey Brothers & Co., Inc.
1966	Weeks W A Mrs	Pacific Telephone
	Worrell Lyle A	Pacific Telephone
1955	Killmeyer Barbara Mrs	The Pacific Telephone and Telegraph Co.
1950	Funk Ray r	The Pacific Telephone and Telegraph Co.
1946	Funk Ray r	Southern California Telephone Co.

504 35TH ST

<u>Year</u>	<u>Uses</u>	<u>Source</u>
2002	SHALUNJance	Haines Company
1975	Seiling Robt L RBD	Luskey Brothers & Co., Inc.
1970	Selling Lorraine	General Telephone Co., of California
	Selling Robt L RBD	General Telephone Co., of California
1966	Mack Leland S	Pacific Telephone
	Mack Raull Sanders	Pacific Telephone
	Mack Vivian M	Pacific Telephone
1955	Holte Edith M	The Pacific Telephone and Telegraph Co.

505 35TH ST

<u>Year</u>	<u>Uses</u>	Source
1991	Hein Ronda	Pacific Bell
1986	Glass T S	Pacific Bell
1970	Collings Jos Z	General Telephone Co., of California
	Collings Tom S	General Telephone Co., of California

<u>Year</u>	<u>Uses</u>	<u>Source</u>
1955	Johnson John	The Pacific Telephone and Telegraph Co.

506 35TH ST

<u>Year</u>	<u>Uses</u>	<u>Source</u>
2002	JOHNSJi IA	Haines Company
	REYNOLDS Har	Haines Company
1991	Reynolds Hart	Pacific Bell
	Reynolds K	Pacific Bell
1975	Schlum Robt M	Luskey Brothers & Co., Inc.
1970	Schlum Robt M	General Telephone Co., of California
1966	Schlum Robt M	Pacific Telephone
1950	Johnston Mary r	The Pacific Telephone and Telegraph Co.

507 35TH ST

<u>Year</u>	<u>Uses</u>	<u>Source</u>
2002	OWEN James	Haines Company
	TRWILLOKnrl A	Haines Company
	h OWEN James	Haines Company
1986	Owen Scott	Pacific Bell
	Hutchison Young	Pacific Bell
1975	Scully M	Luskey Brothers & Co., Inc.
1966	Van Noorden Dory R	Pacific Telephone
	Klinefelter Geo	Pacific Telephone
1955	Gibson R	The Pacific Telephone and Telegraph Co.
1950	Gibson R r	The Pacific Telephone and Telegraph Co.

508 35TH ST

<u>Year</u>	<u>Uses</u>	Source
2002	JACKSON Todd	Haines Company
	MARSHALLPaul	Haines Company
	DAVIDSONGeorge	Haines Company
1995	Jackson Todd A	Pacific Bell
1991	Smith Scott	Pacific Bell
1986	Bailey Robert	Pacific Bell
1975	Troolines Karen	Luskey Brothers & Co., Inc.
	Wescott B	Luskey Brothers & Co., Inc.
	Sire Sukie	Luskey Brothers & Co., Inc.
	Burgy D	Luskey Brothers & Co., Inc.
1970	Landis Blanche S	General Telephone Co., of California

<u>Year</u>	<u>Uses</u>	Source
1970	Muth Douglas F	General Telephone Co., of California
1966	Jones Robt L	Pacific Telephone
1950	Mc Laughlin J W r	The Pacific Telephone and Telegraph Co.
1946	Tousley Roy E r	Southern California Telephone Co.

509 35TH ST

<u>Year</u>	<u>Uses</u>	<u>Source</u>
1991	Turner Dan	Pacific Bell
	Smith Chris	Pacific Bell
1986	OBrien Peter J	Pacific Bell
	Dunmire Larry	Pacific Bell

510 35TH ST

<u>Year</u>	<u>Uses</u>	<u>Source</u>
1975	Martin Gary	Luskey Brothers & Co., Inc.
1966	Basabe Rene S	Pacific Telephone
1955	Drever Jas	The Pacific Telephone and Telegraph Co.

511 35TH ST

<u>Year</u>	<u>Uses</u>	Source
2002	HOWELLMdhael	Haines Company
	MARKS Daniel	Haines Company
1991	Vilardi Guy	Pacific Bell
1986	Muggie s	Pacific Bell
1975	Holt Chas R	Luskey Brothers & Co., Inc.
1970	Vereker Dan I A	General Telephone Co., of California
	La Vaute Leonard W	General Telephone Co., of California
1955	Bourgois John R	The Pacific Telephone and Telegraph Co.

512 35TH ST

<u>Year</u>	<u>Uses</u>	<u>Source</u>
2002	MACKJohn	Haines Company
1950	Ballew Earl E r	The Pacific Telephone and Telegraph Co.

513 35TH ST

<u>Year</u>	<u>Uses</u>	Source
2002	HILLRosemane	Haines Company
1991	La Vaute Leonard	Pacific Bell
1986	La Vaute Leonard	Pacific Bell
1975	La Vaute Leonard	Luskey Brothers & Co., Inc.

<u>Year</u>	<u>Uses</u>	<u>Source</u>
1966	Voorhees Arvin A	Pacific Telephone
	La Vaute Leonard	Pacific Telephone

515 35TH ST

<u>Year</u>	<u>Uses</u>	<u>Source</u>
2002	GROTHUSJP	Haines Company
	DACEYJohn	Haines Company
1986	Grothus Joe	Pacific Bell
	Macpherson Barry L	Pacific Bell
1975	Bauer Edw M	Luskey Brothers & Co., Inc.
1955	Voorhees A A r	The Pacific Telephone and Telegraph Co.
1950	Voorhees A A r	The Pacific Telephone and Telegraph Co.
1946	Voorhees A A r	Southern California Telephone Co.

516 35TH ST

<u>Year</u>	<u>Uses</u>	Source
2002	WALIN Andrw	Haines Company
	i/ EDGARTim L	Haines Company
	HIRSCH Kaslen	Haines Company
1991	Reay Alan	Pacific Bell
	Privratsky Ryan	Pacific Bell
1975	Lantz Richard A	Luskey Brothers & Co., Inc.
	Entec Company	Luskey Brothers & Co., Inc.

517 35TH ST

<u>Year</u>	<u>Uses</u>	<u>Source</u>
2003	RETIREMENT NAVIGATORS	Cole Information Services
2002	HORNALKellee	Haines Company
	ROBINSON Boan	Haines Company
1986	Moncata L	Pacific Bell
1975	Beller Jack	Luskey Brothers & Co., Inc.

519 35TH ST

<u>Year</u>	<u>Uses</u>	Source
2002	9 XXX	Haines Company
1975	Zimmerman Bryce	Luskey Brothers & Co., Inc.
1966	Shain Vala H	Pacific Telephone
	Deitrich G C	Pacific Telephone
1955	Hill Arthur D	The Pacific Telephone and Telegraph Co.
	Deitrich G C	The Pacific Telephone and Telegraph Co.

<u>Year</u> <u>Uses</u> <u>Source</u>

1950 Deitrich G C r The Pacific Telephone and Telegraph Co.

1946 Deitrich G C r Southern California Telephone Co.

521 35TH ST

YearUsesSource1991Choi EunjuPacific Bell

593 35TH ST

<u>Year</u> <u>Uses</u> <u>Source</u>

2002 RASTPeter Haines Company

595 35TH ST

<u>Year</u> <u>Uses</u> <u>Source</u>

2002 WRATEJohn Haines Company

CLUB HOUSE AVE

402 CLUB HOUSE AVE

<u>Year Uses</u> <u>Source</u>

2002 OSMITH uentrn Haines Company

404 CLUB HOUSE AVE

<u>Year</u> <u>Uses</u> <u>Source</u>

2002 OBREWER Robert Haines Company

405 CLUB HOUSE AVE

<u>Year</u> <u>Uses</u> <u>Source</u>

2002 OTO Raasig Haines Company

RASSIGGee Haines Company

407 CLUB HOUSE AVE

<u>Year</u> <u>Uses</u> <u>Source</u>

2002 WILSON Roger F Haines Company

409 CLUB HOUSE AVE

<u>Year</u> <u>Uses</u> <u>Source</u>

2002 XXXX Haines Company

WILSON Roger Haines Company

410 CLUB HOUSE AVE

<u>Year</u> <u>Uses</u> <u>Source</u>

2002 WILLIAMSSteve Haines Company

500 CLUB HOUSE AVE

<u>Year</u> <u>Uses</u> <u>Source</u>

2002 CHAMBERSJulie Haines Company

502 CLUB HOUSE AVE

Year Uses Source

2002 PLANETJames Haines Company

504 CLUB HOUSE AVE

<u>Year</u> <u>Uses</u> <u>Source</u>

2002 WENTZELL Emerson Haines Company

HERON Tom Haines Company

505 CLUB HOUSE AVE

<u>Year</u> <u>Uses</u> <u>Source</u>

2002 CHISHOLMSheila Haines Company

506 CLUB HOUSE AVE

<u>Year</u> <u>Uses</u> <u>Source</u>

2002 OSMITH Douglas Haines Company

507 CLUB HOUSE AVE

Year Uses Source

2002 BROWN Robedt Haines Company

508 CLUB HOUSE AVE

<u>Year</u> <u>Uses</u> <u>Source</u>

2002 SPORTER Kalhy Haines Company

510 CLUB HOUSE AVE

<u>Year</u> <u>Uses</u> <u>Source</u>

2002 NEWPORTLIdo Haines Company

512 CLUB HOUSE AVE

<u>Year</u> <u>Uses</u> <u>Source</u>

2002 SMITH Fredertck Haines Company

514 CLUB HOUSE AVE

<u>Year</u> <u>Uses</u> <u>Source</u>

2002 i THOMAS Cedra Haines Company

NEPPJohn Haines Company

516 CLUB HOUSE AVE

<u>Year</u> <u>Uses</u> <u>Source</u>

2002 Haines Company OMORTELETTERene

522 CLUB HOUSE AVE

<u>Year</u> <u>Uses</u> **Source**

2002 Haines Company it GUICHONJe **JOYCETen** Haines Company

> **KIPPHarold** Haines Company

524 CLUB HOUSE AVE

<u>Year</u> <u>Uses</u> **Source**

2002 Haines Company SKOFFORDKyle

CLUBHOUSE AVE

400 CLUBHOUSE AVE

<u>Year</u>	<u>Uses</u>	<u>Source</u>
2008	SOOTHE	Cole Information Services
	US AUTO SALES	Cole Information Services
1995	Campanile Joseph	Pacific Bell
1991	Eberlin Richard	Pacific Bell
1986	Lapham David M	Pacific Bell
	Atwell V E	Pacific Bell
1975	Greiwe Gary L	Luskey Brothers & Co., Inc.
	Atwell Robt L	Luskey Brothers & Co., Inc.
1950	Greiwe Floyd r	The Pacific Telephone and Telegraph Co.

402 CLUBHOUSE AVE

<u>Year</u>	<u>Uses</u>	Source
1980	Dibbern Werner	Pacific Telephone
	Dibble A W	Pacific Telephone

404 CLUBHOUSE AVE

<u>Year</u>	<u>Uses</u>	<u>Source</u>
1980	Whyte Joe A	Pacific Telephone
1975	Brewer Robt G	Luskey Brothers & Co., Inc.
	Whyte Joe A	Luskey Brothers & Co., Inc.
1966	Brewer Robt G	Pacific Telephone
1946	Mc Elhannon Wm r	Southern California Telephone Co.

Page 63 3742509-6

405 CLUBHOUSE AVE

<u>Year</u>	<u>Uses</u>	Source
1995	Raasig W C	Pacific Bell
1991	Raasig W C	Pacific Bell
1986	Raasig W C	Pacific Bell
1980	Lappham David	Pacific Telephone
	Beasig W C	Pacific Telephone
1966	Kennedy Wm J	Pacific Telephone
1950	Windle Franklin D r	The Pacific Telephone and Telegraph Co.

406 CLUBHOUSE AVE

<u>Year</u>	<u>Uses</u>	Source
1986	Portalski Ron	Pacific Bell
1980	Joyce Glen	Pacific Telephone
1975	West Jeane	Luskey Brothers & Co., Inc.
	Bell D	Luskey Brothers & Co., Inc.
1966	Tijerina Pete	Pacific Telephone
1950	Ehresman Alene Baldwin r	The Pacific Telephone and Telegraph Co.
1946	Arsene photogrphr	Southern California Telephone Co.

407 CLUBHOUSE AVE

<u>Year</u>	<u>Uses</u>	<u>Source</u>
1995	Wilson Roger F	Pacific Bell
1991	Wilson Roger F	Pacific Bell
1980	Wilson Roger F	Pacific Telephone
1975	Newman Ronald	Luskey Brothers & Co., Inc.

408 CLUBHOUSE AVE

<u>Year</u>	<u>Uses</u>	<u>Source</u>
1995	Van Hersett L	Pacific Bell
	Ngo T	Pacific Bell
	Cecil John P	Pacific Bell

409 CLUBHOUSE AVE

<u>Year</u>	<u>Uses</u>	<u>Source</u>
1975	Bell Joe	Luskey Brothers & Co., Inc.
1966	Manyak Dennis	Pacific Telephone
	Radeke H J	Pacific Telephone

410 CLUBHOUSE AVE

<u>Year</u>	<u>Uses</u>	<u>Source</u>
1991	Callahan John Capt	Pacific Bell
1986	Callahan John Capt	Pacific Bell
1980	Callahan John Capt	Pacific Telephone
1975	Callahan John Capt	Luskey Brothers & Co., Inc.
1966	Callahan John Capt	Pacific Telephone
1955	Callahan John Capt r	The Pacific Telephone and Telegraph Co.
1950	Callahan John Capt r	The Pacific Telephone and Telegraph Co.
1946	Callahan J C r	Southern California Telephone Co.

502 CLUBHOUSE AVE

<u>Year</u>	<u>Uses</u>	<u>Source</u>
2013	GONDOLA ADVENTURES	Cole Information Services

504 CLUBHOUSE AVE

<u>Year</u>	<u>Uses</u>	Source
2008	TIA ROSA TAQUERIA	Cole Information Services
1995	Heron Tom	Pacific Bell
1991	Heron Tom	Pacific Bell
1980	Johnson V	Pacific Telephone
1975	McCorkle Geraldine	Luskey Brothers & Co., Inc.
	Sewall M	Luskey Brothers & Co., Inc.
1955	Wentzell E A r	The Pacific Telephone and Telegraph Co.
1950	Wentzell E A r	The Pacific Telephone and Telegraph Co.
1946	Wentzell E A r	Southern California Telephone Co.

505 CLUBHOUSE AVE

<u>Year</u>	<u>Uses</u>	<u>Source</u>
1975	Mac Donald W C	Luskey Brothers & Co., Inc.

506 CLUBHOUSE AVE

<u>Year</u>	<u>Uses</u>	<u>Source</u>
1966	Autery Zella	Pacific Telephone

507 CLUBHOUSE AVE

<u>Year</u>	<u>Uses</u>	<u>Source</u>
1980	Brown Wayne	Pacific Telephone
1950	Nelson Lawrence A r	The Pacific Telephone and Telegraph Co.

508 CLUBHOUSE AVE

<u>Year</u>	<u>Uses</u>	<u>Source</u>
1991	Porter Dave	Pacific Bell
1986	Niles T	Pacific Bell
1980	Gerard Alan	Pacific Telephone
1975	Thompson L P	Luskey Brothers & Co., Inc.

512 CLUBHOUSE AVE

<u>Year</u>	<u>Uses</u>	Source
1975	Odell Charlinda	Luskey Brothers & Co., Inc.
1966	Pace Lillian E Mrs	Pacific Telephone
1950	Pace Lillian E Mrs r	The Pacific Telephone and Telegraph Co.
1946	Frost Jas E r	Southern California Telephone Co.

514 CLUBHOUSE AVE

<u>Year</u>	<u>Uses</u>	<u>Source</u>
2008	JDF INC	Cole Information Services
1995	Shepherd J	Pacific Bell
1986	Chnstman Came	Pacific Bell
	Robles Annette	Pacific Bell
1975	Nelson Jas D	Luskey Brothers & Co., Inc.
1966	Mc Clara Forrest	Pacific Telephone

516 CLUBHOUSE AVE

<u>Year</u>	<u>Uses</u>	Source
2008	GONDOLA ADVENTURES	Cole Information Services
1975	Bennett G	Luskey Brothers & Co., Inc.
1966	Arthur Robt S	Pacific Telephone
1955	Corbin Marie r	The Pacific Telephone and Telegraph Co.
1950	Corbin Marie r	The Pacific Telephone and Telegraph Co.

522 CLUBHOUSE AVE

<u>Year</u>	<u>Uses</u>	Source
1980	Glava Ivan	Pacific Telephone
	i Welch Alleen	Pacific Telephone
	Gordon Alma	Pacific Telephone
1975	Kleckner Anita	Luskey Brothers & Co., Inc.
	Glavadanovic Ivan	Luskey Brothers & Co., Inc.
	Glava Ivan	Luskey Brothers & Co., Inc.
1966	Holt Dorothy A	Pacific Telephone
	Glavadanovic Ivan	Pacific Telephone

<u>Year</u> <u>Uses</u> **Source**

1966 Boyd Edreah D Mrs Pacific Telephone Pacific Telephone Glava Ivan

524 CLUBHOUSE AVE

<u>Year</u> <u>Uses</u> Source 1995 Pacific Bell **Duhamel Michael** Pacific Bell 1986 Smith Harry T Pacific Bell Robertson Lon

1980 Pacific Telephone Gregg Roger

1975 Luskey Brothers & Co., Inc. Ziesing R Paul Luskey Brothers & Co., Inc. Varela Bettie Danielson Lucille Luskey Brothers & Co., Inc.

CLUBHOUSE AVE N

524 CLUBHOUSE AVE N

<u>Year</u> <u>Uses</u> **Source** 1991 Pacific Bell Robertson MA Pacific Bell Robertson Lori

CLUBHOUSE DR

400 CLUBHOUSE DR

<u>Year</u> <u>Uses</u> **Source**

1955 Johnson Paul The Pacific Telephone and Telegraph Co.

402 CLUBHOUSE DR

<u>Year</u> <u>Uses</u> **Source**

1955 Smith DR The Pacific Telephone and Telegraph Co.

404 CLUBHOUSE DR

<u>Uses</u> **Source** <u>Year</u>

1955 The Pacific Telephone and Telegraph Co. Maxwell Harry

406 CLUBHOUSE DR

<u>Year</u> <u>Uses</u> **Source**

1955 The Pacific Telephone and Telegraph Co. Conant Roger C

407 CLUBHOUSE DR

<u>Uses</u> **Source** <u>Year</u>

1955 De Laney Chas A Dr The Pacific Telephone and Telegraph Co.

> Page 67 3742509-6

409 CLUBHOUSE DR

<u>Year</u> <u>Uses</u> <u>Source</u>

1955 Windle Franklin D The Pacific Telephone and Telegraph Co.

507 CLUBHOUSE DR

<u>Year</u> <u>Uses</u> <u>Source</u>

1955 Nelson Lawrence A The Pacific Telephone and Telegraph Co.

508 CLUBHOUSE DR

<u>Year</u> <u>Uses</u> <u>Source</u>

1955 Stein Al The Pacific Telephone and Telegraph Co.

512 CLUBHOUSE DR

<u>Year</u> <u>Uses</u> <u>Source</u>

1955 Pace Lillian E Mrs The Pacific Telephone and Telegraph Co.

522 CLUBHOUSE DR

<u>Year</u> <u>Uses</u> <u>Source</u>

1955 Pulte Adaline The Pacific Telephone and Telegraph Co.

CLUBHOUSE LN

400 CLUBHOUSE LN

<u>Year</u> <u>Uses</u> <u>Source</u>

1970 RYder John General Telephone Co., of California

1966 Hart Albert E Pacific Telephone

402 CLUBHOUSE LN

<u>Year</u> <u>Uses</u> <u>Source</u>

1966 Kowaleski Victor Pacific Telephone

405 CLUBHOUSE LN

<u>Year</u> <u>Uses</u> <u>Source</u>

1970 Kennedy Wm J General Telephone Co., of California

406 CLUBHOUSE LN

<u>Year</u> <u>Uses</u> <u>Source</u>

1970 Waldron Midge General Telephone Co., of California

407 CLUBHOUSE LN

<u>Year</u> <u>Uses</u> <u>Source</u>

1970 Queen Roy L General Telephone Co., of California

409 CLUBHOUSE LN

<u>Year</u> <u>Uses</u> <u>Source</u>

1970 Hitchcock Wm B General Telephone Co., of California

1966 Bradfield Larry G Pacific Telephone

410 CLUBHOUSE LN

<u>Year</u> <u>Uses</u> <u>Source</u>

1970 Callahan John Capt General Telephone Co., of California

505 CLUBHOUSE LN

<u>Year</u> <u>Uses</u> <u>Source</u>

1970 Mac Donald W C s General Telephone Co., of California

507 CLUBHOUSE LN

<u>Year</u> <u>Uses</u> <u>Source</u>

1970 Res General Telephone Co., of California

Larson Curtis C General Telephone Co., of California

1966 Larson Curtis C Pacific Telephone

514 CLUBHOUSE LN

<u>Year</u> <u>Uses</u> <u>Source</u>

1970 Bates Virgil R Jr General Telephone Co., of California

Bates Genevieve General Telephone Co., of California

522 CLUBHOUSE LN

<u>Year</u> <u>Uses</u> <u>Source</u>

1970 Slagle J K General Telephone Co., of California

Single Jas L General Telephone Co., of California

FINLEY

3313 FINLEY

<u>Year</u> <u>Uses</u> <u>Source</u>

1966 Keeler Frank D Pacific Telephone

3401 FINLEY

<u>Year</u> <u>Uses</u> <u>Source</u>

1966 Smith D D Pacific Telephone

3403 FINLEY

<u>Year</u> <u>Uses</u> <u>Source</u>

1966 Mulligan Fred L Pacific Telephone

3409 FINLEY

<u>Year</u> <u>Uses</u> <u>Source</u>

1966 Forsberg Yolanda Pacific Telephone
Howard Chas R Pacific Telephone
HOWARD CHAS R senl contr Pacific Telephone

3411 FINLEY

<u>Year</u> <u>Uses</u> <u>Source</u>

1966 Chalmers Douglas Pacific Telephone

3413 FINLEY

<u>Year</u> <u>Uses</u> <u>Source</u>

1966 Pomeroy Van S Pacific Telephone

3503 FINLEY

<u>Year</u> <u>Uses</u> <u>Source</u>

1966 Bruner Kenneth A Pacific Telephone

FINLEY AVE

3311 FINLEY AVE

<u>Year</u>	<u>Uses</u>	Source
1991	Miller K	Pacific Bell
1986	Miller K	Pacific Bell
1955	Cornecl L V	The Pacific Telephone and Telegraph Co.

3313 FINLEY AVE

<u>Year</u>	<u>Uses</u>	Source
1986	Keeler Frank D	Pacific Bell
1975	Keeler Frank D	Luskey Brothers & Co., Inc.
1970	Keeler Frank D	General Telephone Co., of California
1955	Keeler Frank D	The Pacific Telephone and Telegraph Co.
1950	Keeler Frank D r	The Pacific Telephone and Telegraph Co.

3401 FINLEY AVE

<u>Year</u>	<u>Uses</u>	Source
2002	WIEBORT Robert	Haines Company
1995	Rovsek David	Pacific Bell
1991	Rovsek David B	Pacific Bell
1986	Lull RJ	Pacific Bell
1975	Lull Raymond	Luskey Brothers & Co., Inc.

Year	Uses	Source
<u>rear</u>	<u>USES</u>	Source
1970	Ryffel C F	General Telephone Co., of California
1955	Smith D D r	The Pacific Telephone and Telegraph Co.
1950	Smith D D r	The Pacific Telephone and Telegraph Co.
1946	Smith D D r	Southern California Telephone Co.

3403 FINLEY AVE

<u>Year</u>	<u>Uses</u>	<u>Source</u>
2002	i VOORHEESPhII	Haines Company
	HUGHESLaw Oon	Haines Company
1986	Kagay Michael E	Pacific Bell
1980	Parker Chas	Pacific Telephone
	Perkins Ronald	Pacific Telephone
1975	McDonald J	Luskey Brothers & Co., Inc.
	Kaye H	Luskey Brothers & Co., Inc.
	Wahner Caroline Hassard	Luskey Brothers & Co., Inc.
	Flynn John A Cdr USCG Ret	Luskey Brothers & Co., Inc.
1970	Wahner Caroline Hassard	General Telephone Co., of California
1955	Shain Vala	The Pacific Telephone and Telegraph Co.
	Weidman Pearl J	The Pacific Telephone and Telegraph Co.
1950	Eichler A L r	The Pacific Telephone and Telegraph Co.
1946	Herr Ralph B r	Southern California Telephone Co.

3405 FINLEY AVE

<u>Year</u>	<u>Uses</u>	Source
2003	AMERICAN VENDING CO	Cole Information Services
2002	GRIEGORIANRandall	Haines Company
	LEWIS Raymond V	Haines Company
1995	Lewis Raymond V	Pacific Bell
1991	Lewis Raymond V	Pacific Bell
1986	Lewis Raymond V	Pacific Bell
1980	Lew Js Raymond V	Pacific Telephone
1975	Lewis Raymond V	Luskey Brothers & Co., Inc.
1970	Lewis Raymond V	General Telephone Co., of California
1946	Pellkofer Frank r	Southern California Telephone Co.

3407 FINLEY AVE

<u>Year</u>	<u>Uses</u>	Source
2002	MICKOOLCiaord	Haines Company
1975	Lindquist C	Luskey Brothers & Co., Inc.

3409 FINLEY AVE

<u>Year</u>	<u>Uses</u>	<u>Source</u>
2002	GLAS 1 ER Richard	Haines Company
1980	Eilert B	Pacific Telephone
1975	Glasier Richard L	Luskey Brothers & Co., Inc.
1970	Glasier Judith A	General Telephone Co., of California
	Glasier Richard L	General Telephone Co., of California
1955	Naylor H W	The Pacific Telephone and Telegraph Co.
1946	Knowlton C A r	Southern California Telephone Co.

3411 FINLEY AVE

<u>Year</u>	<u>Uses</u>	<u>Source</u>
2002	WINTERWiliam	Haines Company
1970	Chalmers Douglas	General Telephone Co., of California
1955	Matthews A	The Pacific Telephone and Telegraph Co.
1950	Hutcheson John E r	The Pacific Telephone and Telegraph Co.

3413 FINLEY AVE

<u>Year</u>	<u>Uses</u>	Source
2002	POMEROYVan S	Haines Company
1991	Pomeroy Van S	Pacific Bell
1986	Pomeroy Van S	Pacific Bell
1975	Pomeroy Van S	Luskey Brothers & Co., Inc.
1970	Pomeroy Van S	General Telephone Co., of California
1955	Pomeroy Van S	The Pacific Telephone and Telegraph Co.

3501 FINLEY AVE

<u>Year</u>	<u>Uses</u>	Source
2002	CAMPBELL Da M	Haines Company
1970	Stonaker Roy A	General Telephone Co., of California
1955	Cullen Wm C	The Pacific Telephone and Telegraph Co.
	Cullen Gerry	The Pacific Telephone and Telegraph Co.
1950	Sinzinger Elmer J r	The Pacific Telephone and Telegraph Co.

3503 FINLEY AVE

<u>Year</u>	<u>Uses</u>	<u>Source</u>
2002	0 B 0 UNER Kennelh	Haines Company
1970	Bruner Kenneth A	General Telephone Co., of California

3505 FINLEY AVE

<u>Year</u> <u>Uses</u> <u>Source</u>

2008 SANA BEAUTY Cole Information Services

LAKE ST

3203 LAKE ST

YearUsesSource1986Deboisblanc ChasPacific Bell

3211 LAKE ST

YearUsesSource1986Evans WalterPacific Bell

LIDO

3434 LIDO

<u>Year</u> <u>Uses</u> <u>Source</u>

1980 do Villae Parking Pacific Telephone

LIDO NEWPORT BEACH

3475 LIDO NEWPORT BEACH

<u>Year</u> <u>Uses</u> <u>Source</u>

1975 Statements Other Departments @Newport Luskey Brothers & Co., Inc.

Beach@

MALAGA

500 MALAGA

<u>Year</u>	<u>Uses</u>	<u>Source</u>
1955	Oblatt Julius archt	The Pacific Telephone and Telegraph Co.
	Mason John S intr decrtr	The Pacific Telephone and Telegraph Co.
	Malaga Imports	The Pacific Telephone and Telegraph Co.
	La Reine	The Pacific Telephone and Telegraph Co.
	Daniel Lorraine La Reine	The Pacific Telephone and Telegraph Co.
	Creighton Don Malaga Imports	The Pacific Telephone and Telegraph Co.
	Card Construction Co Inc	The Pacific Telephone and Telegraph Co.
	Berlu Water Co	The Pacific Telephone and Telegraph Co.
	Sun Investment Co	The Pacific Telephone and Telegraph Co.

502 MALAGA

<u>Year</u> <u>Uses</u> <u>Source</u>

1955 Tohill G E Dr phy & sur The Pacific Telephone and Telegraph Co.

Boyd Edw A Dr orthdntst The Pacific Telephone and Telegraph Co.

Willis H B K phys & surg The Pacific Telephone and Telegraph Co.

MARCUS

3311 MARCUS

YearUsesSource1995Pierce Claudius BPacific Bell

MARCUS AVE

3202 MARCUS AVE

<u>Year</u> <u>Uses</u> <u>Source</u>

1966 Anderson T F Andy Pacific Telephone

3204 MARCUS AVE

<u>Year</u> <u>Uses</u> <u>Source</u>

1966 Speaks David D Jr Pacific Telephone

3206 MARCUS AVE

<u>Year</u>	<u>Uses</u>	<u>Source</u>
1995	Bancroft Homer & Jean	Pacific Bell
1991	Bancroft Homer & Jean	Pacific Bell
1980	Bancroft Homer & Jean	Pacific Telephone
1975	Page Mary Stuart	Luskey Brothers & Co., Inc.
1966	Stewart Marty	Pacific Telephone
	Disano Gino	Pacific Telephone

3208 MARCUS AVE

<u>Year</u>	<u>Uses</u>	Source
2013	PARAGON MOTOR YACHTS	Cole Information Services
2003	PENINSULA PROPERTIES	Cole Information Services
1991	Miller Jeffrey Allen	Pacific Bell
	Mc Crary Bill	Pacific Bell
	Johnson John	Pacific Bell
1986	Mc Crary Bill	Pacific Bell
	Johnson John	Pacific Bell
1975	Taylor Steve	Luskey Brothers & Co., Inc.

<u>Year</u>	<u>Uses</u>	<u>Source</u>
1975	Morgan Jas	Luskey Brothers & Co., Inc.
	Harris Nick	Luskey Brothers & Co., Inc.
	Buck Ken J	Luskey Brothers & Co., Inc.
1970	Hoffman Lydia J	General Telephone Co., of California

3210 MARCUS AVE

<u>Year</u>	<u>Uses</u>	Source
2008	OSCODA PLASTICS INC	Cole Information Services
1991	Garrison Claude	Pacific Bell
1986	Gainer Rod	Pacific Bell
	Moore M	Pacific Bell
1980	Jones Jerry	Pacific Telephone
	Ray Dan I R & Lisbeth	Pacific Telephone
1975	Purvin M J	Luskey Brothers & Co., Inc.
1950	Lowery Clifford E r	The Pacific Telephone and Telegraph Co.
	Swanson Eltha L r	The Pacific Telephone and Telegraph Co.
	Swanson Gene r	The Pacific Telephone and Telegraph Co.
1946	Collier Frances r	Southern California Telephone Co.
	Howard Eltha L r	Southern California Telephone Co.

3212 MARCUS AVE

<u>Year</u>	<u>Uses</u>	<u>Source</u>
1991	Gunderson Bill	Pacific Bell
1980	Pursell Jack & Donna	Pacific Telephone
1975	Thomas Ted	Luskey Brothers & Co., Inc.
	Thomas Helen	Luskey Brothers & Co., Inc.
1970	Thomas Ted	General Telephone Co., of California
1966	Thomas Ted	Pacific Telephone
	Pursell John P Dr	Pacific Telephone

3300 MARCUS AVE

<u>Year</u>	<u>Uses</u>	<u>Source</u>
2008	GOOD IMPRESSIONS	Cole Information Services
1995	Baird K	Pacific Bell
1991	Baird K	Pacific Bell
1986	Baird Rodger B	Pacific Bell
1980	E Sird Rodger B	Pacific Telephone
1975	Baird Rodger B	Luskey Brothers & Co., Inc.
1970	Olsen Nancy H	General Telephone Co., of California

3302 MARCUS AVE

<u>Year</u>	<u>Uses</u>	<u>Source</u>
1995	Latker Robert	Pacific Bell
1980	White R Timothy	Pacific Telephone
	il Jack	Pacific Telephone
1975	Barnes John W	Luskey Brothers & Co., Inc.
1970	Johnson Leroy K	General Telephone Co., of California
1966	Reynolds Ernie J	Pacific Telephone

3304 MARCUS AVE

<u>Year</u>	<u>Uses</u>	<u>Source</u>
1980	Woodworlh Fred L	Pacific Telephone
1975	Jain Anil	Luskey Brothers & Co., Inc.
	Roger Jack	Luskey Brothers & Co., Inc.
1970	Polley Donald	General Telephone Co., of California
1966	Piper Kathy	Pacific Telephone
	Raabe Carole Jan	Pacific Telephone
1950	Graham H S r	The Pacific Telephone and Telegraph Co.

3306 MARCUS AVE

<u>Year</u>	<u>Uses</u>	<u>Source</u>
1995	Mather Jack E	Pacific Bell
1991	Mather Jack E	Pacific Bell
1986	Mather Jack E	Pacific Bell
1980	Mather Jack E	Pacific Telephone
1975	Mather Jack E	Luskey Brothers & Co., Inc.
1970	Brown Alicia	General Telephone Co., of California
	Brown Earl R	General Telephone Co., of California
1966	Spady Robt A	Pacific Telephone

3308 MARCUS AVE

<u>Year</u>	<u>Uses</u>	<u>Source</u>
1995	Starr Joe L	Pacific Bell
	Cannon JD	Pacific Bell
1991	Starr Joe L	Pacific Bell
1986	Starr Joe L	Pacific Bell
1980	Cannon J D	Pacific Telephone
	Starr Joe L	Pacific Telephone
1975	Starr Joe L	Luskey Brothers & Co., Inc.
1970	ZStarr Joe L	General Telephone Co., of California

<u>Year</u>	<u>Uses</u>	Source
1970	Starr Jas W Dr	General Telephone Co., of California
1966	Hedlund Phil L	Pacific Telephone
	Starr Evelyn	Pacific Telephone
	Starr Joe L	Pacific Telephone

3309 MARCUS AVE

<u>Year</u>	<u>Uses</u>	<u>Source</u>
1991	Barnes Luther	Pacific Bell
	Barnes M	Pacific Bell
1986	Barnes Luther	Pacific Bell
1980	Barnes Luther	Pacific Telephone
1975	Barnes Luther	Luskey Brothers & Co., Inc.
1970	Barnes Luther	General Telephone Co., of California
1966	Barnes Luther	Pacific Telephone

3310 MARCUS AVE

<u>Year</u>	<u>Uses</u>	<u>Source</u>
1991	Linton Geo F	Pacific Bell
	Anderson AG @Huntington Beach@	Pacific Bell
	Anderson A E	Pacific Bell
1986	Linton Geo F	Pacific Bell
	Anderson A E	Pacific Bell
1980	Anderson A E	Pacific Telephone
	Untn Geo F	Pacific Telephone
1975	Linton Geo F	Luskey Brothers & Co., Inc.
1970	Linton Geo F	General Telephone Co., of California
1966	Linton Geo F	Pacific Telephone

3311 MARCUS AVE

<u>Year</u>	<u>Uses</u>	Source
1995	Pierce Claudius B	Pacific Bell
1991	Pierea Claudius B	Pacific Bell
1986	Pierce Claudius B	Pacific Bell
1980	Pierce Claudius B	Pacific Telephone
1975	Pierce Claudius B	Luskey Brothers & Co., Inc.
1966	Bathurst Phyllis	Pacific Telephone

3312 MARCUS AVE

<u>Year</u>	<u>Uses</u>	<u>Source</u>
1980	Rose Leonard J	Pacific Telephone

<u>Year</u>	<u>Uses</u>	Source
1975	Rose Leonard J	Luskey Brothers & Co., Inc.
1966	Ward W M	Pacific Telephone
1946	West John W r	Southern California Telephone Co.

3400 MARCUS AVE

<u>Year</u>	<u>Uses</u>	Source
1995	Kersten LM	Pacific Bell
1991	Su Hivan Michael	Pacific Bell
	Gorchinsky Linda	Pacific Bell
1986	Raff Doug	Pacific Bell
1980	Heckenlaible Chas J	Pacific Telephone
1975	Miller J G	Luskey Brothers & Co., Inc.
1970	Mac Connell J G	General Telephone Co., of California
	Grange W T	General Telephone Co., of California
1966	Mac Connell J G	Pacific Telephone
	Grange W T	Pacific Telephone

3402 MARCUS AVE

<u>Year</u>	<u>Uses</u>	Source
1986	Leal John Jr	Pacific Bell
1975	Sanborn Martin	Luskey Brothers & Co., Inc.
1966	Jewell Wm H	Pacific Telephone

3404 MARCUS AVE

<u>Year</u>	<u>Uses</u>	Source
1980	Barrett Bradford	Pacific Telephone
	Barrett Bradford H	Pacific Telephone
1975	Parr Michael F	Luskey Brothers & Co., Inc.
	Zech Eugene V	Luskey Brothers & Co., Inc.
	Zech Walter R	Luskey Brothers & Co., Inc.
1970	Massachusetts Mutual Life Ins Co	General Telephone Co., of California
	Van Brunt H R	General Telephone Co., of California
	Van Brunt H R Massachusetts Mutual Life Ins Co	General Telephone Co., of California
1966	Van Brunt H R	Pacific Telephone
	Massachusetts Mutual Life Ins Co	Pacific Telephone
	Van Brunt H R Massachusetts Mutual Life Ins Co	Pacific Telephone

3406 MARCUS AVE

<u>)</u>	<u> Year</u>	<u>Uses</u>	Source
1	986	Bosley Marion	Pacific Bell
		Solomon Della K	Pacific Bell
1	980	Bosly Marion	Pacific Telephone
		Soomon Delia K	Pacific Telephone
1	975	Solomon Della K	Luskey Brothers & Co., Inc.
		Williams Ruby	Luskey Brothers & Co., Inc.
1	970	Solomon Delia K	General Telephone Co., of California
1	966	Demond Elaine	Pacific Telephone
		Solomon Della K	Pacific Telephone
1	950	Stafford Sam r	The Pacific Telephone and Telegraph Co.

3408 MARCUS AVE

<u>Year</u>	<u>Uses</u>	<u>Source</u>
1980	Ambrose Frank S	Pacific Telephone
1975	Ambrose Frank S	Luskey Brothers & Co., Inc.
1970	Ambrose Frank S	General Telephone Co., of California

3410 MARCUS AVE

<u>Year</u>	<u>Uses</u>	Source
1995	Jacobs John W& Carol	Pacific Bell
1991	Jacobs John W & Carol	Pacific Bell
1980	Wertz Russell	Pacific Telephone
	Ruben Alan J	Pacific Telephone
	Whippo Dave	Pacific Telephone
1975	Farrar Cheryl	Luskey Brothers & Co., Inc.
	Kutschka John T	Luskey Brothers & Co., Inc.
1970	Mader Wm E	General Telephone Co., of California
1966	Mader Wm E	Pacific Telephone
1955	Clason R A r	The Pacific Telephone and Telegraph Co.
1950	Clason R A r	The Pacific Telephone and Telegraph Co.

3412 MARCUS AVE

<u>Year</u>	<u>Uses</u>	<u>Source</u>
1980	Rosmarin K L	Pacific Telephone
1975	Johnson David	Luskey Brothers & Co., Inc.
	Whelan John	Luskey Brothers & Co., Inc.
1970	Watson Douglas L	General Telephone Co., of California
1966	Allan Harold P	Pacific Telephone

<u>Year</u>	<u>Uses</u>	<u>Source</u>
1966	Doran Jeanne	Pacific Telephone
1950	Pletcher H L r	The Pacific Telephone and Telegraph Co.
1946	Bates Geo L r	Southern California Telephone Co.

3500 MARCUS AVE

<u>Year</u>	<u>Uses</u>	Source
1995	Imoto Katsumi	Pacific Bell
	Imoto Man	Pacific Bell
1980	Be Wm F	Pacific Telephone
1975	Bell Wm F	Luskey Brothers & Co., Inc.
1970	Bell Wm F	General Telephone Co., of California
1966	Bell Wm F	Pacific Telephone

3501 MARCUS AVE

<u>Year</u>	<u>Uses</u>	Source
1991	Nutt Richard	Pacific Bell
	Schenck Douglas	Pacific Bell
1986	Jones Patrick	Pacific Bell
	Brunet Mike T	Pacific Bell
	Kobayashi Don	Pacific Bell
1980	I Brunet Jeanette	Pacific Telephone
	Eliott Cathy	Pacific Telephone
1975	Brunet Jeanette	Luskey Brothers & Co., Inc.
	Miller Michael R	Luskey Brothers & Co., Inc.
	Miller Rosemary	Luskey Brothers & Co., Inc.

3502 MARCUS AVE

<u>Year</u>	<u>Uses</u>	<u>Source</u>
1995	Flanders Norton B	Pacific Bell
1991	Flanders Norton B	Pacific Bell
1986	Flanders Norton B	Pacific Bell
1980	Flanders Norton B	Pacific Telephone
1975	Eisenberg B R	Luskey Brothers & Co., Inc.
	Flanders Norton B	Luskey Brothers & Co., Inc.
1970	Culver A B	General Telephone Co., of California
1966	Culver A B	Pacific Telephone
1946	Francque Barney r	Southern California Telephone Co.

3504 MARCUS AVE

<u>Year</u>	<u>Uses</u>	Source
1986	Rhinesmith John W	Pacific Bell
1980	enish John W	Pacific Telephone
1975	Miscione Eugene	Luskey Brothers & Co., Inc.
1966	Barnes Herman E	Pacific Telephone
1950	Stephens Fred J r	The Pacific Telephone and Telegraph Co.
1946	Melford Sam V r	Southern California Telephone Co.

3505 MARCUS AVE

<u>Year</u>	<u>Uses</u>	<u>Source</u>
1995	Givens Bettie J	Pacific Bell
1986	Givens IJ	Pacific Bell
1975	Kirbo Rick	Luskey Brothers & Co., Inc.
1966	Guy Chuck	Pacific Telephone

MARCUS AVE E

3412 MARCUS AVE E

<u>Year</u>	<u>Uses</u>	<u>Source</u>
1970	Pickens Michael	General Telephone Co., of California

N NEWPORT BLVD

3107 N NEWPORT BLVD

<u>Year</u>	<u>Uses</u>	<u>Source</u>
1991	Newport Beach	Pacific Bell

3110 N NEWPORT BLVD

<u>Year</u>	<u>Uses</u>	<u>Source</u>
1995	DPs Pub & Grill	Pacific Bell
1986	Boozy Rouge Cafe	Pacific Bell

3115 N NEWPORT BLVD

<u>Year</u>	<u>Uses</u>	<u>Source</u>
1991	TIDE OFFICE SUPPLY INC	Pacific Bell

3116 N NEWPORT BLVD

<u>Year</u>	<u>Uses</u>	<u>Source</u>
1991	HAROLD WILLIAM JEWELERS	Pacific Bell
	Jewelers William Harold	Pacific Bell

<u>Year</u> <u>Uses</u> **Source**

1980 Pacific Telephone DAVIDS ON RE ALTY IN C ri est

3121 N NEWPORT BLVD

<u>Year</u> Uses **Source** 1991 Traditional Fine Arts Pacific Bell

3201 N NEWPORT BLVD

Year Uses Source

1980 Pacific Telephone From Buena Park Telephones Call

Pacific Telephone Head Ofc Wilshire At Grand @Los

Angeles@

Newport Beach Ofc Pacific Telephone

3295 N NEWPORT BLVD

<u>Year</u> <u>Uses</u> **Source**

1970 General Telephone Co., of California White Horse Inn The

3300 N NEWPORT BLVD

<u>Year</u> **Uses Source**

1980 Pacific Telephone CITY HALL

> Pacific Telephone **Directors Office** Grading Pacific Telephone Pacific Telephone **Permits** Pacific Telephone Plan Check Pacific Telephone CITY ATTORN E Y CITY CLE RK Pacific Telephone

> Pacific Telephone CITYMAN AGE R Pacific Telephone Inspection Information & Requests

1970 General Telephone Co., of California Newport Beach City of Look Under

Newport Harbor or Corona Del Mar

CHAMBER OF COMMERCE

General Telephone Co., of California PERSONNEL OFFICE General Telephone Co., of California Newport Mesa Unified School District

WATER & SEWER DIVISION

3305 N NEWPORT BLVD

Source <u>Year</u> <u>Uses</u> 1986 Pacific Bell Hair West Haircutters

3333 N NEWPORT BLVD

<u>Year</u> <u>Uses</u> Source 1991 Lido Surf & Skate Co Pacific Bell

Page 82 3742509-6

<u>Year</u>	<u>Uses</u>	<u>Source</u>
1986	Lido Surfboards	Pacific Bell

3337 N NEWPORT BLVD

<u>Year</u>	<u>Uses</u>	<u>Source</u>
1991	Ms Liberty Nails	Pacific Bell

3341 N NEWPORT BLVD

<u>Year</u>	<u>Uses</u>	<u>Source</u>
1991	Kim Songs Alterations	Pacific Bell

3345 N NEWPORT BLVD

<u>Year</u>	<u>Uses</u>	<u>Source</u>
1991	Real Estate Services Ofc	Pacific Bell
	Basic Skates	Pacific Bell
	Circuit PlusInc	Pacific Bell
	DESIGN CONCEPTS BY VINCE BARTOLONE & ASSOCIATES	Pacific Bell
	Fiduciary Tax Service	Pacific Bell
	Jeong Edward Associates	Pacific Bell
	Sussman Mitchell Reed Atty At Law	Pacific Bell
	Sussman P @Cypress@	Pacific Bell
	Trojan Sports Capital Management inc	Pacific Bell
	Trojan Tom	Pacific Bell
	Ttojllo Oliva	Pacific Bell
	Wheeler W David atty	Pacific Bell
	Woollett D Travis	Pacific Bell
1986	Don Quixote Travel	Pacific Bell
	Garrett Vita A Real Estate & Tax Preparation	Pacific Bell
1980	0 Evans S D Co	Pacific Telephone
	Fiduciary Tax Serv Ice	Pacific Telephone
	Knutson Carl E Jr atty	Pacific Telephone
1970	Warmington & Burgess Casualty Ins	General Telephone Co., of California

3409 N NEWPORT BLVD

<u>Year</u>	<u>Uses</u>	<u>Source</u>
1991	Dazzlers Salon Inc	Pacific Bell
1986	Dazzlers Salon Inc	Pacific Bell
1980	Riviera Facial Salons	Pacific Telephone

3411 N NEWPORT BLVD

YearUsesSource1991Mithrush BoutiquePacific Bell

3413 N NEWPORT BLVD

YearUsesSource1991Nail BoutikPacific Bell

3419 N NEWPORT BLVD

<u>Year</u> <u>Uses</u> <u>Source</u>

1955 Lidos Salon of Beauty The Pacific Telephone and Telegraph Co.

3421 N NEWPORT BLVD

YearUsesSource1991Newport Beach
Newport BeachPacific Bell1986Newport BeachPacific Bell

3586 N NEWPORT BLVD

<u>Year</u> <u>Uses</u> <u>Source</u>

1980 Jiffy Service Stations Pacific TelephoneJiffy Print Pacific Telephone

<u>NEWPORT</u>

3018 NEWPORT

YearUsesSource1995Yates CharlesPacific Bell

3089 NEWPORT

<u>Year</u> <u>Uses</u> <u>Source</u>

2002 KASPEROWICZPa UI Haines Company

3100 NEWPORT

<u>Year</u> <u>Uses</u> <u>Source</u>

2002 XXXX Haines Company1995 Shandel Greg Pacific Bell

3110 NEWPORT

<u>Year</u> <u>Uses</u> <u>Source</u>

2002 SHRIVASTAVASan lay Haines Company SCHULMANMamne Haines Company

<u>Year</u>	<u>Uses</u>	<u>Source</u>
2002	SNYDERBre 9 A	Haines Company
	PRENDERGAST Ryann A	Haines Company
	PINKOWSKILech	Haines Company
	MENAROJohn	Haines Company
	DASAR	Haines Company
	CARLSONSharon	Haines Company
	8 APARTMENTS CARLSONSharon	Haines Company
1995	Yoshimura Yuklnorl	Pacific Bell
	Royer Kit	Pacific Bell
	Nasser Tad	Pacific Bell
	Morrison Norah M	Pacific Bell
	Kubit David	Pacific Bell
	Imhoff Wm E	Pacific Bell
	Alsafadi Fathi	Pacific Bell
	Deutch James	Pacific Bell
	Farah David	Pacific Bell

3150 NEWPORT

<u>Year</u>	<u>Uses</u>	Source
2002	GRIBBLESuzanoe	Haines Company
1995	Norris Guy	Pacific Bell

3160 NEWPORT

<u>Year</u>	<u>Uses</u>	<u>Source</u>
2002	XXXX	Haines Company
1995	Werksman Betty Teller MD	Pacific Bell
	Werksman Gerald & Betty T	Pacific Bell

3170 NEWPORT

<u>Year</u>	<u>Uses</u>	<u>Source</u>
2002	XXXX	Haines Company

3180 NEWPORT

<u>Year</u>	<u>Uses</u>	<u>Source</u>
2002	ROSENBERG Rrchard	Haines Company

3200 NEWPORT

<u>Year</u>	<u>Uses</u>	<u>Source</u>
2002	HANSEN Ric	Haines Company
1995	Hansen Richard D	Pacific Bell

3210 NEWPORT

<u>Year</u> <u>Uses</u> <u>Source</u>

2002 XXXX Haines Company

3218 NEWPORT

<u>Year</u> <u>Uses</u> <u>Source</u>

2002 XXXX Haines Company

3220 NEWPORT

<u>Year</u> <u>Uses</u> <u>Source</u>

2002 XXXi X Haines Company

3300 NEWPORT

<u>Year</u> <u>Uses</u> <u>Source</u>

1995 FOR DEPTS NOT LISTED BELOW Pacific Bell

Emergency Calls See Inside Front Cover Or Page 1 A Business Calls See Name Of

City CITY DEPTS

FOR DEPTS NOT LISTED BELOW Pacific Bell

Emergency Calls See Inside Front Cover

Or Page 1 A Business Calls See Name Of

City CITY DEPTS

3350 NEWPORT

<u>Year</u> <u>Uses</u> <u>Source</u>

2002 BOLLMANNDan OC Haines Company

SNYDERPaul Haines Company

WHITE Alan I Haines Company

1995 Hort Bryan Pacific Bell

NEWPORT AVE

3400 NEWPORT AVE

<u>Year</u> <u>Uses</u> <u>Source</u>

1980 Grossriian Franklin B Mb Pacific Telephone

3421 NEWPORT AVE

<u>Year</u> <u>Uses</u> <u>Source</u>

1995 Baskin Robbins Ice Cream Stores Pacific Bell

Newport Beach Pacific Bell

NEWPORT BLVD

3000 NEWPORT BLVD

<u>Year</u>	<u>Uses</u>	<u>Source</u>
2013	AMERICAN INSTITUTE OF ARCHITECTS	Cole Information Services
2008	AMERICAN INSTITUTE OF ARCHITECTS	Cole Information Services
	AIA ORANGE COUNTY	Cole Information Services
2003	AMERICAN INSTITUTE OF ARCHTCT	Cole Information Services

newport blvd

3000 newport blvd

<u>Year</u>	<u>Uses</u>	Source
1995	Felheim Frank R	Pacific Bell
	Lyons Dee	Pacific Bell
	Flanigan Edward	Pacific Bell
	GERMAN AUTOS	Pacific Bell
1986	GE RMAN AUTOS	Pacific Bell
1980	GRAMAN AIJT S	Pacific Telephone
1975	GERMAN AUTOS	Luskey Brothers & Co., Inc.

3001 newport blvd

<u>Year</u>	<u>Uses</u>	<u>Source</u>
1975	Perlin Richard L Service Station	Luskey Brothers & Co., Inc.
1950	Munro Motors	The Pacific Telephone and Telegraph Co.
	Smittys Garage	The Pacific Telephone and Telegraph Co.

NEWPORT BLVD

3012 NEWPORT BLVD

<u>Year</u>	<u>Uses</u>	<u>Source</u>
2013	MAMA DS ITALY KITCHEN	Cole Information Services
2008	MAMA DS ITALY KITCHEN	Cole Information Services

3016 NEWPORT BLVD

<u>Year</u>	<u>Uses</u>	<u>Source</u>
1950	Blodgett Harry L atty	The Pacific Telephone and Telegraph Co.
	Bassett G W rl est	The Pacific Telephone and Telegraph Co.
	Linnell Frank M Blodgett Harry L atty	The Pacific Telephone and Telegraph Co.

3018 NEWPORT BLVD

<u>Year</u>	<u>Uses</u>	<u>Source</u>
1966	LA PETITE COIFFURES	Pacific Telephone
1950	Ofc	The Pacific Telephone and Telegraph Co.

3020 NEWPORT BLVD

<u>Year</u>	<u>Uses</u>	<u>Source</u>
2013	BARRY JOHN & ASSOCIATES	Cole Information Services
	BALBOA NEWPORT REALTY	Cole Information Services
2008	BARRY JOHN & ASSOCIATES	Cole Information Services
	J B A MANAGEMENT ENGINEERS INC	Cole Information Services
2003	JOHN BARRY & ASSOCS	Cole Information Services
1986	Barry Bob	Pacific Bell
	Barry John & Associates mngmnt engnrng	Pacific Bell
1975	Ofc	Luskey Brothers & Co., Inc.

3090 NEWPORT BLVD

<u>Year</u>	<u>Uses</u>	Source
1950	House of Future uphlstry	The Pacific Telephone and Telegraph Co.

3100 NEWPORT BLVD

<u>Year</u>	<u>Uses</u>	<u>Source</u>
2003	TRIAD USA	Cole Information Services

3101 NEWPORT BLVD

<u>Year</u>	<u>Uses</u>	Source
2013	CHIPOTLE MEXICAN GRILL	Cole Information Services
2008	CARLS JR	Cole Information Services
	CARL KARCHER ENTERPRISES INC	Cole Information Services
2003	CARLS JR RESTAURANTS	Cole Information Services
2002	CARLSJR	Haines Company
	RESTAURANT	Haines Company
1986	Newport Beach	Pacific Bell
1980	Newport Beach	Pacific Telephone
1975	Newport Beach	Luskey Brothers & Co., Inc.
1966	Flying Butler The restrnt	Pacific Telephone

3104 NEWPORT BLVD

<u>Year</u>	<u>Uses</u>	<u>Source</u>
1966	Newport Builders Supply Co	Pacific Telephone
1955	Isbell L L Newport Bldrs Supply Co	The Pacific Telephone and Telegraph Co.

<u>Year</u>	<u>Uses</u>	<u>Source</u>
1955	Newport Bldrs Supply Co	The Pacific Telephone and Telegraph Co.
1950	Isbell L L Newport Bldrs Supply Co	The Pacific Telephone and Telegraph Co.
	Newport Bldrs Supply Co	The Pacific Telephone and Telegraph Co.

3107 NEWPORT BLVD

<u>Year</u>	<u>Uses</u>	Source
2013	CROW BURGER KITCHEN	Cole Information Services
2008	SMILE FOODS INC	Cole Information Services
	KFC	Cole Information Services
	PHANUCHARAS NOI	Cole Information Services
	KFC NEWPORT BEACH	Cole Information Services
2003	KFC	Cole Information Services
1986	Newport Beach	Pacific Bell
1966	Newport Beach	Pacific Telephone
	Cy Larcoms Barber Shop	Pacific Telephone

3109 NEWPORT BLVD

<u>Year</u>	<u>Uses</u>	<u>Source</u>
2013	WHIMSICAL ITALIAN GELATO	Cole Information Services
1966	WILLIAMSON GEO REALTOR	Pacific Telephone

3110 NEWPORT BLVD

<u>Year</u>	<u>Uses</u>	Source
2013	RUDYS PUB & GRILL	Cole Information Services
	TC HOLDINGS	Cole Information Services
2008	RUDYS PUB & GRILL	Cole Information Services
	KAMINSKICO INC	Cole Information Services
	SPERRY VAN NESS	Cole Information Services
	RYANS PIZZA	Cole Information Services
	TC HOLDINGS	Cole Information Services
2003	RUDYS PUB & GRILL	Cole Information Services
2002	RUDYSPUBIGRILL	Haines Company
1991	Boozy Rouge Cafe	Pacific Bell
	Bopf BS	Pacific Bell
1975	Newport Beach	Luskey Brothers & Co., Inc.

3112 NEWPORT BLVD

<u>Year</u>	<u>Uses</u>	<u>Source</u>
2013	HO SUM BISTRO	Cole Information Services
2008	HO SUM BISTRO	Cole Information Services

<u>Year</u>	<u>Uses</u>	Source
2003	HO SUM BISTRO	Cole Information Services
2002	MAH Rob 9r	Haines Company
	HOSUM B	Haines Company
1995	Ho Sum Bistro	Pacific Bell
1975	ZINOS PIZZA	Luskey Brothers & Co., Inc.
1955	Greenleaf Roy Jr & Associates genl contr	The Pacific Telephone and Telegraph Co.
1950	Greenleaf Roy Jr & Associates rltrs	The Pacific Telephone and Telegraph Co.
	Greenleaf Roy Jr & Associates genl contr	The Pacific Telephone and Telegraph Co.

3113 NEWPORT BLVD

<u>Year</u>	<u>Uses</u>	<u>Source</u>
1955	Newport Beach Ofc	The Pacific Telephone and Telegraph Co.
1950	Newport Beach Ofc	The Pacific Telephone and Telegraph Co.

3115 NEWPORT BLVD

<u>Year</u>	<u>Uses</u>	<u>Source</u>
2003	FANTASTIC SAMS	Cole Information Services
2002	FANTASTI	Haines Company
1995	TIDE OFFICE SUPPLY INC	Pacific Bell
1975	TIDE OFC SUPPLY INC	Luskey Brothers & Co., Inc.
1966	Newport Beach	Pacific Telephone
	Skipper Ette Beauty Salon Costa Mesa	Pacific Telephone

3116 NEWPORT BLVD

<u>Year</u>	<u>Uses</u>	<u>Source</u>
2013	HAROLD WILLIAM JEWELERS	Cole Information Services
2008	WILLIAM HAROLD JEWELERS	Cole Information Services
2002	a HAROLDWILLIAM	Haines Company
	JWLR a JEWELERS WILLIAMH	Haines Company
	SHAFER Phrllrp	Haines Company
	a WILLIAM HAROLD	Haines Company
1995	HAROLD WILLIAM JEWELERS	Pacific Bell
	WILLIAM HAROLD JEWELERS	Pacific Bell
	Jewelers William Harold	Pacific Bell
1986	HAROLD W IW LIAM JE W E LE RS	Pacific Bell
1975	Davidson Realty rl est	Luskey Brothers & Co., Inc.
1966	Schonek Lee rltr	Pacific Telephone
	SHORE PROPERTIES	Pacific Telephone
	Shore Properties	Pacific Telephone

<u>Year</u>	<u>Uses</u>	<u>Source</u>
1955	Howard Jas C N B C Rity Co	The Pacific Telephone and Telegraph Co.
	N B C Rity Co	The Pacific Telephone and Telegraph Co.
1950	Howard Jas C N B C Rity Co	The Pacific Telephone and Telegraph Co.
	N B C Rity Co	The Pacific Telephone and Telegraph Co.

3117 NEWPORT BLVD

<u>Year</u>	<u>Uses</u>	<u>Source</u>
2013	NEWPORT NAILS	Cole Information Services
2003	NEWPORT NAILS	Cole Information Services
2002	NEWPORTYNAILS	Haines Company

3121 NEWPORT BLVD

<u>Year</u>	<u>Uses</u>	<u>Source</u>
2013	NO REST FOR BRIDGET	Cole Information Services
2003	VIP CLEANERS	Cole Information Services
1975	Newport Wash O Matic & Dry Cleaners	Luskey Brothers & Co., Inc.
1966	DORIN SERV CORP	Pacific Telephone
	Newport Wash O Matic & Dry Cleaners	Pacific Telephone

3201 NEWPORT BLVD

<u>Year</u>	<u>Uses</u>	<u>Source</u>
2003	BLOCKBUSTER INC	Cole Information Services
	BLOCKBUSTER INC	Cole Information Services
2002	a BLOCKBUSTER VIDEO	Haines Company
	SMITH Hugh	Haines Company

newport blvd

3201 newport blvd

<u>Year</u>	<u>Uses</u>	<u>Source</u>
2002	a BLOCKBUSTER VIDEO	Haines Company
	SMITH Hugh	Haines Company
1995	WELLS FARGO BANK Contd	Pacific Bell
	Newport Lido	Pacific Bell

NEWPORT BLVD

3201 NEWPORT BLVD

<u>Year</u>	<u>Uses</u>	<u>Source</u>
1995	Newport Lido	Pacific Bell

<u>Year</u>	<u>Uses</u>	<u>Source</u>
1995	WELLS FARGO BANK Contd	Pacific Bell
1986	Newport Beach Ofc	Pacific Bell

newport blvd

3201 newport blvd

<u>Year</u>	<u>Uses</u>	Source
1986	Newport Beach Ofc	Pacific Bell
1980	Newport Beach Ofc	Pacific Telephone
	Head Ofc Wilshire At Grand @Los Angeles@	Pacific Telephone
	From Buena Park Telephones Call	Pacific Telephone
1975	LOS ANGELES FEDERAL SAVINGS	Luskey Brothers & Co., Inc.

NEWPORT BLVD

3201 NEWPORT BLVD

<u>Year</u>	<u>Uses</u>	<u>Source</u>
1975	LOS ANGELES FEDERAL SAVINGS	Luskev Brothers & Co., Inc.

newport blvd

3201 newport blvd

<u> Year</u>	<u>Uses</u>	Source
1966	Collier Hal & Son Signal Serv	Pacific Telephone

NEWPORT BLVD

3201 NEWPORT BLVD

<u>Year</u>	<u>Uses</u>	<u>Source</u>
1966	Collier Hal & Son Signal Serv	Pacific Telephone

3224 NEWPORT BLVD

<u>Year</u>	<u>Uses</u>	Source
1966	Rees Glenn E	Pacific Telephone

3295 NEWPORT BLVD

<u>Year</u>	<u>Uses</u>	<u>Source</u>
1986	Nautilus Lido Physical Fitness Center	Pacific Bell
1980	Nautilus Lido Physical Fitness Center	Pacific Telephone
1975	ВМА	Luskey Brothers & Co., Inc.

<u>Year</u>	<u>Uses</u>	Source
1975	Smokey Stovers	Luskey Brothers & Co., Inc.
1966	Galley West	Pacific Telephone

3300 NEWPORT BLVD

<u>Year</u>	<u>Uses</u>	Source
2013	CITY OF NEWPORT BEACH	Cole Information Services
2008	CITY OF NEWPORT BEACH PLANNING DEPT	Cole Information Services
	NEWPORT BEACH FIRE DEPARTMENT	Cole Information Services
	FIRE DEPARTMENTS CITY DEPT	Cole Information Services
	CITYNEWPORT BEACH PLANNING	Cole Information Services
	RECREATION & SENIOR SERVICES	Cole Information Services
	NEWPORT BEACH CITY PUBLIC WORKS	Cole Information Services
2003	NEWPORT BEACH FIRE & MARINE	Cole Information Services
	NWPRT BEACH CITY OF ARTS CMSN	Cole Information Services
	NEWPORT BEACH CITY OF CMNTY	Cole Information Services
	NWPRT BEACH CITY OF PBLC WORKS	Cole Information Services
	NEWPORT BEACH CITY OF PLANNING	Cole Information Services
2002	ADMIN NEWPT BCH CTY WRKS	Haines Company
	TEFCENGRG	Haines Company
	NEWPT BCH CTY WRKS	Haines Company
	BUILDING FIREBUSINESSCALLS	Haines Company
	NEWPT BCH CTY ADM	Haines Company
	ACCTSRCVBL NEWPT BCH CTY ADM	Haines Company
	ACCOUNTING a NEWPT BCH CTY ADM	Haines Company
	BILLING WTW NEWPT BCH CTY ADM	Haines Company
	BSNS LCNS NEWPT BCH CTYTADM	Haines Company
	HMNRSRCS NEWPT BCH CTY CMTY	Haines Company
	SVADMREC NEWPT BCH CTY CMTY	Haines Company
	SVSNR CTR NEWPTBCH CTY PLNG	Haines Company
	ECNMC DVLP NEWPT BCH CTY PLOG	Haines Company
	ENVRN REYW NEWPT BCH COT PLNG	Haines Company
	STATISTICS	Haines Company
1995	FOR DEPTS NOT LISTED BELOW Emergency Calls See Inside Front Cover Or Page 1 A Business Calls See Name Of City CITY DEPTS	Pacific Bell
	Newport Beach	Pacific Bell
1966	WATER DEPT	Pacific Telephone
	Newport Beach City of CITY HALL	Pacific Telephone

<u>Year</u>	<u>Uses</u>	<u>Source</u>
1966	Newport Beach City of CITY HALL	Pacific Telephone
	CIVIL DEFENSE OFC	Pacific Telephone
	Newport Beach City of CITY HALL	Pacific Telephone
1955	City Hall	The Pacific Telephone and Telegraph Co.
1950	City Hall	The Pacific Telephone and Telegraph Co.

3301 NEWPORT BLVD

<u>Year</u>	<u>Uses</u>	<u>Source</u>
1966	House of Color	Pacific Telephone

3303 NEWPORT BLVD

<u>Year</u>	<u>Uses</u>	<u>Source</u>
1975	Renaissance Fabrics	Luskey Brothers & Co., Inc.
1966	Carols Fashion Plate	Pacific Telephone

3305 NEWPORT BLVD

<u>Year</u>	<u>Uses</u>	<u>Source</u>
2013	EXTRACT JUICE BAR	Cole Information Services
	NEWPORT FRESH JAPANESE GRILL	Cole Information Services
	LAS FAJITAS	Cole Information Services
	SUPERCUTS	Cole Information Services
2008	MI AMORE BOUTIQUE	Cole Information Services
	SUNGLASSES PLUS	Cole Information Services
	TORINO	Cole Information Services
	NEW JERSEY S PIZZA	Cole Information Services
	NEWPORT FRESH	Cole Information Services
	LAS SAJITAS	Cole Information Services
	PHILLYS ORIGINAL CHEESE STEAK	Cole Information Services
	LET IT ROLL	Cole Information Services
	MAUVE	Cole Information Services
2003	SUPERCUTS NEWPORT BEACH LIB	Cole Information Services
	LAFAJITAS	Cole Information Services
2002	LAFAJITAS	Haines Company
	LAS FAJITAS	Haines Company
	NEWPORTCHICKEN	Haines Company
	PENINSULA CLEANERS	Haines Company
	SMITH Hugh	Haines Company
	SUNGLASSPLUS	Haines Company
	SUPERCUTS	Haines Company

<u>Year</u>	<u>Uses</u>	Source
1995	Sunglass Plus	Pacific Bell
1975	Janzel Import Co	Luskey Brothers & Co., Inc.
	Hair West bty sIn	Luskey Brothers & Co., Inc.
	Janzel Boutique	Luskey Brothers & Co., Inc.
	Janzel Boutique	Luskey Brothers & Co., Inc.
1970	Hair West bty sin	General Telephone Co., of California
1966	LES COIFFURES bty salon	Pacific Telephone

3315 NEWPORT BLVD

<u>Year</u>	<u>Uses</u>	<u>Source</u>
2013	COLORS HAIR INTERNATL	Cole Information Services
2002	COLOR	Haines Company
	INTERNATL	Haines Company
1986	Expresso Finnissimo	Pacific Bell
	Cop A Bu ZZ	Pacific Bell

3325 NEWPORT BLVD

<u>Year</u>	<u>Uses</u>	<u>Source</u>
2013	PESCADOU BISTRO	Cole Information Services
2008	PESCADOU BISTRO	Cole Information Services
2003	PESCADOU BISTRO	Cole Information Services
	PESCADOU RESTAURANT	Cole Information Services
2002	RESTAURANT	Haines Company
1995	Hassa s Cafe	Pacific Bell
1975	Gourmet Gallery	Luskey Brothers & Co., Inc.
1970	House of Color	General Telephone Co., of California

3333 NEWPORT BLVD

<u>Year</u>	<u>Uses</u>	<u>Source</u>
2013	BOARD GALLERY	Cole Information Services
2008	INTERNATIONAL PRODUCTS INC	Cole Information Services
2003	LIDO EXTREME	Cole Information Services
2002	SURFESKATE	Haines Company
	LIDO EXTREME	Haines Company
1995	Lido Extreme Surf & Skate	Pacific Bell
1975	Newport Beach	Luskey Brothers & Co., Inc.

3337 NEWPORT BLVD

<u>Year</u>	<u>Uses</u>	<u>Source</u>
2013	MS LIBERTY NAILS	Cole Information Services

<u>Year</u>	<u>Uses</u>	Source
2008	MS LIBERTY NAILS	Cole Information Services
2003	MS LIBERTY NAILS	Cole Information Services
2002	a MS LIBERTYNAILS	Haines Company
1995	Ms Liberty Nails	Pacific Bell
1975	Kung Fu San Soo	Luskey Brothers & Co., Inc.

3341 NEWPORT BLVD

<u>Year</u>	<u>Uses</u>	<u>Source</u>
2013	SPACE MONKEYZ	Cole Information Services
2008	TOYS IN THE ATTIC	Cole Information Services
2002	TIVOLISHOE REPAIR	Haines Company
1975	DESIGNS HAIR FASHIONS OF NEWPORT	Luskey Brothers & Co., Inc.
1966	Johns Continental Hair Styling	Pacific Telephone

3345 NEWPORT BLVD

<u>Year</u>	<u>Uses</u>	<u>Source</u>
2013	PAT CONNERS INSURANCE AGENCY	Cole Information Services
	LAW OFFICES ARTHUR ROBERTS	Cole Information Services
	ERCAN ENGINEERING	Cole Information Services
	LAW OFFICE OF STEPHAN H ANDRANIAN	Cole Information Services
	CV YATES INC	Cole Information Services
	LAW OFFICES OF ROBERT KOENIG	Cole Information Services
	DESIGN DRIVEN	Cole Information Services
	SIERRA WEST GROUP	Cole Information Services
	DOYLE BRIAN LAW OFFICES OF	Cole Information Services
2008	UNIVERSAL LICENSING SERVICE	Cole Information Services
	BLUE STAR MEDICAL	Cole Information Services
	SIERRA WEST GROUP	Cole Information Services
	RAMSEY MORTGAGE INC	Cole Information Services
	DIBELLA FRANK ACCOUNTANCY CORP	Cole Information Services
	MAIN STREET LENDING	Cole Information Services
	SENIOR SURVIVAL	Cole Information Services
	2 FINANCE IT INC	Cole Information Services
	DOYLE BRIAN LAW OFFICES OF	Cole Information Services
	GALLO INC	Cole Information Services
	ERCAN INC	Cole Information Services
	AVALON WINE TOURS	Cole Information Services
2003	ARGENTINE MEAT CO	Cole Information Services

<u>Year</u>	<u>Uses</u>	Source
2003	PRINT DRIVEN	Cole Information Services
	AVALON WINE IMPORTS	Cole Information Services
	WISE GROUP	Cole Information Services
	SIERRA WEST GROUP	Cole Information Services
	PERFORMANCE DESIGN	Cole Information Services
	BEACH CITY RENTALS	Cole Information Services
	CONCEPT LENDING	Cole Information Services
	LOWERISON WILLIAM D LAW OFC	Cole Information Services
	ERCAN ENGINEERING	Cole Information Services
	LEADING EDGE ADVERTISING	Cole Information Services
	MICHEAL M MULTIMEDIA	Cole Information Services
	FAUST & DOYLE	Cole Information Services
	ERCAN INC	Cole Information Services
	IMPACT CONSULTING & MANAGEMENT	Cole Information Services
	NAKED TEES	Cole Information Services
	JACK FAUST	Cole Information Services
	ALL NATURAL IMPORTS INC	Cole Information Services
2002	BUILDING ARGENTINEMEATCO	Haines Company
	AVALONWINETOURS	Haines Company
	BEACH CITY RENTALS	Haines Company
	a CONCEPT LE	Haines Company
	DESIGN D	Haines Company
	AIL 0=DO NOT CALL OR MAIL	Haines Company
	NEWPOR	Haines Company
	IBELLA FRANK	Haines Company
	ACCOUNTANCY CORP DOYLE Brin F B 4 S	Haines Company
	ERCA 6 ENGINEERING	Haines Company
	COMMUNICATIONS INTGRTO TECHNICAL	Haines Company
	SERVICES LAWOFCSOFWMD	Haines Company
	LOWERISON MICHEALM	Haines Company
	MULTIMEDIA	Haines Company
	a PERFRMNC DESIGN	Haines Company
	SIERRAWEST	Haines Company
	a TAHOE EQUITIES	Haines Company
1995	Campaign To Save The Environment	Pacific Bell
	Circuit Plus Inc	Pacific Bell
	Jeong Edward Associates	Pacific Bell

<u>Year</u>	<u>Uses</u>	Source
1995	Miller Ron	Pacific Bell
	Stewart Communications	Pacific Bell
1986	C S K CATAMARAN S	Pacific Bell
	ChismMoody Realty Inc	Pacific Bell
	Colvn Trischler Associates AIA	Pacific Bell
	Fiduciary Tax Service	Pacific Bell
	Levanas Raymond AIA Inc	Pacific Bell
	Sunwest Electronics	Pacific Bell
	TAD Investments	Pacific Bell
	TAD Investments	Pacific Bell
1980	General Ins	Pacific Telephone
	Quinn Cameron J atty	Pacific Telephone
	RAMOS RICHARD E any	Pacific Telephone
1975	American West Nursing Centers Inc	Luskey Brothers & Co., Inc.
	Attorney Data Inc	Luskey Brothers & Co., Inc.
	Cooperheat	Luskey Brothers & Co., Inc.
	Cooperweld	Luskey Brothers & Co., Inc.
	Crosson Advertising Co	Luskey Brothers & Co., Inc.
	Crosson Cameron Burns Inc	Luskey Brothers & Co., Inc.
	Forrest Art & Writing Service	Luskey Brothers & Co., Inc.
	Geo International Ltd	Luskey Brothers & Co., Inc.
	Levanas Raymond AIA Inc	Luskey Brothers & Co., Inc.
	Newport Pacific Insurance Corp	Luskey Brothers & Co., Inc.
	Nugent Thos B	Luskey Brothers & Co., Inc.
	Properties West Inc rl est	Luskey Brothers & Co., Inc.
	Pruett Harold L	Luskey Brothers & Co., Inc.
	Rental Pavilion	Luskey Brothers & Co., Inc.
	Retail Sales Consultants	Luskey Brothers & Co., Inc.
	Smith Dana H Real Estate	Luskey Brothers & Co., Inc.
	Western National Agencies	Luskey Brothers & Co., Inc.
1970	Allstate Drug Stores	General Telephone Co., of California
	QUICK PEN SECRETARIAL SERVICE	General Telephone Co., of California
1966	American Bidet Sales Co	Pacific Telephone
	BANNASCH FREDK Indscpe archts	Pacific Telephone
	Hennen Asa O CPA	Pacific Telephone
	Hurd Frederic M apprsr	Pacific Telephone
	SCRIBES OF LIDO	Pacific Telephone
	Simpson Donald C consltng civ engnr	Pacific Telephone

<u>Year</u> <u>Uses</u>	<u>Source</u>
-------------------------	---------------

1966 Sparkuhl Chas DDS Ofc Pacific Telephone
Wiebach Josef H Architect & Associates Pacific Telephone

3401 NEWPORT BLVD

<u>Year</u>	<u>Uses</u>	<u>Source</u>
2013	76 UNION 42	Cole Information Services
	76 UNION 42	Cole Information Services
2008	EXXON	Cole Information Services
	EXXON	Cole Information Services
2003	EXXON	Cole Information Services
	EXXON	Cole Information Services
2002	a EXXON	Haines Company

newport blvd

3401 newport blvd

<u>Year</u>	<u>Uses</u>	<u>Source</u>
2002	a EXXON	Haines Company
1995	LTArco	Pacific Bell

NEWPORT BLVD

3401 NEWPORT BLVD

<u>Year</u>	<u>Uses</u>	<u>Source</u>
1995	LTArco	Pacific Bell
1966	Bills Hancock Serv	Pacific Telephone

newport blvd

3401 newport blvd

<u>Year</u>	<u>Uses</u>	Source
1966	Bills Hancock Serv	Pacific Telephone

NEWPORT BLVD

3405 NEWPORT BLVD

<u>Year</u>	<u>Uses</u>	<u>Source</u>
2013	CROSSPOINT FINANCIAL	Cole Information Services
2008	PURE & SEXY	Cole Information Services
2002	FLANDERS Robert	Haines Company
	NEWPORTRESOURCES	Haines Company

<u>Year</u>	<u>Uses</u>	<u>Source</u>
2002	REDMOND Ro Ue	Haines Company
	RUSSELLIKOHNEINC	Haines Company
1995	Redmond Robert	Pacific Bell
1975	SPACE DESIGN WATER BEDS	Luskey Brothers & Co., Inc.
1966	Yangs Hong Kong Tailors	Pacific Telephone
1950	Ofc	The Pacific Telephone and Telegraph Co.

3409 NEWPORT BLVD

<u>Year</u>	<u>Uses</u>	Source
2013	SWELLEGANT VINTAGE CLOTHING	Cole Information Services
2008	SWELLEGANT VINTAGE	Cole Information Services
2003	SWELLEGANT VINTAGE	Cole Information Services
2002	SWELLEGANT VINTAGE	Haines Company
1966	BREER PHOTOGRAPHY	Pacific Telephone
1950	Reeder Thos P MD Ofc	The Pacific Telephone and Telegraph Co.
	Smith Chauncey L Dr	The Pacific Telephone and Telegraph Co.

3411 NEWPORT BLVD

<u>Year</u>	<u>Uses</u>	Source
2013	SUMMERS DREAM HAIR SALON	Cole Information Services
2008	SUMMERS DREAM HAIR SALON	Cole Information Services
2003	SOLAR PLANET	Cole Information Services
2002	a SOLAR PLANET	Haines Company
	UNSho	Haines Company
1986	Mithrush Boutique	Pacific Bell
1975	Briter Ideas Ltd	Luskey Brothers & Co., Inc.
1966	Ofc	Pacific Telephone
	MASKEY RALPH P rltr	Pacific Telephone
1955	Ofc	The Pacific Telephone and Telegraph Co.
1950	Ofc	The Pacific Telephone and Telegraph Co.

3413 NEWPORT BLVD

<u>Year</u>	<u>Uses</u>	<u>Source</u>
2013	PINE UNLIMITED	Cole Information Services
	TRU BLU BOUTIQUE	Cole Information Services
2008	PINE UNLIMITED	Cole Information Services
	TRUBLU INC	Cole Information Services
2002	PINEUNLIMITED	Haines Company
1950	King Jack J Lido Richfield	The Pacific Telephone and Telegraph Co.

<u>Year</u>	<u>Uses</u>	<u>Source</u>
1950	Lido Richfield	The Pacific Telephone and Telegraph Co.

3415 NEWPORT BLVD

<u>Year</u>	<u>Uses</u>	<u>Source</u>
2003	BIKE DR	Cole Information Services
2002	91 KE DOCTOR T 9 E	Haines Company
1975	Mariners Marine Finishes	Luskey Brothers & Co., Inc.
	House Of Color	Luskey Brothers & Co., Inc.
1966	Republican Federated Women of Newport Harbor	Pacific Telephone
	Reagan Ronald for Governor Hdqtrs	Pacific Telephone
1950	Nickertz Joe autos	The Pacific Telephone and Telegraph Co.

3417 NEWPORT BLVD

<u>Year</u>	<u>Uses</u>	<u>Source</u>
2013	CARNITAS LA VILLA	Cole Information Services
2003	CARNITAS LA VILLA	Cole Information Services
2002	CARNITASLAVILLA	Haines Company
1995	Carnitas La Villa	Pacific Bell
1986	Balboa Dessert Co	Pacific Bell
1966	Lyles Salon of Beauty	Pacific Telephone

3421 NEWPORT BLVD

<u>Year</u>	<u>Uses</u>	Source
2003	NEWPORT BEACH SUNGLASS CO	Cole Information Services
	SUNGLASSSALES CO	Cole Information Services
	AMERICAN ROAD HOUSE	Cole Information Services
2002	PACBe B	Haines Company
	a SUNGLASSSALESCOM	Haines Company
1980	Newport Beach	Pacific Telephone
1975	Newport Beach	Luskey Brothers & Co., Inc.
	Newport Beach	Luskey Brothers & Co., Inc.
1966	Thirty One Baskin Robbins Ice Cream Stores	Pacific Telephone

3531 NEWPORT BLVD

<u>Year</u>	<u>Uses</u>	<u>Source</u>
1980	Crofts Chevron Standard Service	Pacific Telephone
	Crofts Geo & Barbara	Pacific Telephone
1975	Crofts Chevron Standard Service	Luskey Brothers & Co., Inc.
1966	DAWSON F C CHEVRON SERV	Pacific Telephone

<u>Year</u> <u>Uses</u> <u>Source</u>

1966 Dawson F C Standard Chevron Serv Pacific Telephone

NEWPORT CIR

3101 NEWPORT CIR

YearUsesSource1995Carls Jr Restaurants ContdPacific BellNewport BeachPacific Bell

3107 NEWPORT CIR

YearUsesSource1995Kentucky Fried Chicken ContdPacific BellNewport BeachPacific Bell

3315 NEWPORT CIR

YearUsesSource1995Finishing TouchPacific Bell

3345 NEWPORT CIR

YearUsesSource1995B B& BAuto Co SUE Santa ANAHEIM BI SA 5416131Pacific Bell Pacific Bell Pa

3411 NEWPORT CIR

YearUsesSource1995UltratanPacific Bell

3415 NEWPORT CIR

YearUsesSource1995LEFT BANK FABRIC COMPANYPacific Bell

NEWPORT LN

3020 NEWPORT LN

YearUsesSource1995Barry John & Associates mngmnt engnmgPacific Bell

3224 NEWPORT LN

<u>Year</u> <u>Uses</u> <u>Source</u>

1970 Stensen BTyron W General Telephone Co., of California

3305 NEWPORT LN

YearUsesSource1995Peninsula CleanersPacific BellNew Jerseys PizzaPacific BellAnnies The Orange County GourmetPacific Bell

3341 NEWPORT LN

YearUsesSource1995Tivoll Shoe RepairPacific Bell

3345 NEWPORT LN

YearUsesSource1995Ladles LoungePacific Bell

OPORTO

3378 OPORTO

<u>Year</u>	<u>Uses</u>	<u>Source</u>
1986	Broadcast Productions	Pacific Bell
1980	Palmer P A Incorporated	Pacific Telephone
	Ofc	Pacific Telephone

V OL LIDO

3471 V OL LIDO

<u>Year</u>	<u>Uses</u>	<u>Source</u>
1991	PENNEY JOHN C Penney & Penney attys	Pacific Bell
	Penney Norton tag B	Pacific Bell

VIA LADO

3475 VIA LADO

<u>Year</u>	<u>Uses</u>	Source
1970	SECURITY PACIFIC NATIONAL BANK ANAHEIMA	General Telephone Co., of California
	Newport Beach Branch	General Telephone Co., of California

VIA LIDO

3433 VIA LIDO

<u>Year</u>	<u>Uses</u>	<u>Source</u>
1970	Washington Cleaners & Laundry	General Telephone Co., of California

<u>Year</u> <u>Uses</u> <u>Source</u>

1970 Newport Beach General Telephone Co., of California

3444 VIA LIDO

<u>Year</u> <u>Uses</u> <u>Source</u>

1970 Newport Beach Branch General Telephone Co., of California

BRANCH OFFICES Contd General Telephone Co., of California

VIA OPORTO

3378 VIA OPORTO

<u>Year</u> <u>Uses</u> <u>Source</u>

1970 Riley Jim Jewelry & Watch Repair General Telephone Co., of California

Rileys Jim Jewelry & Watch Repair General Telephone Co., of California

VILLA WAY

3100 VILLA WAY

<u>Year</u> <u>Uses</u> <u>Source</u>

1966 DUKES OF BEVERLY HILLS Poodle Pacific Telephone

grooming

3101 VILLA WAY

<u>Year</u> <u>Uses</u> <u>Source</u>

2002 XXXX CO Haines Company

1975 Holmes Jeri Fashion Designs Luskey Brothers & Co., Inc.

3103 VILLA WAY

<u>Year</u> <u>Uses</u> <u>Source</u>

2002 XXXX Haines Company

1986 Janices Raggedy Anns House Cleaning Pacific Bell

1975 Fulton John A & Associates Luskey Brothers & Co., Inc.

3105 VILLA WAY

<u>Year</u> <u>Uses</u> <u>Source</u>

2003 JENNA GROUP INC Cole Information Services

2002 JENNA GROUPINC Haines Company

WICKSTROM Robert F Haines Company

1995 Newcomb Development Pacific Bell

1991 Crewdson D @Huntington Beach@ Pacific Bell
Crew West Marine Electronics Pacific Bell

Crewdson M Pacific Bell

<u>Year</u>	<u>Uses</u>	<u>Source</u>
1986	Dennehy Jerry	Pacific Bell
1980	Fan Cies ceiling fans	Pacific Telephone

3107 VILLA WAY

<u>Year</u>	<u>Uses</u>	<u>Source</u>
2002	TITUS Steve	Haines Company
1986	Dixon Joanne Design Dimensions	Pacific Bell
	Joanne Dixon Design Dimensions	Pacific Bell
1980	Coast Financial	Pacific Telephone
1975	Mooniers Art Galleria	Luskey Brothers & Co., Inc.
1966	Clemens Paul	Pacific Telephone

3109 VILLA WAY

<u>Year</u>	<u>Uses</u>	<u>Source</u>
2008	BOUTIQUE & BEAUTY LOUNGE	Cole Information Services
	PATRICIA DI GIOIA BOUTIQUE & BEAUTY	Cole Information Services
2003	PATRICIA DI GIOIAS NAIL STD	Cole Information Services
2002	XXXX	Haines Company
1995	Bear Clothing	Pacific Bell
1991	Pro Tech Distributing	Pacific Bell
	Pro Tech Marketing	Pacific Bell

3111 VILLA WAY

<u>Year</u>	<u>Uses</u>	<u>Source</u>
2002	XXXX	Haines Company
1986	Pacific Coast Typesetting	Pacific Bell
	Creative Network	Pacific Bell
1975	Adrians Antiques & Collectables	Luskey Brothers & Co., Inc.
1966	Bay Enterprises	Pacific Telephone
	Bussey Don F	Pacific Telephone

3115 VILLA WAY

<u>Year</u>	<u>Uses</u>	<u>Source</u>
2002	SANDINSot	Haines Company
1995	Sandin Scott	Pacific Bell
1991	Chauvin EE	Pacific Bell
1986	Chauvim E	Pacific Bell
1980	Chauvin E E	Pacific Telephone
1975	Chauvin E E	Luskey Brothers & Co., Inc.

<u>Year</u> <u>Uses</u> <u>Source</u>

1966 Perryman Juanita Mrs Pacific Telephone

TARGET PROPERTY: ADDRESS NOT IDENTIFIED IN RESEARCH SOURCE

The following Target Property addresses were researched for this report, and the addresses were not identified in the research source.

Address Researched	Address Not Identified in Research Source
NEWPORT BLVD	2013, 2008, 2003, 2002, 2001, 1997, 1995, 1992, 1991, 1986, 1980, 1975, 1971, 1970, 1966, 1965, 1961, 1960, 1956, 1955, 1952, 1950, 1946, 1945, 1941, 1936, 1930, 1926, 1925, 1922, 1921, 1920

ADJOINING PROPERTY: ADDRESSES NOT IDENTIFIED IN RESEARCH SOURCE

The following Adjoining Property addresses were researched for this report, and the addresses were not identified in research source.

Address Researched	Address Not Identified in Research Source
271 32ND ST	2013, 2008, 2003, 2001, 1997, 1995, 1992, 1991, 1986, 1980, 1975, 1971, 1970, 1966, 1965, 1961, 1960, 1956, 1955, 1952, 1950, 1946, 1945, 1941, 1936, 1930, 1926, 1925, 1922, 1921, 1920
279 32ND VIA GRANADOS MIEN VLPJO	2013, 2008, 2003, 2002, 2001, 1997, 1995, 1992, 1991, 1986, 1975, 1971, 1970, 1966, 1965, 1961, 1960, 1956, 1955, 1952, 1950, 1946, 1945, 1941, 1936, 1930, 1926, 1925, 1922, 1921, 1920
285 33RD ST	2013, 2008, 2003, 2002, 2001, 1997, 1995, 1992, 1991, 1980, 1975, 1971, 1970, 1966, 1965, 1961, 1960, 1956, 1955, 1952, 1950, 1946, 1945, 1941, 1936, 1930, 1926, 1925, 1922, 1921, 1920
300 32ND ST	2013, 2008, 2003, 2002, 2001, 1997, 1995, 1992, 1991, 1986, 1980, 1975, 1971, 1965, 1961, 1960, 1956, 1952, 1950, 1946, 1945, 1941, 1936, 1930, 1926, 1925, 1922, 1921, 1920
300 33RD	2013, 2008, 2003, 2002, 2001, 1997, 1992, 1991, 1975, 1971, 1970, 1966, 1965, 1961, 1960, 1956, 1955, 1952, 1950, 1946, 1945, 1941, 1936, 1930, 1926, 1925, 1922, 1921, 1920
300 33RD ST	2013, 2008, 2003, 2001, 1997, 1995, 1992, 1986, 1980, 1971, 1965, 1961, 1960, 1956, 1955, 1952, 1950, 1946, 1945, 1941, 1936, 1930, 1926, 1925, 1922, 1921, 1920
3000 newport blvd	2013, 2008, 2003, 2002, 2001, 1997, 1992, 1991, 1971, 1970, 1966, 1965, 1961, 1960, 1956, 1955, 1952, 1950, 1946, 1945, 1941, 1936, 1930, 1926, 1925, 1922, 1921, 1920
3000 NEWPORT BLVD	2002, 2001, 1997, 1995, 1992, 1991, 1986, 1980, 1975, 1971, 1970, 1966, 1965, 1961, 1960, 1956, 1955, 1952, 1950, 1946, 1945, 1941, 1936, 1930, 1926, 1925, 1922, 1921, 1920
3001 newport blvd	2013, 2008, 2003, 2002, 2001, 1997, 1995, 1992, 1991, 1986, 1980, 1971, 1970, 1966, 1965, 1961, 1960, 1956, 1955, 1952, 1946, 1945, 1941, 1936, 1930, 1926, 1925, 1922, 1921, 1920
301 32ND	2013, 2008, 2003, 2002, 2001, 1997, 1992, 1991, 1986, 1975, 1971, 1970, 1966, 1965, 1961, 1960, 1956, 1955, 1952, 1950, 1946, 1945, 1941, 1936, 1930, 1926, 1925, 1922, 1921, 1920
301 32ND ST	2013, 2008, 2003, 2001, 1997, 1995, 1992, 1991, 1986, 1980, 1975, 1971, 1970, 1965, 1961, 1960, 1956, 1955, 1952, 1950, 1946, 1945, 1941, 1936, 1930, 1926, 1925, 1922, 1921, 1920

Address Researched	Address Not Identified in Research Source
301 33RD	2013, 2008, 2003, 2002, 2001, 1997, 1992, 1991, 1986, 1975, 1971, 1970, 1966, 1965, 1961, 1960, 1956, 1955, 1952, 1950, 1946, 1945, 1941, 1936, 1930, 1926, 1925, 1922, 1921, 1920
301 33RD ST	2013, 2008, 2003, 2001, 1997, 1995, 1992, 1991, 1986, 1980, 1971, 1965, 1961, 1960, 1956, 1955, 1952, 1950, 1946, 1945, 1941, 1936, 1930, 1926, 1925, 1922, 1921, 1920
3012 NEWPORT BLVD	2003, 2002, 2001, 1997, 1995, 1992, 1991, 1986, 1980, 1975, 1971, 1970, 1966, 1965, 1961, 1960, 1956, 1955, 1952, 1950, 1946, 1945, 1941, 1936, 1930, 1926, 1925, 1922, 1921, 1920
3016 NEWPORT BLVD	2013, 2008, 2003, 2002, 2001, 1997, 1995, 1992, 1991, 1986, 1980, 1975, 1971, 1970, 1966, 1965, 1961, 1960, 1956, 1955, 1952, 1946, 1945, 1941, 1936, 1930, 1926, 1925, 1922, 1921, 1920
3018 NEWPORT	2013, 2008, 2003, 2002, 2001, 1997, 1992, 1991, 1986, 1980, 1975, 1971, 1970, 1966, 1965, 1961, 1960, 1956, 1955, 1952, 1950, 1946, 1945, 1941, 1936, 1930, 1926, 1925, 1922, 1921, 1920
3018 NEWPORT BLVD	2013, 2008, 2003, 2002, 2001, 1997, 1995, 1992, 1991, 1986, 1980, 1975, 1971, 1970, 1965, 1961, 1960, 1956, 1955, 1952, 1946, 1945, 1941, 1936, 1930, 1926, 1925, 1922, 1921, 1920
302 32ND ST	2013, 2008, 2003, 2002, 2001, 1997, 1995, 1992, 1991, 1986, 1980, 1975, 1971, 1965, 1961, 1960, 1956, 1952, 1950, 1946, 1945, 1941, 1936, 1930, 1926, 1925, 1922, 1921, 1920
302 33RD	2013, 2008, 2003, 2002, 2001, 1997, 1992, 1991, 1986, 1975, 1971, 1970, 1966, 1965, 1961, 1960, 1956, 1955, 1952, 1950, 1946, 1945, 1941, 1936, 1930, 1926, 1925, 1922, 1921, 1920
302 33RD ST	2013, 2008, 2003, 2001, 1997, 1995, 1992, 1991, 1986, 1980, 1975, 1971, 1966, 1965, 1961, 1960, 1956, 1955, 1952, 1950, 1946, 1945, 1941, 1936, 1930, 1926, 1925, 1922, 1921, 1920
302 34TH ST	2013, 2008, 2003, 2002, 2001, 1997, 1992, 1986, 1980, 1971, 1970, 1965, 1961, 1960, 1956, 1955, 1952, 1950, 1946, 1945, 1941, 1936, 1930, 1926, 1925, 1922, 1921, 1920
3020 NEWPORT BLVD	2013, 2008, 2003, 2002, 2001, 1997, 1995, 1992, 1991, 1980, 1971, 1970, 1966, 1965, 1961, 1960, 1956, 1955, 1952, 1950, 1946, 1945, 1941, 1936, 1930, 1926, 1925, 1922, 1921, 1920
3020 NEWPORT BLVD	2002, 2001, 1997, 1995, 1992, 1991, 1986, 1980, 1975, 1971, 1970, 1966, 1965, 1961, 1960, 1956, 1955, 1952, 1950, 1946, 1945, 1941, 1936, 1930, 1926, 1925, 1922, 1921, 1920
3020 NEWPORT LN	2013, 2008, 2003, 2002, 2001, 1997, 1992, 1991, 1986, 1980, 1975, 1971, 1970, 1966, 1965, 1961, 1960, 1956, 1955, 1952, 1950, 1946, 1945, 1941, 1936, 1930, 1926, 1925, 1922, 1921, 1920
303 32ND	2013, 2008, 2003, 2002, 2001, 1997, 1995, 1992, 1975, 1971, 1970, 1966, 1965, 1961, 1960, 1956, 1955, 1952, 1950, 1946, 1945, 1941, 1936, 1930, 1926, 1925, 1922, 1921, 1920
303 32ND ST	2013, 2008, 2003, 2001, 1997, 1995, 1992, 1991, 1980, 1971, 1970, 1966, 1965, 1961, 1960, 1956, 1952, 1950, 1945, 1941, 1936, 1930, 1926, 1925, 1922, 1921, 1920
303 33RD	2013, 2008, 2003, 2002, 2001, 1997, 1995, 1992, 1991, 1986, 1975, 1971, 1970, 1966, 1965, 1961, 1960, 1956, 1955, 1952, 1950, 1946, 1945, 1941, 1936, 1930, 1926, 1925, 1922, 1921, 1920
303 33RD NB	2013, 2008, 2003, 2002, 2001, 1997, 1995, 1992, 1991, 1986, 1980, 1975, 1971, 1966, 1965, 1961, 1960, 1956, 1955, 1952, 1950, 1946, 1945, 1941, 1936, 1930, 1926, 1925, 1922, 1921, 1920

Address Researched	Address Not Identified in Research Source
303 33RD ST	2013, 2008, 2003, 2002, 2001, 1997, 1995, 1992, 1986, 1980, 1971, 1970, 1965, 1961, 1960, 1956, 1952, 1950, 1946, 1945, 1941, 1936, 1930, 1926, 1925, 1922, 1921, 1920
303 34TH	2013, 2008, 2003, 2002, 2001, 1997, 1992, 1991, 1980, 1975, 1971, 1970, 1966, 1965, 1961, 1960, 1956, 1955, 1952, 1950, 1946, 1945, 1941, 1936, 1930, 1926, 1925, 1922, 1921, 1920
303 34TH ST	2013, 2008, 2003, 2001, 1997, 1995, 1992, 1991, 1986, 1980, 1971, 1970, 1966, 1965, 1961, 1960, 1956, 1952, 1950, 1946, 1945, 1941, 1936, 1930, 1926, 1925, 1922, 1921, 1920
304 32ND ST	2013, 2008, 2003, 2001, 1997, 1995, 1992, 1991, 1986, 1980, 1975, 1971, 1965, 1961, 1960, 1956, 1955, 1952, 1950, 1946, 1945, 1941, 1936, 1930, 1926, 1925, 1922, 1921, 1920
304 33RD	2013, 2008, 2003, 2002, 2001, 1997, 1992, 1975, 1971, 1970, 1966, 1965, 1961, 1960, 1956, 1955, 1952, 1950, 1946, 1945, 1941, 1936, 1930, 1926, 1925, 1921, 1920
304 33RD ST	2013, 2008, 2003, 2001, 1997, 1995, 1992, 1991, 1986, 1980, 1971, 1965, 1961, 1960, 1956, 1952, 1946, 1945, 1941, 1936, 1930, 1926, 1925, 1922, 1921, 1920
304 33RD ST	2013, 2003, 2002, 2001, 1997, 1995, 1992, 1991, 1986, 1980, 1975, 1971, 1970, 1966, 1965, 1961, 1960, 1956, 1955, 1952, 1950, 1946, 1945, 1941, 1936, 1930, 1926, 1925, 1922, 1921, 1920
304 34TH	2013, 2008, 2003, 2002, 2001, 1997, 1995, 1992, 1991, 1975, 1971, 1970, 1966, 1965, 1961, 1960, 1956, 1955, 1952, 1950, 1946, 1945, 1941, 1936, 1930, 1926, 1925, 1922, 1921, 1920
304 34TH ST	2013, 2008, 2003, 2001, 1997, 1995, 1992, 1986, 1980, 1971, 1965, 1961, 1960, 1956, 1955, 1952, 1950, 1946, 1945, 1941, 1936, 1930, 1926, 1925, 1922, 1921, 1920
305 32ND	2013, 2008, 2003, 2002, 2001, 1997, 1992, 1986, 1975, 1971, 1970, 1966, 1965, 1961, 1960, 1956, 1955, 1952, 1950, 1946, 1945, 1941, 1936, 1930, 1926, 1925, 1922, 1921, 1920
305 32ND NB 67	2013, 2008, 2003, 2002, 2001, 1997, 1995, 1992, 1991, 1986, 1980, 1975, 1971, 1966, 1965, 1961, 1960, 1956, 1955, 1952, 1950, 1946, 1945, 1941, 1936, 1930, 1926, 1925, 1922, 1921, 1920
305 32ND ST	2013, 2008, 2003, 2001, 1997, 1995, 1992, 1986, 1980, 1971, 1965, 1961, 1960, 1956, 1955, 1952, 1946, 1945, 1941, 1936, 1930, 1926, 1925, 1922, 1921, 1920
305 33RD	2013, 2008, 2003, 2002, 2001, 1997, 1992, 1991, 1980, 1975, 1971, 1970, 1966, 1965, 1961, 1960, 1956, 1955, 1952, 1950, 1946, 1945, 1941, 1936, 1930, 1926, 1925, 1922, 1921, 1920
305 33RD NBLVD	2013, 2008, 2003, 2002, 2001, 1997, 1995, 1992, 1991, 1986, 1980, 1975, 1971, 1966, 1965, 1961, 1960, 1956, 1955, 1952, 1950, 1946, 1945, 1941, 1936, 1930, 1926, 1925, 1922, 1921, 1920
305 33RD ST	2013, 2008, 2003, 2001, 1997, 1995, 1992, 1986, 1980, 1971, 1970, 1965, 1961, 1960, 1956, 1955, 1952, 1946, 1945, 1941, 1936, 1930, 1926, 1925, 1922, 1921, 1920
305 33RD ST	2013, 2003, 2002, 2001, 1997, 1995, 1992, 1991, 1986, 1980, 1975, 1971, 1970, 1966, 1965, 1961, 1960, 1956, 1955, 1952, 1950, 1946, 1945, 1941, 1936, 1930, 1926, 1925, 1922, 1921, 1920
305 34TH ST	2013, 2008, 2003, 2001, 1997, 1995, 1992, 1986, 1980, 1975, 1971, 1970, 1965, 1961, 1960, 1956, 1955, 1952, 1950, 1946, 1945, 1941, 1936, 1930, 1926, 1925, 1922, 1921, 1920
306 32ND ST	2013, 2008, 2003, 2001, 1997, 1995, 1992, 1991, 1986, 1980, 1975, 1971, 1965, 1961, 1960, 1956, 1955, 1952, 1950, 1946, 1945, 1941, 1936, 1930, 1926, 1925, 1922, 1921, 1920

Address Researched	Address Not Identified in Research Source
306 33RD	2013, 2008, 2003, 2002, 2001, 1997, 1992, 1991, 1975, 1971, 1970, 1966, 1965, 1961, 1960, 1956, 1955, 1952, 1950, 1946, 1945, 1941, 1936, 1930, 1926, 1925, 1922, 1921, 1920
306 33RD ST	2013, 2008, 2003, 2001, 1997, 1995, 1992, 1986, 1980, 1971, 1966, 1965, 1961, 1960, 1956, 1955, 1952, 1946, 1945, 1941, 1936, 1930, 1926, 1925, 1922, 1921, 1920
306 34TH	2013, 2008, 2003, 2002, 2001, 1997, 1995, 1992, 1991, 1975, 1971, 1970, 1966, 1965, 1961, 1960, 1956, 1955, 1952, 1950, 1946, 1945, 1941, 1936, 1930, 1926, 1925, 1922, 1921, 1920
306 34TH ST	2013, 2008, 2003, 2001, 1997, 1992, 1986, 1980, 1971, 1966, 1965, 1961, 1960, 1956, 1955, 1952, 1950, 1946, 1945, 1941, 1936, 1930, 1926, 1925, 1922, 1921, 1920
307 32ND	2013, 2008, 2003, 2002, 2001, 1997, 1992, 1991, 1986, 1975, 1971, 1970, 1966, 1965, 1961, 1960, 1956, 1955, 1952, 1950, 1946, 1945, 1941, 1936, 1930, 1926, 1925, 1922, 1921, 1920
307 32ND ST	2013, 2008, 2003, 2001, 1997, 1995, 1992, 1980, 1975, 1971, 1966, 1965, 1961, 1960, 1956, 1952, 1946, 1945, 1941, 1936, 1930, 1926, 1925, 1922, 1921, 1920
307 33RD	2013, 2008, 2003, 2002, 2001, 1997, 1995, 1992, 1991, 1975, 1971, 1970, 1966, 1965, 1961, 1960, 1956, 1955, 1952, 1950, 1946, 1945, 1941, 1936, 1930, 1926, 1925, 1922, 1921, 1920
307 33RD ST	2013, 2008, 2003, 2001, 1997, 1995, 1992, 1980, 1971, 1970, 1965, 1961, 1960, 1956, 1952, 1946, 1945, 1941, 1936, 1930, 1926, 1925, 1922, 1921, 1920
307 33RD ST	2013, 2003, 2002, 2001, 1997, 1995, 1992, 1991, 1986, 1980, 1975, 1971, 1970, 1966, 1965, 1961, 1960, 1956, 1955, 1952, 1950, 1946, 1945, 1941, 1936, 1930, 1926, 1925, 1922, 1921, 1920
307 34TH ST	2013, 2008, 2002, 2001, 1997, 1995, 1992, 1991, 1986, 1980, 1975, 1971, 1970, 1966, 1965, 1961, 1960, 1956, 1955, 1952, 1950, 1946, 1945, 1941, 1936, 1930, 1926, 1925, 1922, 1921, 1920
308 32ND ST	2013, 2008, 2003, 2001, 1997, 1995, 1992, 1991, 1986, 1980, 1975, 1971, 1966, 1965, 1961, 1960, 1956, 1955, 1952, 1946, 1945, 1941, 1936, 1930, 1926, 1925, 1922, 1921, 1920
308 33RD	2013, 2008, 2003, 2002, 2001, 1997, 1995, 1992, 1991, 1986, 1975, 1971, 1970, 1966, 1965, 1961, 1960, 1956, 1955, 1952, 1950, 1946, 1945, 1941, 1936, 1930, 1926, 1925, 1922, 1921, 1920
308 33RD ST	2013, 2008, 2003, 2001, 1997, 1995, 1992, 1980, 1971, 1966, 1965, 1961, 1960, 1956, 1952, 1946, 1945, 1941, 1936, 1930, 1926, 1925, 1922, 1921, 1920
308 34TH	2013, 2008, 2003, 2002, 2001, 1997, 1995, 1992, 1991, 1980, 1975, 1971, 1970, 1966, 1965, 1961, 1960, 1956, 1955, 1952, 1950, 1946, 1945, 1941, 1936, 1930, 1926, 1925, 1922, 1921, 1920
308 34TH ST	2013, 2008, 2003, 2001, 1997, 1995, 1992, 1986, 1980, 1971, 1965, 1961, 1960, 1956, 1952, 1950, 1946, 1945, 1941, 1936, 1930, 1926, 1925, 1922, 1921, 1920
3089 NEWPORT	2013, 2008, 2003, 2001, 1997, 1995, 1992, 1991, 1986, 1980, 1975, 1971, 1970, 1966, 1965, 1961, 1960, 1956, 1955, 1952, 1950, 1946, 1945, 1941, 1936, 1930, 1926, 1925, 1922, 1921, 1920
309 32ND	2013, 2008, 2003, 2002, 2001, 1997, 1995, 1992, 1991, 1986, 1975, 1971, 1970, 1966, 1965, 1961, 1960, 1956, 1955, 1952, 1950, 1946, 1945, 1941, 1936, 1930, 1926, 1925, 1922, 1921, 1920
309 32ND ST	2013, 2008, 2003, 2001, 1997, 1995, 1992, 1991, 1980, 1971, 1970, 1966, 1965, 1961, 1960, 1956, 1952, 1946, 1945, 1941, 1936, 1930, 1926, 1925, 1922, 1921, 1920

Address Researched	Address Not Identified in Research Source
309 33RD ST	2013, 2008, 2003, 2001, 1997, 1995, 1992, 1986, 1980, 1971, 1965, 1961, 1960, 1956, 1955, 1952, 1946, 1945, 1941, 1936, 1930, 1926, 1925, 1922, 1921, 1920
309 34TH	2013, 2008, 2003, 2002, 2001, 1997, 1995, 1992, 1986, 1975, 1971, 1970, 1966, 1965, 1961, 1960, 1956, 1955, 1952, 1950, 1946, 1945, 1941, 1936, 1930, 1926, 1925, 1922, 1921, 1920
309 34TH ST	2013, 2008, 2003, 2001, 1997, 1995, 1992, 1991, 1980, 1971, 1965, 1961, 1960, 1956, 1952, 1946, 1945, 1941, 1936, 1930, 1926, 1925, 1922, 1921, 1920
3090 NEWPORT BLVD	2013, 2008, 2003, 2002, 2001, 1997, 1995, 1992, 1991, 1986, 1980, 1975, 1971, 1970, 1966, 1965, 1961, 1960, 1956, 1955, 1952, 1946, 1945, 1941, 1936, 1930, 1926, 1925, 1922, 1921, 1920
310 32ND ST	2013, 2008, 2003, 2002, 2001, 1997, 1995, 1992, 1991, 1986, 1980, 1975, 1971, 1965, 1961, 1960, 1956, 1955, 1952, 1950, 1946, 1945, 1941, 1936, 1930, 1926, 1925, 1922, 1921, 1920
310 33RD NB	2013, 2008, 2003, 2002, 2001, 1997, 1995, 1992, 1991, 1986, 1980, 1975, 1971, 1966, 1965, 1961, 1960, 1956, 1955, 1952, 1950, 1946, 1945, 1941, 1936, 1930, 1926, 1925, 1922, 1921, 1920
310 33RD ST	2013, 2008, 2003, 2001, 1997, 1995, 1992, 1991, 1986, 1980, 1971, 1965, 1961, 1960, 1956, 1955, 1952, 1950, 1946, 1945, 1941, 1936, 1930, 1926, 1925, 1921, 1920
310 34TH ST	2013, 2008, 2003, 2001, 1997, 1995, 1992, 1991, 1986, 1980, 1971, 1970, 1965, 1961, 1960, 1956, 1955, 1952, 1950, 1946, 1945, 1941, 1936, 1930, 1926, 1925, 1922, 1921, 1920
3100 NEWPORT	2013, 2008, 2003, 2001, 1997, 1992, 1991, 1986, 1980, 1975, 1971, 1970, 1966, 1965, 1961, 1960, 1956, 1955, 1952, 1950, 1946, 1945, 1941, 1936, 1930, 1926, 1925, 1922, 1921, 1920
3100 NEWPORT BLVD	2013, 2008, 2002, 2001, 1997, 1995, 1992, 1991, 1986, 1980, 1975, 1971, 1970, 1966, 1965, 1961, 1960, 1956, 1955, 1952, 1950, 1946, 1945, 1941, 1936, 1930, 1926, 1925, 1922, 1921, 1920
3100 VILLA WAY	2013, 2008, 2003, 2002, 2001, 1997, 1995, 1992, 1991, 1986, 1980, 1975, 1971, 1970, 1965, 1961, 1960, 1956, 1955, 1952, 1950, 1946, 1945, 1941, 1936, 1930, 1926, 1925, 1922, 1921, 1920
3101 NEWPORT BLVD	2013, 2008, 2003, 2001, 1997, 1995, 1992, 1991, 1971, 1970, 1965, 1961, 1960, 1956, 1955, 1952, 1950, 1946, 1945, 1941, 1936, 1930, 1926, 1925, 1922, 1921, 1920
3101 NEWPORT BLVD	2002, 2001, 1997, 1995, 1992, 1991, 1986, 1980, 1975, 1971, 1970, 1966, 1965, 1961, 1960, 1956, 1955, 1952, 1950, 1946, 1945, 1941, 1936, 1930, 1926, 1925, 1922, 1921, 1920
3101 NEWPORT CIR	2013, 2008, 2003, 2002, 2001, 1997, 1992, 1991, 1986, 1980, 1975, 1971, 1970, 1966, 1965, 1961, 1960, 1956, 1955, 1952, 1950, 1946, 1945, 1941, 1936, 1930, 1926, 1925, 1922, 1921, 1920
3101 VILLA WAY	2013, 2008, 2003, 2001, 1997, 1995, 1992, 1991, 1986, 1980, 1971, 1970, 1966, 1965, 1961, 1960, 1956, 1955, 1952, 1950, 1946, 1945, 1941, 1936, 1930, 1926, 1925, 1922, 1921, 1920
3103 VILLA WAY	2013, 2008, 2003, 2001, 1997, 1995, 1992, 1991, 1980, 1971, 1970, 1966, 1965, 1961, 1960, 1956, 1955, 1952, 1950, 1946, 1945, 1941, 1936, 1930, 1926, 1925, 1922, 1921, 1920
3104 NEWPORT BLVD	2013, 2008, 2003, 2002, 2001, 1997, 1995, 1992, 1991, 1986, 1980, 1975, 1971, 1970, 1965, 1961, 1960, 1956, 1952, 1946, 1945, 1941, 1936, 1930, 1926, 1925, 1922, 1921, 1920
3105 VILLA WAY	2013, 2008, 2003, 2001, 1997, 1992, 1975, 1971, 1970, 1966, 1965, 1961, 1960, 1956, 1955, 1952, 1950, 1946, 1945, 1941, 1936, 1930, 1926, 1925, 1922, 1921, 1920

Address Researched	Address Not Identified in Research Source
3105 VILLA WAY	2013, 2008, 2002, 2001, 1997, 1995, 1992, 1991, 1986, 1980, 1975, 1971, 1970, 1966, 1965, 1961, 1960, 1956, 1955, 1952, 1950, 1946, 1945, 1941, 1936, 1930, 1926, 1925, 1922, 1921, 1920
3107 N NEWPORT BLVD	2013, 2008, 2003, 2002, 2001, 1997, 1995, 1992, 1986, 1980, 1975, 1971, 1970, 1966, 1965, 1961, 1960, 1956, 1955, 1952, 1950, 1946, 1945, 1941, 1936, 1930, 1926, 1925, 1922, 1921, 1920
3107 NEWPORT BLVD	2013, 2008, 2003, 2002, 2001, 1997, 1995, 1992, 1991, 1980, 1975, 1971, 1970, 1965, 1961, 1960, 1956, 1955, 1952, 1950, 1946, 1945, 1941, 1936, 1930, 1926, 1925, 1922, 1921, 1920
3107 NEWPORT BLVD	2002, 2001, 1997, 1995, 1992, 1991, 1986, 1980, 1975, 1971, 1970, 1966, 1965, 1961, 1960, 1956, 1955, 1952, 1950, 1946, 1945, 1941, 1936, 1930, 1926, 1925, 1922, 1921, 1920
3107 NEWPORT CIR	2013, 2008, 2003, 2002, 2001, 1997, 1992, 1991, 1986, 1980, 1975, 1971, 1970, 1966, 1965, 1961, 1960, 1956, 1955, 1952, 1950, 1946, 1945, 1941, 1936, 1930, 1926, 1925, 1922, 1921, 1920
3107 VILLA WAY	2013, 2008, 2003, 2001, 1997, 1995, 1992, 1991, 1971, 1970, 1965, 1961, 1960, 1956, 1955, 1952, 1950, 1946, 1945, 1941, 1936, 1930, 1926, 1925, 1922, 1921, 1920
3109 NEWPORT BLVD	2013, 2008, 2003, 2002, 2001, 1997, 1995, 1992, 1991, 1986, 1980, 1975, 1971, 1970, 1965, 1961, 1960, 1956, 1955, 1952, 1950, 1946, 1945, 1941, 1936, 1930, 1926, 1925, 1922, 1921, 1920
3109 NEWPORT BLVD	2008, 2003, 2002, 2001, 1997, 1995, 1992, 1991, 1986, 1980, 1975, 1971, 1970, 1966, 1965, 1961, 1960, 1956, 1955, 1952, 1950, 1946, 1945, 1941, 1936, 1930, 1926, 1925, 1922, 1921, 1920
3109 VILLA WAY	2013, 2002, 2001, 1997, 1995, 1992, 1991, 1986, 1980, 1975, 1971, 1970, 1966, 1965, 1961, 1960, 1956, 1955, 1952, 1950, 1946, 1945, 1941, 1936, 1930, 1926, 1925, 1922, 1921, 1920
3109 VILLA WAY	2013, 2008, 2003, 2001, 1997, 1992, 1986, 1980, 1975, 1971, 1970, 1966, 1965, 1961, 1960, 1956, 1955, 1952, 1950, 1946, 1945, 1941, 1936, 1930, 1926, 1925, 1922, 1921, 1920
311 32ND	2013, 2008, 2003, 2002, 2001, 1997, 1992, 1991, 1986, 1975, 1971, 1970, 1966, 1965, 1961, 1960, 1956, 1955, 1952, 1950, 1946, 1945, 1941, 1936, 1930, 1926, 1925, 1922, 1921, 1920
311 32ND ST	2013, 2008, 2003, 2001, 1997, 1995, 1992, 1991, 1986, 1980, 1971, 1966, 1965, 1961, 1960, 1956, 1955, 1952, 1950, 1946, 1945, 1941, 1936, 1930, 1926, 1925, 1922, 1921, 1920
311 33RD ST	2013, 2008, 2003, 2001, 1997, 1995, 1992, 1986, 1980, 1971, 1965, 1961, 1960, 1956, 1952, 1950, 1946, 1945, 1941, 1936, 1930, 1926, 1925, 1922, 1921, 1920
311 33RD ST	2013, 2003, 2002, 2001, 1997, 1995, 1992, 1991, 1986, 1980, 1975, 1971, 1970, 1966, 1965, 1961, 1960, 1956, 1955, 1952, 1950, 1946, 1945, 1941, 1936, 1930, 1926, 1925, 1922, 1921, 1920
311 33RD ST WB	2013, 2008, 2003, 2002, 2001, 1997, 1995, 1992, 1991, 1986, 1980, 1975, 1971, 1970, 1965, 1961, 1960, 1956, 1955, 1952, 1950, 1946, 1945, 1941, 1936, 1930, 1926, 1925, 1922, 1921, 1920
311 34TH ST	2013, 2008, 2003, 2001, 1997, 1995, 1992, 1991, 1986, 1980, 1975, 1971, 1965, 1961, 1960, 1956, 1952, 1950, 1946, 1945, 1941, 1936, 1930, 1926, 1925, 1922, 1921, 1920
3110 N NEWPORT BLVD	2013, 2008, 2003, 2002, 2001, 1997, 1992, 1991, 1980, 1975, 1971, 1970, 1966, 1965, 1961, 1960, 1956, 1955, 1952, 1950, 1946, 1945, 1941, 1936, 1930, 1926, 1925, 1922, 1921, 1920

Address Researched	Address Not Identified in Research Source
3110 NEWPORT	2013, 2008, 2003, 2001, 1997, 1992, 1991, 1986, 1980, 1975, 1971, 1970, 1966, 1965, 1961, 1960, 1956, 1955, 1952, 1950, 1946, 1945, 1941, 1936, 1930, 1926, 1925, 1922, 1921, 1920
3110 NEWPORT BLVD	2013, 2008, 2003, 2001, 1997, 1995, 1992, 1986, 1980, 1971, 1970, 1966, 1965, 1961, 1960, 1956, 1955, 1952, 1950, 1946, 1945, 1941, 1936, 1930, 1926, 1925, 1922, 1921, 1920
3110 NEWPORT BLVD	2002, 2001, 1997, 1995, 1992, 1991, 1986, 1980, 1975, 1971, 1970, 1966, 1965, 1961, 1960, 1956, 1955, 1952, 1950, 1946, 1945, 1941, 1936, 1930, 1926, 1925, 1922, 1921, 1920
3111 VILLA WAY	2013, 2008, 2003, 2001, 1997, 1995, 1992, 1991, 1980, 1971, 1970, 1965, 1961, 1960, 1956, 1955, 1952, 1950, 1946, 1945, 1941, 1936, 1930, 1926, 1925, 1922, 1921, 1920
3112 NEWPORT BLVD	2013, 2008, 2003, 2001, 1997, 1992, 1991, 1986, 1980, 1971, 1970, 1966, 1965, 1961, 1960, 1956, 1952, 1946, 1945, 1941, 1936, 1930, 1926, 1925, 1922, 1921, 1920
3112 NEWPORT BLVD	2002, 2001, 1997, 1995, 1992, 1991, 1986, 1980, 1975, 1971, 1970, 1966, 1965, 1961, 1960, 1956, 1955, 1952, 1950, 1946, 1945, 1941, 1936, 1930, 1926, 1925, 1922, 1921, 1920
3113 NEWPORT BLVD	2013, 2008, 2003, 2002, 2001, 1997, 1995, 1992, 1991, 1986, 1980, 1975, 1971, 1970, 1966, 1965, 1961, 1960, 1956, 1952, 1946, 1945, 1941, 1936, 1930, 1926, 1925, 1922, 1921, 1920
3115 N NEWPORT BLVD	2013, 2008, 2003, 2002, 2001, 1997, 1995, 1992, 1986, 1980, 1975, 1971, 1970, 1966, 1965, 1961, 1960, 1956, 1955, 1952, 1950, 1946, 1945, 1941, 1936, 1930, 1926, 1925, 1922, 1921, 1920
3115 NEWPORT BLVD	2013, 2008, 2003, 2001, 1997, 1992, 1991, 1986, 1980, 1971, 1970, 1965, 1961, 1960, 1956, 1955, 1952, 1950, 1946, 1945, 1941, 1936, 1930, 1926, 1925, 1921, 1920
3115 NEWPORT BLVD	2013, 2008, 2002, 2001, 1997, 1995, 1992, 1991, 1986, 1980, 1975, 1971, 1970, 1966, 1965, 1961, 1960, 1956, 1955, 1952, 1950, 1946, 1945, 1941, 1936, 1930, 1926, 1925, 1922, 1921, 1920
3115 VILLA WAY	2013, 2008, 2003, 2001, 1997, 1992, 1971, 1970, 1965, 1961, 1960, 1956, 1955, 1952, 1950, 1946, 1945, 1941, 1936, 1930, 1926, 1925, 1922, 1921, 1920
3116 N NEWPORT BLVD	2013, 2008, 2003, 2002, 2001, 1997, 1995, 1992, 1986, 1975, 1971, 1970, 1966, 1965, 1961, 1960, 1956, 1955, 1952, 1950, 1946, 1945, 1941, 1936, 1930, 1926, 1925, 1922, 1921, 1920
3116 NEWPORT BLVD	2013, 2008, 2003, 2001, 1997, 1992, 1991, 1980, 1971, 1970, 1965, 1961, 1960, 1956, 1952, 1946, 1945, 1941, 1936, 1930, 1926, 1925, 1922, 1921, 1920
3116 NEWPORT BLVD	2003, 2002, 2001, 1997, 1995, 1992, 1991, 1986, 1980, 1975, 1971, 1970, 1966, 1965, 1961, 1960, 1956, 1955, 1952, 1950, 1946, 1945, 1941, 1936, 1930, 1926, 1925, 1922, 1921, 1920
3117 NEWPORT BLVD	2008, 2002, 2001, 1997, 1995, 1992, 1991, 1986, 1980, 1975, 1971, 1970, 1966, 1965, 1961, 1960, 1956, 1955, 1952, 1950, 1946, 1945, 1941, 1936, 1930, 1926, 1925, 1922, 1921, 1920
3117 NEWPORT BLVD	2013, 2008, 2003, 2001, 1997, 1995, 1992, 1991, 1986, 1980, 1975, 1971, 1970, 1966, 1965, 1961, 1960, 1956, 1955, 1952, 1950, 1946, 1945, 1941, 1936, 1930, 1926, 1925, 1922, 1921, 1920
312 32 DANZIG B	2013, 2008, 2003, 2002, 2001, 1997, 1995, 1992, 1991, 1986, 1980, 1975, 1971, 1966, 1965, 1961, 1960, 1956, 1955, 1952, 1950, 1946, 1945, 1941, 1936, 1930, 1926, 1925, 1922, 1921, 1920
312 32ND ST	2013, 2008, 2003, 2002, 2001, 1997, 1995, 1992, 1991, 1986, 1980, 1975, 1971, 1970, 1965, 1961, 1960, 1956, 1955, 1952, 1950, 1946, 1945, 1941, 1936, 1930, 1926, 1925, 1922, 1921, 1920

Address Researched	Address Not Identified in Research Source
312 33RD	2013, 2008, 2003, 2002, 2001, 1997, 1992, 1991, 1986, 1980, 1975, 1971, 1970, 1966, 1965, 1961, 1960, 1956, 1955, 1952, 1950, 1946, 1945, 1941, 1936, 1930, 1926, 1925, 1922, 1921, 1920
312 33RD ST	2013, 2008, 2003, 2001, 1997, 1995, 1992, 1991, 1986, 1980, 1971, 1970, 1965, 1961, 1960, 1956, 1952, 1950, 1946, 1945, 1941, 1936, 1930, 1926, 1925, 1922, 1921, 1920
3121 N NEWPORT BLVD	2013, 2008, 2003, 2002, 2001, 1997, 1995, 1992, 1986, 1980, 1975, 1971, 1970, 1966, 1965, 1961, 1960, 1956, 1955, 1952, 1950, 1946, 1945, 1941, 1936, 1930, 1926, 1925, 1922, 1921, 1920
3121 NEWPORT BLVD	2013, 2008, 2003, 2002, 2001, 1997, 1995, 1992, 1991, 1986, 1980, 1971, 1970, 1965, 1961, 1960, 1956, 1955, 1952, 1950, 1946, 1945, 1941, 1936, 1930, 1926, 1925, 1922, 1921, 1920
3121 NEWPORT BLVD	2008, 2002, 2001, 1997, 1995, 1992, 1991, 1986, 1980, 1975, 1971, 1970, 1966, 1965, 1961, 1960, 1956, 1955, 1952, 1950, 1946, 1945, 1941, 1936, 1930, 1926, 1925, 1922, 1921, 1920
313 32ND ST	2013, 2008, 2003, 2001, 1997, 1995, 1992, 1991, 1986, 1980, 1975, 1971, 1970, 1966, 1965, 1961, 1960, 1956, 1952, 1950, 1946, 1945, 1941, 1936, 1930, 1926, 1925, 1922, 1921, 1920
313 33RD ST	2013, 2008, 2003, 2001, 1997, 1995, 1992, 1991, 1986, 1980, 1971, 1966, 1965, 1961, 1960, 1956, 1955, 1952, 1946, 1945, 1941, 1936, 1930, 1926, 1925, 1922, 1921, 1920
313 34T	2013, 2008, 2003, 2002, 2001, 1997, 1995, 1992, 1991, 1986, 1975, 1971, 1970, 1966, 1965, 1961, 1960, 1956, 1955, 1952, 1950, 1946, 1945, 1941, 1936, 1930, 1926, 1925, 1922, 1921, 1920
313 34TH	2013, 2008, 2003, 2002, 2001, 1997, 1995, 1992, 1991, 1975, 1971, 1970, 1966, 1965, 1961, 1960, 1956, 1955, 1952, 1950, 1946, 1945, 1941, 1936, 1930, 1926, 1925, 1922, 1921, 1920
313 34TH ST	2013, 2008, 2003, 2001, 1997, 1995, 1992, 1986, 1980, 1971, 1965, 1961, 1960, 1956, 1955, 1952, 1950, 1946, 1945, 1941, 1936, 1930, 1926, 1925, 1922, 1921, 1920
314 32ND ST	2013, 2008, 2003, 2002, 2001, 1997, 1995, 1992, 1991, 1986, 1980, 1975, 1971, 1970, 1965, 1961, 1960, 1956, 1955, 1952, 1950, 1946, 1945, 1941, 1936, 1930, 1926, 1925, 1922, 1921, 1920
314 33RD ST	2013, 2008, 2003, 2001, 1997, 1995, 1992, 1986, 1980, 1975, 1971, 1965, 1961, 1960, 1956, 1952, 1946, 1945, 1941, 1936, 1930, 1926, 1925, 1922, 1921, 1920
314 33RD ST	2013, 2003, 2002, 2001, 1997, 1995, 1992, 1991, 1986, 1980, 1975, 1971, 1970, 1966, 1965, 1961, 1960, 1956, 1955, 1952, 1950, 1946, 1945, 1941, 1936, 1930, 1926, 1925, 1922, 1921, 1920
314 34TH	2013, 2008, 2003, 2002, 2001, 1997, 1992, 1991, 1975, 1971, 1970, 1966, 1965, 1961, 1960, 1956, 1955, 1952, 1950, 1946, 1945, 1941, 1936, 1930, 1926, 1925, 1922, 1921, 1920
314 34TH ST	2013, 2008, 2003, 2001, 1997, 1992, 1986, 1980, 1971, 1970, 1966, 1965, 1961, 1960, 1956, 1955, 1952, 1950, 1946, 1945, 1941, 1936, 1930, 1926, 1925, 1922, 1921, 1920
315 32ND ST	2013, 2008, 2003, 2001, 1997, 1995, 1992, 1991, 1980, 1971, 1970, 1965, 1961, 1960, 1956, 1952, 1950, 1946, 1945, 1941, 1936, 1930, 1926, 1925, 1922, 1921, 1920
315 33RD	2013, 2008, 2003, 2002, 2001, 1997, 1992, 1991, 1986, 1975, 1971, 1970, 1966, 1965, 1961, 1960, 1956, 1955, 1952, 1950, 1946, 1945, 1941, 1936, 1930, 1926, 1925, 1922, 1921, 1920
315 33RD ST	2013, 2008, 2003, 2001, 1997, 1995, 1992, 1980, 1971, 1965, 1961, 1960, 1956, 1952, 1946, 1945, 1941, 1936, 1930, 1926, 1925, 1922, 1921, 1920

Address Researched	Address Not Identified in Research Source
315 34TH	2013, 2008, 2003, 2002, 2001, 1997, 1992, 1991, 1975, 1971, 1970, 1966, 1965, 1961, 1960, 1956, 1955, 1952, 1950, 1946, 1945, 1941, 1936, 1930, 1926, 1925, 1922, 1921, 1920
315 34TH ST	2013, 2008, 2003, 2001, 1997, 1995, 1992, 1991, 1986, 1980, 1971, 1965, 1961, 1960, 1956, 1952, 1946, 1945, 1941, 1936, 1930, 1926, 1925, 1922, 1921, 1920
3150 NEWPORT	2013, 2008, 2003, 2001, 1997, 1992, 1991, 1986, 1980, 1975, 1971, 1970, 1966, 1965, 1961, 1960, 1956, 1955, 1952, 1950, 1946, 1945, 1941, 1936, 1930, 1926, 1925, 1922, 1921, 1920
3160 NEWPORT	2013, 2008, 2003, 2001, 1997, 1992, 1991, 1986, 1980, 1975, 1971, 1970, 1966, 1965, 1961, 1960, 1956, 1955, 1952, 1950, 1946, 1945, 1941, 1936, 1930, 1926, 1925, 1922, 1921, 1920
3170 NEWPORT	2013, 2008, 2003, 2001, 1997, 1995, 1992, 1991, 1986, 1980, 1975, 1971, 1970, 1966, 1965, 1961, 1960, 1956, 1955, 1952, 1950, 1946, 1945, 1941, 1936, 1930, 1926, 1925, 1922, 1921, 1920
318 32ND ST	2013, 2008, 2003, 2002, 2001, 1997, 1995, 1992, 1991, 1986, 1980, 1975, 1971, 1970, 1965, 1961, 1960, 1956, 1955, 1952, 1950, 1946, 1945, 1941, 1936, 1930, 1926, 1925, 1922, 1921, 1920
3180 NEWPORT	2013, 2008, 2003, 2001, 1997, 1995, 1992, 1991, 1986, 1980, 1975, 1971, 1970, 1966, 1965, 1961, 1960, 1956, 1955, 1952, 1950, 1946, 1945, 1941, 1936, 1930, 1926, 1925, 1922, 1921, 1920
3200 NEWPORT	2013, 2008, 2003, 2001, 1997, 1992, 1991, 1986, 1980, 1975, 1971, 1970, 1966, 1965, 1961, 1960, 1956, 1955, 1952, 1950, 1946, 1945, 1941, 1936, 1930, 1926, 1925, 1922, 1921, 1920
3201 N NEWPORT BLVD	2013, 2008, 2003, 2002, 2001, 1997, 1995, 1992, 1991, 1986, 1975, 1971, 1970, 1966, 1965, 1961, 1960, 1956, 1955, 1952, 1950, 1946, 1945, 1941, 1936, 1930, 1926, 1925, 1922, 1921, 1920
3201 NEWPORT BLVD	2013, 2008, 2003, 2001, 1997, 1992, 1991, 1980, 1971, 1970, 1965, 1961, 1960, 1956, 1955, 1952, 1950, 1946, 1945, 1941, 1936, 1930, 1926, 1925, 1922, 1921, 1920
3201 newport blvd	2013, 2008, 2003, 2001, 1997, 1992, 1991, 1971, 1970, 1965, 1961, 1960, 1956, 1955, 1952, 1950, 1946, 1945, 1941, 1936, 1930, 1926, 1925, 1922, 1921, 1920
3201 NEWPORT BLVD	2013, 2008, 2002, 2001, 1997, 1995, 1992, 1991, 1986, 1980, 1975, 1971, 1970, 1966, 1965, 1961, 1960, 1956, 1955, 1952, 1950, 1946, 1945, 1941, 1936, 1930, 1926, 1925, 1922, 1921, 1920
3201 NEWPORT BLVD	2013, 2008, 2002, 2001, 1997, 1995, 1992, 1991, 1986, 1980, 1975, 1971, 1970, 1966, 1965, 1961, 1960, 1956, 1955, 1952, 1950, 1946, 1945, 1941, 1936, 1930, 1926, 1925, 1922, 1921, 1920
3202 MARCUS AVE	2013, 2008, 2003, 2002, 2001, 1997, 1995, 1992, 1991, 1986, 1980, 1975, 1971, 1970, 1965, 1961, 1960, 1956, 1955, 1952, 1950, 1946, 1945, 1941, 1936, 1930, 1926, 1925, 1922, 1921, 1920
3203 LAKE ST	2013, 2008, 2003, 2002, 2001, 1997, 1995, 1992, 1991, 1980, 1975, 1971, 1970, 1966, 1965, 1961, 1960, 1956, 1955, 1952, 1950, 1946, 1945, 1941, 1936, 1930, 1926, 1925, 1922, 1921, 1920
3204 MARCUS AVE	2013, 2008, 2003, 2002, 2001, 1997, 1995, 1992, 1991, 1986, 1980, 1975, 1971, 1970, 1965, 1961, 1960, 1956, 1955, 1952, 1950, 1946, 1945, 1941, 1936, 1930, 1926, 1925, 1922, 1921, 1920
3206 MARCUS AVE	2013, 2008, 2003, 2002, 2001, 1997, 1992, 1986, 1971, 1970, 1965, 1961, 1960, 1956, 1955, 1952, 1950, 1946, 1945, 1941, 1936, 1930, 1926, 1925, 1922, 1921, 1920
3208 MARCUS AVE	2013, 2008, 2003, 2002, 2001, 1997, 1995, 1992, 1980, 1971, 1966, 1965, 1961, 1960, 1956, 1955, 1952, 1950, 1946, 1945, 1941, 1936, 1930, 1926, 1925, 1921, 1920

Address Researched	Address Not Identified in Research Source
3208 MARCUS AVE	2008, 2002, 2001, 1997, 1995, 1992, 1991, 1986, 1980, 1975, 1971, 1970, 1966, 1965, 1961, 1960, 1956, 1955, 1952, 1950, 1946, 1945, 1941, 1936, 1930, 1926, 1925, 1922, 1921, 1920
3210 MARCUS AVE	2013, 2003, 2002, 2001, 1997, 1995, 1992, 1991, 1986, 1980, 1975, 1971, 1970, 1966, 1965, 1961, 1960, 1956, 1955, 1952, 1950, 1946, 1945, 1941, 1936, 1930, 1926, 1925, 1922, 1921, 1920
3210 MARCUS AVE	2013, 2008, 2003, 2002, 2001, 1997, 1995, 1992, 1971, 1970, 1966, 1965, 1961, 1960, 1956, 1955, 1952, 1945, 1941, 1936, 1930, 1926, 1925, 1922, 1921, 1920
3210 NEWPORT	2013, 2008, 2003, 2001, 1997, 1995, 1992, 1991, 1986, 1980, 1975, 1971, 1970, 1966, 1965, 1961, 1960, 1956, 1955, 1952, 1950, 1946, 1945, 1941, 1936, 1930, 1926, 1925, 1922, 1921, 1920
3211 LAKE ST	2013, 2008, 2003, 2002, 2001, 1997, 1995, 1992, 1991, 1980, 1975, 1971, 1970, 1966, 1965, 1961, 1960, 1956, 1955, 1952, 1950, 1946, 1945, 1941, 1936, 1930, 1926, 1925, 1922, 1921, 1920
3212 MARCUS AVE	2013, 2008, 2003, 2002, 2001, 1997, 1995, 1992, 1986, 1971, 1965, 1961, 1960, 1956, 1955, 1952, 1950, 1946, 1945, 1941, 1936, 1930, 1926, 1925, 1922, 1921, 1920
3218 NEWPORT	2013, 2008, 2003, 2001, 1997, 1995, 1992, 1991, 1986, 1980, 1975, 1971, 1970, 1966, 1965, 1961, 1960, 1956, 1955, 1952, 1950, 1946, 1945, 1941, 1936, 1930, 1926, 1925, 1922, 1921, 1920
322 32ND ST	2013, 2008, 2003, 2002, 2001, 1997, 1995, 1992, 1991, 1986, 1980, 1975, 1971, 1970, 1965, 1961, 1960, 1956, 1952, 1950, 1946, 1945, 1941, 1936, 1930, 1926, 1925, 1922, 1921, 1920
3220 NEWPORT	2013, 2008, 2003, 2001, 1997, 1995, 1992, 1991, 1986, 1980, 1975, 1971, 1970, 1966, 1965, 1961, 1960, 1956, 1955, 1952, 1950, 1946, 1945, 1941, 1936, 1930, 1926, 1925, 1922, 1921, 1920
3224 NEWPORT BLVD	2013, 2008, 2003, 2002, 2001, 1997, 1995, 1992, 1991, 1986, 1980, 1975, 1971, 1970, 1965, 1961, 1960, 1956, 1955, 1952, 1950, 1946, 1945, 1941, 1936, 1930, 1926, 1925, 1922, 1921, 1920
3224 NEWPORT LN	2013, 2008, 2003, 2002, 2001, 1997, 1995, 1992, 1991, 1986, 1980, 1975, 1971, 1966, 1965, 1961, 1960, 1956, 1955, 1952, 1950, 1946, 1945, 1941, 1936, 1930, 1926, 1925, 1922, 1921, 1920
326 32ND ST	2013, 2008, 2003, 2001, 1997, 1995, 1992, 1991, 1986, 1980, 1975, 1971, 1965, 1961, 1960, 1956, 1952, 1950, 1946, 1945, 1941, 1936, 1930, 1926, 1925, 1922, 1921, 1920
3295 N NEWPORT BLVD	2013, 2008, 2003, 2002, 2001, 1997, 1995, 1992, 1991, 1986, 1980, 1975, 1971, 1966, 1965, 1961, 1960, 1956, 1955, 1952, 1950, 1946, 1945, 1941, 1936, 1930, 1926, 1925, 1922, 1921, 1920
3295 NEWPORT BLVD	2013, 2008, 2003, 2002, 2001, 1997, 1995, 1992, 1991, 1971, 1970, 1965, 1961, 1960, 1956, 1955, 1952, 1950, 1946, 1945, 1941, 1936, 1930, 1926, 1925, 1922, 1921, 1920
3300 MARCUS AVE	2013, 2008, 2003, 2002, 2001, 1997, 1992, 1971, 1966, 1965, 1961, 1960, 1956, 1955, 1952, 1950, 1946, 1945, 1941, 1936, 1930, 1926, 1925, 1922, 1921, 1920
3300 MARCUS AVE	2013, 2003, 2002, 2001, 1997, 1995, 1992, 1991, 1986, 1980, 1975, 1971, 1970, 1966, 1965, 1961, 1960, 1956, 1955, 1952, 1950, 1946, 1945, 1941, 1936, 1930, 1926, 1925, 1922, 1921, 1920
3300 N NEWPORT BLVD	2013, 2008, 2003, 2002, 2001, 1997, 1995, 1992, 1991, 1986, 1975, 1971, 1966, 1965, 1961, 1960, 1956, 1955, 1952, 1950, 1946, 1945, 1941, 1936, 1930, 1926, 1925, 1922, 1921, 1920
3300 NEWPORT	2013, 2008, 2003, 2002, 2001, 1997, 1992, 1991, 1986, 1980, 1975, 1971, 1970, 1966, 1965, 1961, 1960, 1956, 1955, 1952, 1950, 1946, 1945, 1941, 1936, 1930, 1926, 1925, 1922, 1921, 1920

Address Researched	Address Not Identified in Research Source
3300 NEWPORT BLVD	2013, 2008, 2003, 2001, 1997, 1992, 1991, 1986, 1980, 1975, 1971, 1970, 1965, 1961, 1960, 1956, 1952, 1946, 1945, 1941, 1936, 1930, 1926, 1925, 1922, 1921, 1920
3300 NEWPORT BLVD	2002, 2001, 1997, 1995, 1992, 1991, 1986, 1980, 1975, 1971, 1970, 1966, 1965, 1961, 1960, 1956, 1955, 1952, 1950, 1946, 1945, 1941, 1936, 1930, 1926, 1925, 1922, 1921, 1920
3301 NEWPORT BLVD	2013, 2008, 2003, 2002, 2001, 1997, 1995, 1992, 1991, 1986, 1980, 1975, 1971, 1970, 1965, 1961, 1960, 1956, 1955, 1952, 1950, 1946, 1945, 1941, 1936, 1930, 1926, 1925, 1922, 1921, 1920
3302 MARCUS AVE	2013, 2008, 2003, 2002, 2001, 1997, 1992, 1991, 1986, 1971, 1965, 1961, 1960, 1956, 1955, 1952, 1950, 1946, 1945, 1941, 1936, 1930, 1926, 1925, 1922, 1921, 1920
3303 NEWPORT BLVD	2013, 2008, 2003, 2002, 2001, 1997, 1995, 1992, 1991, 1986, 1980, 1971, 1970, 1965, 1961, 1960, 1956, 1955, 1952, 1950, 1946, 1945, 1941, 1936, 1930, 1926, 1925, 1922, 1921, 1920
3304 MARCUS AVE	2013, 2008, 2003, 2002, 2001, 1997, 1995, 1992, 1991, 1986, 1971, 1965, 1961, 1960, 1956, 1955, 1952, 1946, 1945, 1941, 1936, 1930, 1926, 1925, 1922, 1921, 1920
3305 N NEWPORT BLVD	2013, 2008, 2003, 2002, 2001, 1997, 1995, 1992, 1991, 1980, 1975, 1971, 1970, 1966, 1965, 1961, 1960, 1956, 1955, 1952, 1950, 1946, 1945, 1941, 1936, 1930, 1926, 1925, 1922, 1921, 1920
3305 NEWPORT BLVD	2013, 2008, 2003, 2001, 1997, 1992, 1991, 1986, 1980, 1971, 1965, 1961, 1960, 1956, 1955, 1952, 1950, 1946, 1945, 1941, 1936, 1930, 1926, 1925, 1922, 1921, 1920
3305 NEWPORT BLVD	2002, 2001, 1997, 1995, 1992, 1991, 1986, 1980, 1975, 1971, 1970, 1966, 1965, 1961, 1960, 1956, 1955, 1952, 1950, 1946, 1945, 1941, 1936, 1930, 1926, 1925, 1922, 1921, 1920
3305 NEWPORT LN	2013, 2008, 2003, 2002, 2001, 1997, 1992, 1991, 1986, 1980, 1975, 1971, 1970, 1966, 1965, 1961, 1960, 1956, 1955, 1952, 1950, 1946, 1945, 1941, 1936, 1930, 1926, 1925, 1922, 1921, 1920
3306 MARCUS AVE	2013, 2008, 2003, 2002, 2001, 1997, 1992, 1971, 1965, 1961, 1960, 1956, 1955, 1952, 1950, 1946, 1945, 1941, 1936, 1930, 1926, 1925, 1922, 1921, 1920
3308 MARCUS AVE	2013, 2008, 2003, 2002, 2001, 1997, 1992, 1971, 1965, 1961, 1960, 1956, 1955, 1952, 1950, 1946, 1945, 1941, 1936, 1930, 1926, 1925, 1922, 1921, 1920
3309 MARCUS AVE	2013, 2008, 2003, 2002, 2001, 1997, 1995, 1992, 1971, 1965, 1961, 1960, 1956, 1955, 1952, 1950, 1946, 1945, 1941, 1936, 1930, 1926, 1925, 1922, 1921, 1920
3310 MARCUS AVE	2013, 2008, 2003, 2002, 2001, 1997, 1995, 1992, 1971, 1965, 1961, 1960, 1956, 1955, 1952, 1950, 1946, 1945, 1941, 1936, 1930, 1926, 1925, 1922, 1921, 1920
3311 FINLEY AVE	2013, 2008, 2003, 2002, 2001, 1997, 1995, 1992, 1980, 1975, 1971, 1970, 1966, 1965, 1961, 1960, 1956, 1952, 1950, 1946, 1945, 1941, 1936, 1930, 1926, 1925, 1922, 1921, 1920
3311 MARCUS	2013, 2008, 2003, 2002, 2001, 1997, 1992, 1991, 1986, 1980, 1975, 1971, 1970, 1966, 1965, 1961, 1960, 1956, 1955, 1952, 1950, 1946, 1945, 1941, 1936, 1930, 1926, 1925, 1922, 1921, 1920
3311 MARCUS AVE	2013, 2008, 2003, 2002, 2001, 1997, 1992, 1971, 1970, 1965, 1961, 1960, 1956, 1955, 1952, 1950, 1946, 1945, 1941, 1936, 1930, 1926, 1925, 1922, 1921, 1920
3312 MARCUS AVE	2013, 2008, 2003, 2002, 2001, 1997, 1995, 1992, 1991, 1986, 1971, 1970, 1965, 1961, 1960, 1956, 1955, 1952, 1950, 1945, 1941, 1936, 1930, 1926, 1925, 1922, 1921, 1920

Address Researched	Address Not Identified in Research Source
3313 FINLEY	2013, 2008, 2003, 2002, 2001, 1997, 1995, 1992, 1991, 1986, 1980, 1975, 1971, 1970, 1965, 1961, 1960, 1956, 1955, 1952, 1950, 1946, 1945, 1941, 1936, 1930, 1926, 1925, 1922, 1921, 1920
3313 FINLEY AVE	2013, 2008, 2003, 2002, 2001, 1997, 1995, 1992, 1991, 1980, 1971, 1966, 1965, 1961, 1960, 1956, 1952, 1946, 1945, 1941, 1936, 1930, 1926, 1925, 1922, 1921, 1920
3315 NEWPORT BLVD	2013, 2008, 2003, 2001, 1997, 1995, 1992, 1991, 1980, 1975, 1971, 1970, 1966, 1965, 1961, 1960, 1956, 1955, 1952, 1950, 1946, 1945, 1941, 1936, 1930, 1926, 1925, 1922, 1921, 1920
3315 NEWPORT BLVD	2008, 2003, 2002, 2001, 1997, 1995, 1992, 1991, 1986, 1980, 1975, 1971, 1970, 1966, 1965, 1961, 1960, 1956, 1955, 1952, 1950, 1946, 1945, 1941, 1936, 1930, 1926, 1925, 1922, 1921, 1920
3315 NEWPORT CIR	2013, 2008, 2003, 2002, 2001, 1997, 1992, 1991, 1986, 1980, 1975, 1971, 1970, 1966, 1965, 1961, 1960, 1956, 1955, 1952, 1950, 1946, 1945, 1941, 1936, 1930, 1926, 1925, 1922, 1921, 1920
3325 NEWPORT BLVD	2013, 2008, 2003, 2001, 1997, 1992, 1991, 1986, 1980, 1971, 1966, 1965, 1961, 1960, 1956, 1955, 1952, 1950, 1946, 1945, 1941, 1936, 1930, 1926, 1925, 1922, 1921, 1920
3325 NEWPORT BLVD	2002, 2001, 1997, 1995, 1992, 1991, 1986, 1980, 1975, 1971, 1970, 1966, 1965, 1961, 1960, 1956, 1955, 1952, 1950, 1946, 1945, 1941, 1936, 1930, 1926, 1925, 1922, 1921, 1920
3333 N NEWPORT BLVD	2013, 2008, 2003, 2002, 2001, 1997, 1995, 1992, 1980, 1975, 1971, 1970, 1966, 1965, 1961, 1960, 1956, 1955, 1952, 1950, 1946, 1945, 1941, 1936, 1930, 1926, 1925, 1922, 1921, 1920
3333 NEWPORT BLVD	2013, 2008, 2003, 2001, 1997, 1992, 1991, 1986, 1980, 1971, 1970, 1966, 1965, 1961, 1960, 1956, 1955, 1952, 1950, 1946, 1945, 1941, 1936, 1930, 1926, 1925, 1922, 1921, 1920
3333 NEWPORT BLVD	2002, 2001, 1997, 1995, 1992, 1991, 1986, 1980, 1975, 1971, 1970, 1966, 1965, 1961, 1960, 1956, 1955, 1952, 1950, 1946, 1945, 1941, 1936, 1930, 1926, 1925, 1922, 1921, 1920
3337 N NEWPORT BLVD	2013, 2008, 2003, 2002, 2001, 1997, 1995, 1992, 1986, 1980, 1975, 1971, 1970, 1966, 1965, 1961, 1960, 1956, 1955, 1952, 1950, 1946, 1945, 1941, 1936, 1930, 1926, 1925, 1922, 1921, 1920
3337 NEWPORT BLVD	2013, 2008, 2003, 2001, 1997, 1992, 1991, 1986, 1980, 1971, 1970, 1966, 1965, 1961, 1960, 1956, 1955, 1952, 1950, 1946, 1945, 1941, 1936, 1930, 1926, 1925, 1922, 1921, 1920
3337 NEWPORT BLVD	2002, 2001, 1997, 1995, 1992, 1991, 1986, 1980, 1975, 1971, 1970, 1966, 1965, 1961, 1960, 1956, 1955, 1952, 1950, 1946, 1945, 1941, 1936, 1930, 1926, 1925, 1922, 1921, 1920
3341 N NEWPORT BLVD	2013, 2008, 2003, 2002, 2001, 1997, 1995, 1992, 1986, 1980, 1975, 1971, 1970, 1966, 1965, 1961, 1960, 1956, 1955, 1952, 1950, 1946, 1945, 1941, 1936, 1930, 1926, 1925, 1922, 1921, 1920
3341 NEWPORT BLVD	2013, 2008, 2003, 2001, 1997, 1995, 1992, 1991, 1986, 1980, 1971, 1970, 1965, 1961, 1960, 1956, 1955, 1952, 1950, 1946, 1945, 1941, 1936, 1930, 1926, 1925, 1922, 1921, 1920
3341 NEWPORT BLVD	2003, 2002, 2001, 1997, 1995, 1992, 1991, 1986, 1980, 1975, 1971, 1970, 1966, 1965, 1961, 1960, 1956, 1955, 1952, 1950, 1946, 1945, 1941, 1936, 1930, 1926, 1925, 1922, 1921, 1920
3341 NEWPORT LN	2013, 2008, 2003, 2002, 2001, 1997, 1992, 1991, 1986, 1980, 1975, 1971, 1970, 1966, 1965, 1961, 1960, 1956, 1955, 1952, 1950, 1946, 1945, 1941, 1936, 1930, 1926, 1925, 1922, 1921, 1920

Address Researched	Address Not Identified in Research Source
3345 N NEWPORT BLVD	2013, 2008, 2003, 2002, 2001, 1997, 1995, 1992, 1975, 1971, 1966, 1965, 1961, 1960, 1956, 1955, 1952, 1950, 1946, 1945, 1941, 1936, 1930, 1926, 1925, 1922, 1921, 1920
3345 NEWPORT BLVD	2013, 2008, 2003, 2001, 1997, 1992, 1991, 1971, 1965, 1961, 1960, 1956, 1955, 1952, 1950, 1946, 1945, 1941, 1936, 1930, 1926, 1925, 1922, 1921, 1920
3345 NEWPORT BLVD	2002, 2001, 1997, 1995, 1992, 1991, 1986, 1980, 1975, 1971, 1970, 1966, 1965, 1961, 1960, 1956, 1955, 1952, 1950, 1946, 1945, 1941, 1936, 1930, 1926, 1925, 1922, 1921, 1920
3345 NEWPORT CIR	2013, 2008, 2003, 2002, 2001, 1997, 1992, 1991, 1986, 1980, 1975, 1971, 1970, 1966, 1965, 1961, 1960, 1956, 1955, 1952, 1950, 1946, 1945, 1941, 1936, 1930, 1926, 1925, 1922, 1921, 1920
3345 NEWPORT LN	2013, 2008, 2003, 2002, 2001, 1997, 1992, 1991, 1986, 1980, 1975, 1971, 1970, 1966, 1965, 1961, 1960, 1956, 1955, 1952, 1950, 1946, 1945, 1941, 1936, 1930, 1926, 1925, 1922, 1921, 1920
3350 NEWPORT	2013, 2008, 2003, 2001, 1997, 1992, 1991, 1986, 1980, 1975, 1971, 1970, 1966, 1965, 1961, 1960, 1956, 1955, 1952, 1950, 1946, 1945, 1941, 1936, 1930, 1926, 1925, 1922, 1921, 1920
3378 OPORTO	2013, 2008, 2003, 2002, 2001, 1997, 1995, 1992, 1991, 1975, 1971, 1970, 1966, 1965, 1961, 1960, 1956, 1955, 1952, 1950, 1946, 1945, 1941, 1936, 1930, 1926, 1925, 1922, 1921, 1920
3378 VIA OPORTO	2013, 2008, 2003, 2002, 2001, 1997, 1995, 1992, 1991, 1986, 1980, 1975, 1971, 1966, 1965, 1961, 1960, 1956, 1955, 1952, 1950, 1946, 1945, 1941, 1936, 1930, 1926, 1925, 1922, 1921, 1920
3400 MARCUS AVE	2013, 2008, 2003, 2002, 2001, 1997, 1992, 1971, 1965, 1961, 1960, 1956, 1955, 1952, 1950, 1946, 1945, 1941, 1936, 1930, 1926, 1925, 1922, 1921, 1920
3400 NEWPORT AVE	2013, 2008, 2003, 2002, 2001, 1997, 1995, 1992, 1991, 1986, 1975, 1971, 1970, 1966, 1965, 1961, 1960, 1956, 1955, 1952, 1950, 1946, 1945, 1941, 1936, 1930, 1926, 1925, 1922, 1921, 1920
3401 FINLEY	2013, 2008, 2003, 2002, 2001, 1997, 1995, 1992, 1991, 1986, 1980, 1975, 1971, 1970, 1965, 1961, 1960, 1956, 1955, 1952, 1950, 1946, 1945, 1941, 1936, 1930, 1926, 1925, 1922, 1921, 1920
3401 FINLEY AVE	2013, 2008, 2003, 2001, 1997, 1992, 1980, 1971, 1966, 1965, 1961, 1960, 1956, 1952, 1945, 1941, 1936, 1930, 1926, 1925, 1922, 1921, 1920
3401 newport blvd	2013, 2008, 2003, 2001, 1997, 1992, 1991, 1986, 1980, 1975, 1971, 1970, 1965, 1961, 1960, 1956, 1955, 1952, 1950, 1946, 1945, 1941, 1936, 1930, 1926, 1925, 1922, 1921, 1920
3401 NEWPORT BLVD	2013, 2008, 2003, 2001, 1997, 1992, 1991, 1986, 1980, 1975, 1971, 1970, 1965, 1961, 1960, 1956, 1955, 1952, 1950, 1946, 1945, 1941, 1936, 1930, 1926, 1925, 1922, 1921, 1920
3401 NEWPORT BLVD	2002, 2001, 1997, 1995, 1992, 1991, 1986, 1980, 1975, 1971, 1970, 1966, 1965, 1961, 1960, 1956, 1955, 1952, 1950, 1946, 1945, 1941, 1936, 1930, 1926, 1925, 1922, 1921, 1920
3401 NEWPORT BLVD	2002, 2001, 1997, 1995, 1992, 1991, 1986, 1980, 1975, 1971, 1970, 1966, 1965, 1961, 1960, 1956, 1955, 1952, 1950, 1946, 1945, 1941, 1936, 1930, 1926, 1925, 1922, 1921, 1920
3402 MARCUS AVE	2013, 2008, 2003, 2002, 2001, 1997, 1995, 1992, 1991, 1980, 1971, 1970, 1965, 1961, 1960, 1956, 1955, 1952, 1950, 1946, 1945, 1941, 1936, 1930, 1926, 1925, 1922, 1921, 1920
3403 FINLEY	2013, 2008, 2003, 2002, 2001, 1997, 1995, 1992, 1991, 1986, 1980, 1975, 1971, 1970, 1965, 1961, 1960, 1956, 1955, 1952, 1950, 1946, 1945, 1941, 1936, 1930, 1926, 1925, 1922, 1921, 1920

Address Researched	Address Not Identified in Research Source
3403 FINLEY AVE	2013, 2008, 2003, 2001, 1997, 1995, 1992, 1991, 1971, 1966, 1965, 1961, 1960, 1956, 1952, 1945, 1941, 1936, 1930, 1926, 1925, 1922, 1921, 1920
3404 MARCUS AVE	2013, 2008, 2003, 2002, 2001, 1997, 1995, 1992, 1991, 1986, 1971, 1965, 1961, 1960, 1956, 1955, 1952, 1950, 1946, 1945, 1941, 1936, 1930, 1926, 1925, 1922, 1921, 1920
3405 FINLEY AVE	2013, 2008, 2003, 2001, 1997, 1992, 1971, 1966, 1965, 1961, 1960, 1956, 1955, 1952, 1950, 1945, 1941, 1936, 1930, 1926, 1925, 1922, 1921, 1920
3405 FINLEY AVE	2013, 2008, 2002, 2001, 1997, 1995, 1992, 1991, 1986, 1980, 1975, 1971, 1970, 1966, 1965, 1961, 1960, 1956, 1955, 1952, 1950, 1946, 1945, 1941, 1936, 1930, 1926, 1925, 1922, 1921, 1920
3405 NEWPORT BLVD	2003, 2002, 2001, 1997, 1995, 1992, 1991, 1986, 1980, 1975, 1971, 1970, 1966, 1965, 1961, 1960, 1956, 1955, 1952, 1950, 1946, 1945, 1941, 1936, 1930, 1926, 1925, 1922, 1921, 1920
3405 NEWPORT BLVD	2013, 2008, 2003, 2001, 1997, 1992, 1991, 1986, 1980, 1971, 1970, 1965, 1961, 1960, 1956, 1955, 1952, 1946, 1945, 1941, 1936, 1930, 1926, 1925, 1922, 1921, 1920
3406 MARCUS AVE	2013, 2008, 2003, 2002, 2001, 1997, 1995, 1992, 1991, 1971, 1965, 1961, 1960, 1956, 1955, 1952, 1946, 1945, 1941, 1936, 1930, 1926, 1925, 1922, 1921, 1920
3407 FINLEY AVE	2013, 2008, 2003, 2001, 1997, 1995, 1992, 1991, 1986, 1980, 1971, 1970, 1966, 1965, 1961, 1960, 1956, 1955, 1952, 1950, 1946, 1945, 1941, 1936, 1930, 1926, 1925, 1922, 1921, 1920
3408 MARCUS AVE	2013, 2008, 2003, 2002, 2001, 1997, 1995, 1992, 1991, 1986, 1971, 1966, 1965, 1961, 1960, 1956, 1955, 1952, 1950, 1946, 1945, 1941, 1936, 1930, 1926, 1925, 1922, 1921, 1920
3409 FINLEY	2013, 2008, 2003, 2002, 2001, 1997, 1995, 1992, 1991, 1986, 1980, 1975, 1971, 1970, 1965, 1961, 1960, 1956, 1955, 1952, 1950, 1946, 1945, 1941, 1936, 1930, 1926, 1925, 1922, 1921, 1920
3409 FINLEY AVE	2013, 2008, 2003, 2001, 1997, 1995, 1992, 1991, 1986, 1971, 1966, 1965, 1961, 1960, 1956, 1952, 1950, 1945, 1941, 1936, 1930, 1926, 1925, 1922, 1921, 1920
3409 N NEWPORT BLVD	2013, 2008, 2003, 2002, 2001, 1997, 1995, 1992, 1975, 1971, 1970, 1966, 1965, 1961, 1960, 1956, 1955, 1952, 1950, 1946, 1945, 1941, 1936, 1930, 1926, 1925, 1922, 1921, 1920
3409 NEWPORT BLVD	2013, 2008, 2003, 2001, 1997, 1995, 1992, 1991, 1986, 1980, 1975, 1971, 1970, 1965, 1961, 1960, 1956, 1955, 1952, 1946, 1945, 1941, 1936, 1930, 1926, 1925, 1922, 1921, 1920
3409 NEWPORT BLVD	2002, 2001, 1997, 1995, 1992, 1991, 1986, 1980, 1975, 1971, 1970, 1966, 1965, 1961, 1960, 1956, 1955, 1952, 1950, 1946, 1945, 1941, 1936, 1930, 1926, 1925, 1922, 1921, 1920
3410 MARCUS AVE	2013, 2008, 2003, 2002, 2001, 1997, 1992, 1986, 1971, 1965, 1961, 1960, 1956, 1952, 1946, 1945, 1941, 1936, 1930, 1926, 1925, 1922, 1921, 1920
3411 FINLEY	2013, 2008, 2003, 2002, 2001, 1997, 1995, 1992, 1991, 1986, 1980, 1975, 1971, 1970, 1965, 1961, 1960, 1956, 1955, 1952, 1950, 1946, 1945, 1941, 1936, 1930, 1926, 1925, 1922, 1921, 1920
3411 FINLEY AVE	2013, 2008, 2003, 2001, 1997, 1995, 1992, 1991, 1986, 1980, 1975, 1971, 1966, 1965, 1961, 1960, 1956, 1952, 1946, 1945, 1941, 1936, 1930, 1926, 1925, 1922, 1921, 1920
3411 N NEWPORT BLVD	2013, 2008, 2003, 2002, 2001, 1997, 1995, 1992, 1986, 1980, 1975, 1971, 1970, 1966, 1965, 1961, 1960, 1956, 1955, 1952, 1950, 1946, 1945, 1941, 1936, 1930, 1926, 1925, 1922, 1921, 1920
3411 NEWPORT BLVD	2013, 2008, 2003, 2001, 1997, 1995, 1992, 1991, 1980, 1971, 1970, 1965, 1961, 1960, 1956, 1952, 1946, 1945, 1941, 1936, 1930, 1926, 1925, 1922, 1921, 1920

Address Researched	Address Not Identified in Research Source
3411 NEWPORT BLVD	2002, 2001, 1997, 1995, 1992, 1991, 1986, 1980, 1975, 1971, 1970, 1966, 1965, 1961, 1960, 1956, 1955, 1952, 1950, 1946, 1945, 1941, 1936, 1930, 1926, 1925, 1922, 1921, 1920
3411 NEWPORT CIR	2013, 2008, 2003, 2002, 2001, 1997, 1992, 1991, 1986, 1980, 1975, 1971, 1970, 1966, 1965, 1961, 1960, 1956, 1955, 1952, 1950, 1946, 1945, 1941, 1936, 1930, 1926, 1925, 1922, 1921, 1920
3412 MARCUS AVE	2013, 2008, 2003, 2002, 2001, 1997, 1995, 1992, 1991, 1986, 1971, 1965, 1961, 1960, 1956, 1955, 1952, 1945, 1941, 1936, 1930, 1926, 1925, 1922, 1921, 1920
3412 MARCUS AVE E	2013, 2008, 2003, 2002, 2001, 1997, 1995, 1992, 1991, 1986, 1980, 1975, 1971, 1966, 1965, 1961, 1960, 1956, 1955, 1952, 1950, 1946, 1945, 1941, 1936, 1930, 1926, 1925, 1922, 1921, 1920
3413 FINLEY	2013, 2008, 2003, 2002, 2001, 1997, 1995, 1992, 1991, 1986, 1980, 1975, 1971, 1970, 1965, 1961, 1960, 1956, 1955, 1952, 1950, 1946, 1945, 1941, 1936, 1930, 1926, 1925, 1922, 1921, 1920
3413 FINLEY AVE	2013, 2008, 2003, 2001, 1997, 1995, 1992, 1980, 1971, 1966, 1965, 1961, 1960, 1956, 1952, 1950, 1946, 1945, 1941, 1936, 1930, 1926, 1925, 1922, 1921, 1920
3413 N NEWPORT BLVD	2013, 2008, 2003, 2002, 2001, 1997, 1995, 1992, 1986, 1980, 1975, 1971, 1970, 1966, 1965, 1961, 1960, 1956, 1955, 1952, 1950, 1946, 1945, 1941, 1936, 1930, 1926, 1925, 1922, 1921, 1920
3413 NEWPORT BLVD	2013, 2008, 2003, 2001, 1997, 1995, 1992, 1991, 1986, 1980, 1975, 1971, 1970, 1966, 1965, 1961, 1960, 1956, 1955, 1952, 1946, 1945, 1941, 1936, 1930, 1926, 1925, 1922, 1921, 1920
3413 NEWPORT BLVD	2003, 2002, 2001, 1997, 1995, 1992, 1991, 1986, 1980, 1975, 1971, 1970, 1966, 1965, 1961, 1960, 1956, 1955, 1952, 1950, 1946, 1945, 1941, 1936, 1930, 1926, 1925, 1922, 1921, 1920
3415 NEWPORT BLVD	2013, 2008, 2002, 2001, 1997, 1995, 1992, 1991, 1986, 1980, 1975, 1971, 1970, 1966, 1965, 1961, 1960, 1956, 1955, 1952, 1950, 1946, 1945, 1941, 1936, 1930, 1926, 1925, 1922, 1921, 1920
3415 NEWPORT BLVD	2013, 2008, 2003, 2001, 1997, 1995, 1992, 1991, 1986, 1980, 1971, 1970, 1965, 1961, 1960, 1956, 1955, 1952, 1946, 1945, 1941, 1936, 1930, 1926, 1925, 1922, 1921, 1920
3415 NEWPORT CIR	2013, 2008, 2003, 2002, 2001, 1997, 1992, 1991, 1986, 1980, 1975, 1971, 1970, 1966, 1965, 1961, 1960, 1956, 1955, 1952, 1950, 1946, 1945, 1941, 1936, 1930, 1926, 1925, 1922, 1921, 1920
3417 NEWPORT BLVD	2013, 2008, 2003, 2001, 1997, 1992, 1991, 1980, 1975, 1971, 1970, 1965, 1961, 1960, 1956, 1955, 1952, 1950, 1946, 1945, 1941, 1936, 1930, 1926, 1925, 1922, 1921, 1920
3417 NEWPORT BLVD	2008, 2002, 2001, 1997, 1995, 1992, 1991, 1986, 1980, 1975, 1971, 1970, 1966, 1965, 1961, 1960, 1956, 1955, 1952, 1950, 1946, 1945, 1941, 1936, 1930, 1926, 1925, 1922, 1921, 1920
3419 N NEWPORT BLVD	2013, 2008, 2003, 2002, 2001, 1997, 1995, 1992, 1991, 1986, 1980, 1975, 1971, 1970, 1966, 1965, 1961, 1960, 1956, 1952, 1950, 1946, 1945, 1941, 1936, 1930, 1926, 1925, 1922, 1921, 1920
3421 N NEWPORT BLVD	2013, 2008, 2003, 2002, 2001, 1997, 1995, 1992, 1980, 1975, 1971, 1970, 1966, 1965, 1961, 1960, 1956, 1955, 1952, 1950, 1946, 1945, 1941, 1936, 1930, 1926, 1925, 1922, 1921, 1920
3421 NEWPORT AVE	2013, 2008, 2003, 2002, 2001, 1997, 1992, 1991, 1986, 1980, 1975, 1971, 1970, 1966, 1965, 1961, 1960, 1956, 1955, 1952, 1950, 1946, 1945, 1941, 1936, 1930, 1926, 1925, 1922, 1921, 1920
3421 NEWPORT BLVD	2013, 2008, 2003, 2001, 1997, 1995, 1992, 1991, 1986, 1971, 1970, 1965, 1961, 1960, 1956, 1955, 1952, 1950, 1946, 1945, 1941, 1936, 1930, 1926, 1925, 1922, 1921, 1920

Address Researched	Address Not Identified in Research Source
3421 NEWPORT BLVD	2013, 2008, 2002, 2001, 1997, 1995, 1992, 1991, 1986, 1980, 1975, 1971, 1970, 1966, 1965, 1961, 1960, 1956, 1955, 1952, 1950, 1946, 1945, 1941, 1936, 1930, 1926, 1925, 1922, 1921, 1920
3433 VIA LIDO	2013, 2008, 2003, 2002, 2001, 1997, 1995, 1992, 1991, 1986, 1980, 1975, 1971, 1966, 1965, 1961, 1960, 1956, 1955, 1952, 1950, 1946, 1945, 1941, 1936, 1930, 1926, 1925, 1922, 1921, 1920
3434 LIDO	2013, 2008, 2003, 2002, 2001, 1997, 1995, 1992, 1991, 1986, 1975, 1971, 1970, 1966, 1965, 1961, 1960, 1956, 1955, 1952, 1950, 1946, 1945, 1941, 1936, 1930, 1926, 1925, 1922, 1921, 1920
3444 VIA LIDO	2013, 2008, 2003, 2002, 2001, 1997, 1995, 1992, 1991, 1986, 1980, 1975, 1971, 1966, 1965, 1961, 1960, 1956, 1955, 1952, 1950, 1946, 1945, 1941, 1936, 1930, 1926, 1925, 1922, 1921, 1920
347 34TH ST	2013, 2008, 2003, 2001, 1997, 1995, 1992, 1991, 1986, 1980, 1975, 1971, 1970, 1966, 1965, 1961, 1960, 1956, 1955, 1952, 1950, 1946, 1945, 1941, 1936, 1930, 1926, 1925, 1922, 1921, 1920
3471 V OL LIDO	2013, 2008, 2003, 2002, 2001, 1997, 1995, 1992, 1986, 1980, 1975, 1971, 1970, 1966, 1965, 1961, 1960, 1956, 1955, 1952, 1950, 1946, 1945, 1941, 1936, 1930, 1926, 1925, 1922, 1921, 1920
3475 LIDO NEWPORT BEACH	2013, 2008, 2003, 2002, 2001, 1997, 1995, 1992, 1991, 1986, 1980, 1971, 1970, 1966, 1965, 1961, 1960, 1956, 1955, 1952, 1950, 1946, 1945, 1941, 1936, 1930, 1926, 1925, 1922, 1921, 1920
3475 VIA LADO	2013, 2008, 2003, 2002, 2001, 1997, 1995, 1992, 1991, 1986, 1980, 1975, 1971, 1966, 1965, 1961, 1960, 1956, 1955, 1952, 1950, 1946, 1945, 1941, 1936, 1930, 1926, 1925, 1922, 1921, 1920
3500 MARCUS AVE	2013, 2008, 2003, 2002, 2001, 1997, 1992, 1991, 1986, 1971, 1965, 1961, 1960, 1956, 1955, 1952, 1950, 1946, 1945, 1941, 1936, 1930, 1926, 1925, 1922, 1921, 1920
3501 FINLEY AVE	2013, 2008, 2003, 2001, 1997, 1995, 1992, 1991, 1986, 1980, 1975, 1971, 1966, 1965, 1961, 1960, 1956, 1952, 1946, 1945, 1941, 1936, 1930, 1926, 1925, 1922, 1921, 1920
3501 MARCUS AVE	2013, 2008, 2003, 2002, 2001, 1997, 1995, 1992, 1971, 1970, 1966, 1965, 1961, 1960, 1956, 1955, 1952, 1950, 1946, 1945, 1941, 1936, 1930, 1926, 1925, 1922, 1921, 1920
3502 MARCUS AVE	2013, 2008, 2003, 2002, 2001, 1997, 1992, 1971, 1965, 1961, 1960, 1956, 1955, 1952, 1950, 1945, 1941, 1936, 1930, 1926, 1925, 1922, 1921, 1920
3503 FINLEY	2013, 2008, 2003, 2002, 2001, 1997, 1995, 1992, 1991, 1986, 1980, 1975, 1971, 1970, 1965, 1961, 1960, 1956, 1955, 1952, 1950, 1946, 1945, 1941, 1936, 1930, 1926, 1925, 1922, 1921, 1920
3503 FINLEY AVE	2013, 2008, 2003, 2001, 1997, 1995, 1992, 1991, 1986, 1980, 1975, 1971, 1966, 1965, 1961, 1960, 1956, 1955, 1952, 1950, 1946, 1945, 1941, 1936, 1930, 1926, 1925, 1922, 1921, 1920
3504 MARCUS AVE	2013, 2008, 2003, 2002, 2001, 1997, 1995, 1992, 1991, 1971, 1970, 1965, 1961, 1960, 1956, 1955, 1952, 1945, 1941, 1936, 1930, 1926, 1925, 1922, 1921, 1920
3505 FINLEY AVE	2013, 2003, 2002, 2001, 1997, 1995, 1992, 1991, 1986, 1980, 1975, 1971, 1970, 1966, 1965, 1961, 1960, 1956, 1955, 1952, 1950, 1946, 1945, 1941, 1936, 1930, 1926, 1925, 1922, 1921, 1920
3505 MARCUS AVE	2013, 2008, 2003, 2002, 2001, 1997, 1992, 1991, 1980, 1971, 1970, 1965, 1961, 1960, 1956, 1955, 1952, 1950, 1946, 1945, 1941, 1936, 1930, 1926, 1925, 1922, 1921, 1920
351 33RD ST	2013, 2008, 2003, 2001, 1997, 1995, 1992, 1991, 1986, 1980, 1975, 1971, 1970, 1966, 1965, 1961, 1960, 1956, 1955, 1952, 1950, 1946, 1945, 1941, 1936, 1930, 1926, 1925, 1922, 1921, 1920

Address Researched	Address Not Identified in Research Source
352 34TH ST	2013, 2008, 2003, 2001, 1997, 1995, 1992, 1991, 1986, 1980, 1975, 1971, 1970, 1966, 1965, 1961, 1960, 1956, 1955, 1952, 1950, 1946, 1945, 1941, 1936, 1930, 1926, 1925, 1922, 1921, 1920
3531 NEWPORT BLVD	2013, 2008, 2003, 2002, 2001, 1997, 1995, 1992, 1991, 1986, 1971, 1970, 1965, 1961, 1960, 1956, 1955, 1952, 1950, 1946, 1945, 1941, 1936, 1930, 1926, 1925, 1922, 1921, 1920
3586 N NEWPORT BLVD	2013, 2008, 2003, 2002, 2001, 1997, 1995, 1992, 1991, 1986, 1975, 1971, 1970, 1966, 1965, 1961, 1960, 1956, 1955, 1952, 1950, 1946, 1945, 1941, 1936, 1930, 1926, 1925, 1922, 1921, 1920
393 35TH ST	2013, 2008, 2003, 2001, 1997, 1995, 1992, 1991, 1986, 1980, 1975, 1971, 1970, 1966, 1965, 1961, 1960, 1956, 1955, 1952, 1950, 1946, 1945, 1941, 1936, 1930, 1926, 1925, 1922, 1921, 1920
399 35TH ST	2013, 2008, 2003, 2001, 1997, 1995, 1992, 1991, 1986, 1980, 1975, 1971, 1970, 1966, 1965, 1961, 1960, 1956, 1955, 1952, 1950, 1946, 1945, 1941, 1936, 1930, 1926, 1925, 1922, 1921, 1920
400 31ST	2013, 2008, 2003, 2002, 2001, 1997, 1995, 1992, 1991, 1986, 1980, 1975, 1971, 1970, 1966, 1965, 1961, 1960, 1956, 1952, 1950, 1946, 1945, 1941, 1936, 1930, 1926, 1925, 1922, 1921, 1920
400 31ST ST	2013, 2008, 2003, 2002, 2001, 1997, 1995, 1992, 1991, 1986, 1980, 1975, 1971, 1970, 1966, 1965, 1961, 1960, 1956, 1952, 1946, 1945, 1941, 1936, 1930, 1926, 1925, 1922, 1921, 1920
400 CLUBHOUSE AVE	2013, 2008, 2003, 2002, 2001, 1997, 1992, 1980, 1971, 1970, 1966, 1965, 1961, 1960, 1956, 1955, 1952, 1946, 1945, 1941, 1936, 1930, 1926, 1925, 1922, 1921, 1920
400 CLUBHOUSE AVE	2013, 2003, 2002, 2001, 1997, 1995, 1992, 1991, 1986, 1980, 1975, 1971, 1970, 1966, 1965, 1961, 1960, 1956, 1955, 1952, 1950, 1946, 1945, 1941, 1936, 1930, 1926, 1925, 1922, 1921, 1920
400 CLUBHOUSE DR	2013, 2008, 2003, 2002, 2001, 1997, 1995, 1992, 1991, 1986, 1980, 1975, 1971, 1970, 1966, 1965, 1961, 1960, 1956, 1952, 1950, 1946, 1945, 1941, 1936, 1930, 1926, 1925, 1922, 1921, 1920
400 CLUBHOUSE LN	2013, 2008, 2003, 2002, 2001, 1997, 1995, 1992, 1991, 1986, 1980, 1975, 1971, 1965, 1961, 1960, 1956, 1955, 1952, 1950, 1946, 1945, 1941, 1936, 1930, 1926, 1925, 1922, 1921, 1920
402 31ST ST	2013, 2008, 2003, 2002, 2001, 1997, 1995, 1992, 1991, 1986, 1980, 1975, 1971, 1970, 1965, 1961, 1960, 1956, 1955, 1952, 1950, 1946, 1945, 1941, 1936, 1930, 1926, 1925, 1922, 1921, 1920
402 CLUB HOUSE AVE	2013, 2008, 2003, 2001, 1997, 1995, 1992, 1991, 1986, 1980, 1975, 1971, 1970, 1966, 1965, 1961, 1960, 1956, 1955, 1952, 1950, 1946, 1945, 1941, 1936, 1930, 1926, 1925, 1922, 1921, 1920
402 CLUBHOUSE AVE	2013, 2008, 2003, 2002, 2001, 1997, 1995, 1992, 1991, 1986, 1975, 1971, 1970, 1966, 1965, 1961, 1960, 1956, 1955, 1952, 1950, 1946, 1945, 1941, 1936, 1930, 1926, 1925, 1922, 1921, 1920
402 CLUBHOUSE DR	2013, 2008, 2003, 2002, 2001, 1997, 1995, 1992, 1991, 1986, 1980, 1975, 1971, 1970, 1966, 1965, 1961, 1960, 1956, 1952, 1950, 1946, 1945, 1941, 1936, 1930, 1926, 1925, 1922, 1921, 1920
402 CLUBHOUSE LN	2013, 2008, 2003, 2002, 2001, 1997, 1995, 1992, 1991, 1986, 1980, 1975, 1971, 1970, 1965, 1961, 1960, 1956, 1955, 1952, 1950, 1946, 1945, 1941, 1936, 1930, 1926, 1925, 1922, 1921, 1920
404 32nd St	2013, 2008, 2003, 2002, 2001, 1997, 1995, 1992, 1991, 1986, 1980, 1975, 1971, 1970, 1966, 1965, 1961, 1960, 1956, 1955, 1952, 1950, 1946, 1945, 1941, 1936, 1930, 1926, 1925, 1922, 1921, 1920

Address Researched	Address Not Identified in Research Source
404 32ND ST	2013, 2008, 2002, 2001, 1997, 1995, 1992, 1991, 1986, 1980, 1975, 1971, 1970, 1966, 1965, 1961, 1960, 1956, 1955, 1952, 1950, 1946, 1945, 1941, 1936, 1930, 1926, 1925, 1922, 1921, 1920
404 CLUB HOUSE AVE	2013, 2008, 2003, 2001, 1997, 1995, 1992, 1991, 1986, 1980, 1975, 1971, 1970, 1966, 1965, 1961, 1960, 1956, 1955, 1952, 1950, 1946, 1945, 1941, 1936, 1930, 1926, 1925, 1922, 1921, 1920
404 CLUBHOUSE AVE	2013, 2008, 2003, 2002, 2001, 1997, 1995, 1992, 1991, 1986, 1971, 1970, 1965, 1961, 1960, 1956, 1955, 1952, 1950, 1945, 1941, 1936, 1930, 1926, 1925, 1922, 1921, 1920
404 CLUBHOUSE DR	2013, 2008, 2003, 2002, 2001, 1997, 1995, 1992, 1991, 1986, 1980, 1975, 1971, 1970, 1966, 1965, 1961, 1960, 1956, 1952, 1950, 1946, 1945, 1941, 1936, 1930, 1926, 1925, 1922, 1921, 1920
405 CLUB HOUSE AVE	2013, 2008, 2003, 2001, 1997, 1995, 1992, 1991, 1986, 1980, 1975, 1971, 1970, 1966, 1965, 1961, 1960, 1956, 1955, 1952, 1950, 1946, 1945, 1941, 1936, 1930, 1926, 1925, 1922, 1921, 1920
405 CLUBHOUSE AVE	2013, 2008, 2003, 2002, 2001, 1997, 1992, 1975, 1971, 1970, 1965, 1961, 1960, 1956, 1955, 1952, 1946, 1945, 1941, 1936, 1930, 1926, 1925, 1922, 1921, 1920
405 CLUBHOUSE LN	2013, 2008, 2003, 2002, 2001, 1997, 1995, 1992, 1991, 1986, 1980, 1975, 1971, 1966, 1965, 1961, 1960, 1956, 1955, 1952, 1950, 1946, 1945, 1941, 1936, 1930, 1926, 1925, 1922, 1921, 1920
406 32nd st	2013, 2008, 2003, 2002, 2001, 1997, 1995, 1992, 1991, 1986, 1980, 1975, 1971, 1970, 1966, 1965, 1961, 1960, 1956, 1955, 1952, 1950, 1946, 1945, 1941, 1936, 1930, 1926, 1925, 1922, 1921, 1920
406 32ND ST	2002, 2001, 1997, 1995, 1992, 1991, 1986, 1980, 1975, 1971, 1970, 1966, 1965, 1961, 1960, 1956, 1955, 1952, 1950, 1946, 1945, 1941, 1936, 1930, 1926, 1925, 1922, 1921, 1920
406 CLUBHOUSE AVE	2013, 2008, 2003, 2002, 2001, 1997, 1995, 1992, 1991, 1971, 1970, 1965, 1961, 1960, 1956, 1955, 1952, 1945, 1941, 1936, 1930, 1926, 1925, 1922, 1921, 1920
406 CLUBHOUSE DR	2013, 2008, 2003, 2002, 2001, 1997, 1995, 1992, 1991, 1986, 1980, 1975, 1971, 1970, 1966, 1965, 1961, 1960, 1956, 1952, 1950, 1946, 1945, 1941, 1936, 1930, 1926, 1925, 1922, 1921, 1920
406 CLUBHOUSE LN	2013, 2008, 2003, 2002, 2001, 1997, 1995, 1992, 1991, 1986, 1980, 1975, 1971, 1966, 1965, 1961, 1960, 1956, 1955, 1952, 1950, 1946, 1945, 1941, 1936, 1930, 1926, 1925, 1922, 1921, 1920
407 31ST	2013, 2008, 2003, 2002, 2001, 1997, 1995, 1992, 1986, 1975, 1971, 1970, 1966, 1965, 1961, 1960, 1956, 1955, 1952, 1950, 1946, 1945, 1941, 1936, 1930, 1926, 1925, 1922, 1921, 1920
407 31ST ST	2013, 2008, 2003, 2001, 1997, 1992, 1991, 1980, 1971, 1965, 1961, 1960, 1956, 1955, 1952, 1946, 1945, 1941, 1936, 1930, 1926, 1925, 1922, 1921, 1920
407 31ST ST	2008, 2002, 2001, 1997, 1995, 1992, 1991, 1986, 1980, 1975, 1971, 1970, 1966, 1965, 1961, 1960, 1956, 1955, 1952, 1950, 1946, 1945, 1941, 1936, 1930, 1926, 1925, 1922, 1921, 1920
407 CLUB HOUSE AVE	2013, 2008, 2003, 2001, 1997, 1995, 1992, 1991, 1986, 1980, 1975, 1971, 1970, 1966, 1965, 1961, 1960, 1956, 1955, 1952, 1950, 1946, 1945, 1941, 1936, 1930, 1926, 1925, 1922, 1921, 1920
407 CLUBHOUSE AVE	2013, 2008, 2003, 2002, 2001, 1997, 1992, 1986, 1971, 1970, 1966, 1965, 1961, 1960, 1956, 1955, 1952, 1950, 1946, 1945, 1941, 1936, 1930, 1926, 1925, 1922, 1921, 1920
407 CLUBHOUSE DR	2013, 2008, 2003, 2002, 2001, 1997, 1995, 1992, 1991, 1986, 1980, 1975, 1971, 1970, 1966, 1965, 1961, 1960, 1956, 1952, 1950, 1946, 1945, 1941, 1936, 1930, 1926, 1925, 1922, 1921, 1920

Address Researched	Address Not Identified in Research Source
407 CLUBHOUSE LN	2013, 2008, 2003, 2002, 2001, 1997, 1995, 1992, 1991, 1986, 1980, 1975, 1971, 1966, 1965, 1961, 1960, 1956, 1955, 1952, 1950, 1946, 1945, 1941, 1936, 1930, 1926, 1925, 1922, 1921, 1920
408 31ST	2013, 2008, 2003, 2002, 2001, 1997, 1995, 1992, 1980, 1975, 1971, 1970, 1966, 1965, 1961, 1960, 1956, 1955, 1952, 1950, 1946, 1945, 1941, 1936, 1930, 1926, 1925, 1922, 1921, 1920
408 31ST ST	2013, 2008, 2003, 2001, 1997, 1995, 1992, 1986, 1980, 1975, 1971, 1970, 1966, 1965, 1961, 1960, 1956, 1955, 1952, 1950, 1946, 1945, 1941, 1936, 1930, 1926, 1925, 1922, 1921, 1920
408 32ND ST	2002, 2001, 1997, 1995, 1992, 1991, 1986, 1980, 1975, 1971, 1970, 1966, 1965, 1961, 1960, 1956, 1955, 1952, 1950, 1946, 1945, 1941, 1936, 1930, 1926, 1925, 1922, 1921, 1920
408 CLUBHOUSE AVE	2013, 2008, 2003, 2002, 2001, 1997, 1992, 1991, 1986, 1980, 1975, 1971, 1970, 1966, 1965, 1961, 1960, 1956, 1955, 1952, 1950, 1946, 1945, 1941, 1936, 1930, 1926, 1925, 1922, 1921, 1920
409 31ST	2013, 2008, 2003, 2002, 2001, 1997, 1995, 1992, 1991, 1986, 1975, 1971, 1970, 1966, 1965, 1961, 1960, 1956, 1955, 1952, 1950, 1946, 1945, 1941, 1936, 1930, 1926, 1925, 1922, 1921, 1920
409 31ST ST	2013, 2008, 2003, 2001, 1997, 1995, 1992, 1991, 1980, 1971, 1966, 1965, 1961, 1960, 1956, 1955, 1952, 1950, 1946, 1945, 1941, 1936, 1930, 1926, 1925, 1922, 1921, 1920
409 31ST ST	2013, 2008, 2002, 2001, 1997, 1995, 1992, 1991, 1986, 1980, 1975, 1971, 1970, 1966, 1965, 1961, 1960, 1956, 1955, 1952, 1950, 1946, 1945, 1941, 1936, 1930, 1926, 1925, 1922, 1921, 1920
409 CLUB HOUSE AVE	2013, 2008, 2003, 2001, 1997, 1995, 1992, 1991, 1986, 1980, 1975, 1971, 1970, 1966, 1965, 1961, 1960, 1956, 1955, 1952, 1950, 1946, 1945, 1941, 1936, 1930, 1926, 1925, 1922, 1921, 1920
409 CLUBHOUSE AVE	2013, 2008, 2003, 2002, 2001, 1997, 1995, 1992, 1991, 1986, 1980, 1971, 1970, 1965, 1961, 1960, 1956, 1955, 1952, 1950, 1946, 1945, 1941, 1936, 1930, 1926, 1925, 1922, 1921, 1920
409 CLUBHOUSE DR	2013, 2008, 2003, 2002, 2001, 1997, 1995, 1992, 1991, 1986, 1980, 1975, 1971, 1970, 1966, 1965, 1961, 1960, 1956, 1952, 1950, 1946, 1945, 1941, 1936, 1930, 1926, 1925, 1922, 1921, 1920
409 CLUBHOUSE LN	2013, 2008, 2003, 2002, 2001, 1997, 1995, 1992, 1991, 1986, 1980, 1975, 1971, 1965, 1961, 1960, 1956, 1955, 1952, 1950, 1946, 1945, 1941, 1936, 1930, 1926, 1925, 1922, 1921, 1920
410 31ST	2013, 2008, 2003, 2002, 2001, 1997, 1995, 1992, 1980, 1975, 1971, 1970, 1966, 1965, 1961, 1960, 1956, 1955, 1952, 1950, 1946, 1945, 1941, 1936, 1930, 1926, 1925, 1922, 1921, 1920
410 31ST ST	2013, 2008, 2003, 2001, 1997, 1992, 1986, 1980, 1971, 1970, 1966, 1965, 1961, 1960, 1956, 1952, 1946, 1945, 1941, 1936, 1930, 1926, 1925, 1922, 1921, 1920
410 31ST ST	2013, 2008, 2002, 2001, 1997, 1995, 1992, 1991, 1986, 1980, 1975, 1971, 1970, 1966, 1965, 1961, 1960, 1956, 1955, 1952, 1950, 1946, 1945, 1941, 1936, 1930, 1926, 1925, 1922, 1921, 1920
410 31UT	2013, 2008, 2003, 2002, 2001, 1997, 1995, 1992, 1986, 1980, 1975, 1971, 1970, 1966, 1965, 1961, 1960, 1956, 1955, 1952, 1950, 1946, 1945, 1941, 1936, 1930, 1926, 1925, 1922, 1921, 1920
410 32ND ST	2002, 2001, 1997, 1995, 1992, 1991, 1986, 1980, 1975, 1971, 1970, 1966, 1965, 1961, 1960, 1956, 1955, 1952, 1950, 1946, 1945, 1941, 1936, 1930, 1926, 1925, 1922, 1921, 1920

Address Researched	Address Not Identified in Research Source
410 CLUB HOUSE AVE	2013, 2008, 2003, 2001, 1997, 1995, 1992, 1991, 1986, 1980, 1975, 1971, 1970, 1966, 1965, 1961, 1960, 1956, 1955, 1952, 1950, 1946, 1945, 1941, 1936, 1930, 1926, 1925, 1922, 1921, 1920
410 CLUBHOUSE AVE	2013, 2008, 2003, 2002, 2001, 1997, 1995, 1992, 1971, 1970, 1965, 1961, 1960, 1956, 1952, 1945, 1941, 1936, 1930, 1926, 1925, 1922, 1921, 1920
410 CLUBHOUSE LN	2013, 2008, 2003, 2002, 2001, 1997, 1995, 1992, 1991, 1986, 1980, 1975, 1971, 1966, 1965, 1961, 1960, 1956, 1955, 1952, 1950, 1946, 1945, 1941, 1936, 1930, 1926, 1925, 1922, 1921, 1920
411 31ST	2013, 2008, 2003, 2002, 2001, 1997, 1992, 1991, 1986, 1975, 1971, 1970, 1966, 1965, 1961, 1960, 1956, 1955, 1952, 1950, 1946, 1945, 1941, 1936, 1930, 1926, 1925, 1922, 1921, 1920
411 31ST ST	2013, 2008, 2003, 2001, 1997, 1995, 1992, 1991, 1980, 1971, 1970, 1966, 1965, 1961, 1960, 1956, 1952, 1950, 1946, 1945, 1941, 1936, 1930, 1926, 1925, 1922, 1921, 1920
411 31ST ST	2013, 2008, 2002, 2001, 1997, 1995, 1992, 1991, 1986, 1980, 1975, 1971, 1970, 1966, 1965, 1961, 1960, 1956, 1955, 1952, 1950, 1946, 1945, 1941, 1936, 1930, 1926, 1925, 1922, 1921, 1920
411 32ND	2013, 2008, 2003, 2002, 2001, 1997, 1995, 1992, 1986, 1980, 1975, 1971, 1970, 1966, 1965, 1961, 1960, 1956, 1955, 1952, 1950, 1946, 1945, 1941, 1936, 1930, 1926, 1925, 1922, 1921, 1920
412 31ST	2013, 2008, 2003, 2002, 2001, 1997, 1992, 1991, 1986, 1980, 1975, 1971, 1970, 1966, 1965, 1961, 1960, 1956, 1955, 1952, 1950, 1946, 1945, 1941, 1936, 1930, 1926, 1925, 1922, 1921, 1920
412 31ST ST	2013, 2008, 2003, 2001, 1997, 1992, 1980, 1975, 1971, 1970, 1966, 1965, 1961, 1960, 1956, 1955, 1952, 1950, 1946, 1945, 1941, 1936, 1930, 1926, 1925, 1922, 1921, 1920
412 31ST ST	2002, 2001, 1997, 1995, 1992, 1991, 1986, 1980, 1975, 1971, 1970, 1966, 1965, 1961, 1960, 1956, 1955, 1952, 1950, 1946, 1945, 1941, 1936, 1930, 1926, 1925, 1922, 1921, 1920
413 31ST	2013, 2008, 2003, 2002, 2001, 1997, 1992, 1986, 1980, 1975, 1971, 1970, 1966, 1965, 1961, 1960, 1956, 1955, 1952, 1950, 1946, 1945, 1941, 1936, 1930, 1926, 1925, 1922, 1921, 1920
413 31ST ST	2013, 2008, 2003, 2001, 1997, 1995, 1992, 1991, 1980, 1971, 1965, 1961, 1960, 1956, 1952, 1950, 1946, 1945, 1941, 1936, 1930, 1926, 1925, 1922, 1921, 1920
413 31ST ST	2013, 2008, 2002, 2001, 1997, 1995, 1992, 1991, 1986, 1980, 1975, 1971, 1970, 1966, 1965, 1961, 1960, 1956, 1955, 1952, 1950, 1946, 1945, 1941, 1936, 1930, 1926, 1925, 1922, 1921, 1920
414 31ST	2013, 2008, 2003, 2002, 2001, 1997, 1992, 1980, 1975, 1971, 1970, 1966, 1965, 1961, 1960, 1956, 1955, 1952, 1950, 1946, 1945, 1941, 1936, 1930, 1926, 1925, 1922, 1921, 1920
414 31ST ST	2013, 2008, 2003, 2001, 1997, 1992, 1986, 1980, 1975, 1971, 1970, 1966, 1965, 1961, 1960, 1956, 1955, 1952, 1950, 1946, 1945, 1941, 1936, 1930, 1926, 1925, 1922, 1921, 1920
414 31ST ST	2002, 2001, 1997, 1995, 1992, 1991, 1986, 1980, 1975, 1971, 1970, 1966, 1965, 1961, 1960, 1956, 1955, 1952, 1950, 1946, 1945, 1941, 1936, 1930, 1926, 1925, 1922, 1921, 1920
414 32ND	2013, 2008, 2003, 2002, 2001, 1997, 1992, 1991, 1975, 1971, 1970, 1966, 1965, 1961, 1960, 1956, 1955, 1952, 1950, 1946, 1945, 1941, 1936, 1930, 1926, 1925, 1922, 1921, 1920
414 32ND ST	2013, 2008, 2003, 2001, 1997, 1995, 1992, 1980, 1971, 1970, 1965, 1961, 1960, 1956, 1952, 1950, 1946, 1945, 1941, 1936, 1930, 1926, 1925, 1922, 1921, 1920

Address Researched	Address Not Identified in Research Source
414 32ND ST	2002, 2001, 1997, 1995, 1992, 1991, 1986, 1980, 1975, 1971, 1970, 1966, 1965, 1961, 1960, 1956, 1955, 1952, 1950, 1946, 1945, 1941, 1936, 1930, 1926, 1925, 1922, 1921, 1920
416 31ST	2013, 2008, 2003, 2002, 2001, 1997, 1992, 1991, 1986, 1975, 1971, 1970, 1966, 1965, 1961, 1960, 1956, 1955, 1952, 1950, 1946, 1945, 1941, 1936, 1930, 1926, 1925, 1922, 1921, 1920
416 31ST NS	2013, 2008, 2003, 2002, 2001, 1997, 1995, 1992, 1991, 1986, 1975, 1971, 1970, 1966, 1965, 1961, 1960, 1956, 1955, 1952, 1950, 1946, 1945, 1941, 1936, 1930, 1926, 1925, 1922, 1921, 1920
416 31ST ST	2013, 2008, 2003, 2001, 1997, 1995, 1992, 1986, 1980, 1971, 1970, 1965, 1961, 1960, 1956, 1952, 1946, 1945, 1941, 1936, 1930, 1926, 1925, 1922, 1921, 1920
416 31ST ST	2002, 2001, 1997, 1995, 1992, 1991, 1986, 1980, 1975, 1971, 1970, 1966, 1965, 1961, 1960, 1956, 1955, 1952, 1950, 1946, 1945, 1941, 1936, 1930, 1926, 1925, 1922, 1921, 1920
416 32ND	2013, 2008, 2003, 2002, 2001, 1997, 1995, 1992, 1986, 1980, 1975, 1971, 1970, 1966, 1965, 1961, 1960, 1956, 1955, 1952, 1950, 1946, 1945, 1941, 1936, 1930, 1926, 1925, 1922, 1921, 1920
416 32ND ST	2013, 2008, 2003, 2002, 2001, 1997, 1995, 1992, 1986, 1980, 1971, 1965, 1961, 1960, 1956, 1952, 1945, 1941, 1936, 1930, 1926, 1925, 1922, 1921, 1920
417 31ST	2013, 2008, 2003, 2002, 2001, 1997, 1995, 1992, 1986, 1975, 1971, 1970, 1966, 1965, 1961, 1960, 1956, 1955, 1952, 1950, 1946, 1945, 1941, 1936, 1930, 1926, 1925, 1922, 1921, 1920
417 31ST ST	2013, 2008, 2003, 2001, 1997, 1995, 1992, 1980, 1971, 1965, 1961, 1960, 1956, 1952, 1946, 1945, 1941, 1936, 1930, 1926, 1925, 1922, 1921, 1920
417 31ST ST	2002, 2001, 1997, 1995, 1992, 1991, 1986, 1980, 1975, 1971, 1970, 1966, 1965, 1961, 1960, 1956, 1955, 1952, 1950, 1946, 1945, 1941, 1936, 1930, 1926, 1925, 1922, 1921, 1920
418 31ST ST	2008, 2003, 2002, 2001, 1997, 1995, 1992, 1991, 1986, 1980, 1975, 1971, 1970, 1966, 1965, 1961, 1960, 1956, 1955, 1952, 1950, 1946, 1945, 1941, 1936, 1930, 1926, 1925, 1922, 1921, 1920
418 31ST ST	2013, 2008, 2003, 2001, 1997, 1995, 1992, 1986, 1980, 1971, 1970, 1966, 1965, 1961, 1960, 1956, 1955, 1952, 1950, 1946, 1945, 1941, 1936, 1930, 1926, 1925, 1922, 1921, 1920
419 31ST ST	2013, 2008, 2003, 2001, 1997, 1995, 1992, 1991, 1986, 1980, 1975, 1971, 1970, 1966, 1965, 1961, 1960, 1956, 1955, 1952, 1950, 1946, 1945, 1941, 1936, 1930, 1926, 1925, 1922, 1921, 1920
419 31ST ST	2013, 2002, 2001, 1997, 1995, 1992, 1991, 1986, 1980, 1975, 1971, 1970, 1966, 1965, 1961, 1960, 1956, 1955, 1952, 1950, 1946, 1945, 1941, 1936, 1930, 1926, 1925, 1922, 1921, 1920
420 31ST	2013, 2008, 2003, 2002, 2001, 1997, 1992, 1986, 1975, 1971, 1970, 1966, 1965, 1961, 1960, 1956, 1955, 1952, 1950, 1946, 1945, 1941, 1936, 1930, 1926, 1925, 1922, 1921, 1920
420 31ST ST	2013, 2008, 2003, 2001, 1997, 1992, 1986, 1980, 1971, 1970, 1965, 1961, 1960, 1956, 1955, 1952, 1950, 1946, 1945, 1941, 1936, 1930, 1926, 1925, 1922, 1921, 1920
420 31ST ST	2002, 2001, 1997, 1995, 1992, 1991, 1986, 1980, 1975, 1971, 1970, 1966, 1965, 1961, 1960, 1956, 1955, 1952, 1950, 1946, 1945, 1941, 1936, 1930, 1926, 1925, 1922, 1921, 1920
421 31ST	2013, 2008, 2003, 2002, 2001, 1997, 1992, 1991, 1986, 1975, 1971, 1970, 1966, 1965, 1961, 1960, 1956, 1955, 1952, 1950, 1946, 1945, 1941, 1936, 1930, 1926, 1925, 1922, 1921, 1920

Address Researched	Address Not Identified in Research Source
421 31ST ST	2013, 2008, 2003, 2001, 1997, 1992, 1980, 1971, 1970, 1965, 1961, 1960, 1956, 1955, 1952, 1945, 1941, 1936, 1930, 1926, 1925, 1922, 1921, 1920
421 31ST ST	2002, 2001, 1997, 1995, 1992, 1991, 1986, 1980, 1975, 1971, 1970, 1966, 1965, 1961, 1960, 1956, 1955, 1952, 1950, 1946, 1945, 1941, 1936, 1930, 1926, 1925, 1922, 1921, 1920
422 31ST	2013, 2008, 2003, 2002, 2001, 1997, 1992, 1986, 1975, 1971, 1970, 1966, 1965, 1961, 1960, 1956, 1955, 1952, 1950, 1946, 1945, 1941, 1936, 1930, 1926, 1925, 1922, 1921, 1920
422 31ST ST	2013, 2008, 2003, 2001, 1997, 1992, 1991, 1980, 1971, 1966, 1965, 1961, 1960, 1956, 1955, 1952, 1946, 1945, 1941, 1936, 1930, 1926, 1925, 1922, 1921, 1920
422 31ST ST	2013, 2008, 2002, 2001, 1997, 1995, 1992, 1991, 1986, 1980, 1975, 1971, 1970, 1966, 1965, 1961, 1960, 1956, 1955, 1952, 1950, 1946, 1945, 1941, 1936, 1930, 1926, 1925, 1922, 1921, 1920
423 31ST	2013, 2008, 2003, 2002, 2001, 1997, 1995, 1992, 1975, 1971, 1970, 1966, 1965, 1961, 1960, 1956, 1955, 1952, 1950, 1946, 1945, 1941, 1936, 1930, 1926, 1925, 1922, 1921, 1920
423 31ST NB	2013, 2008, 2003, 2002, 2001, 1997, 1995, 1992, 1991, 1986, 1980, 1975, 1971, 1966, 1965, 1961, 1960, 1956, 1955, 1952, 1950, 1946, 1945, 1941, 1936, 1930, 1926, 1925, 1922, 1921, 1920
423 31ST ST	2013, 2008, 2003, 2001, 1997, 1992, 1980, 1971, 1965, 1961, 1960, 1956, 1952, 1950, 1946, 1945, 1941, 1936, 1930, 1926, 1925, 1922, 1921, 1920
423 31ST ST	2013, 2002, 2001, 1997, 1995, 1992, 1991, 1986, 1980, 1975, 1971, 1970, 1966, 1965, 1961, 1960, 1956, 1955, 1952, 1950, 1946, 1945, 1941, 1936, 1930, 1926, 1925, 1922, 1921, 1920
424 31ST ST	2013, 2008, 2002, 2001, 1997, 1995, 1992, 1991, 1986, 1980, 1975, 1971, 1970, 1966, 1965, 1961, 1960, 1956, 1955, 1952, 1950, 1946, 1945, 1941, 1936, 1930, 1926, 1925, 1922, 1921, 1920
424 31ST ST	2013, 2008, 2003, 2001, 1997, 1992, 1991, 1986, 1980, 1971, 1970, 1966, 1965, 1961, 1960, 1956, 1952, 1946, 1945, 1941, 1936, 1930, 1926, 1925, 1922, 1921, 1920
424 32ND	2013, 2008, 2003, 2002, 2001, 1997, 1995, 1992, 1991, 1986, 1975, 1971, 1970, 1966, 1965, 1961, 1960, 1956, 1955, 1952, 1950, 1946, 1945, 1941, 1936, 1930, 1926, 1925, 1922, 1921, 1920
424 32ND NB	2013, 2008, 2003, 2002, 2001, 1997, 1995, 1992, 1991, 1986, 1980, 1975, 1971, 1966, 1965, 1961, 1960, 1956, 1955, 1952, 1950, 1946, 1945, 1941, 1936, 1930, 1926, 1925, 1922, 1921, 1920
424 32ND ST	2013, 2008, 2003, 2002, 2001, 1997, 1995, 1992, 1991, 1986, 1980, 1971, 1970, 1965, 1961, 1960, 1956, 1952, 1950, 1946, 1945, 1941, 1936, 1930, 1926, 1925, 1922, 1921, 1920
424 32ND ST	2003, 2002, 2001, 1997, 1995, 1992, 1991, 1986, 1980, 1975, 1971, 1970, 1966, 1965, 1961, 1960, 1956, 1955, 1952, 1950, 1946, 1945, 1941, 1936, 1930, 1926, 1925, 1922, 1921, 1920
425 31ST	2013, 2008, 2003, 2002, 2001, 1997, 1995, 1992, 1991, 1986, 1975, 1971, 1970, 1966, 1965, 1961, 1960, 1956, 1955, 1952, 1950, 1946, 1945, 1941, 1936, 1930, 1926, 1925, 1922, 1921, 1920
425 31ST ST	2013, 2008, 2003, 2001, 1997, 1992, 1980, 1971, 1965, 1961, 1960, 1956, 1955, 1952, 1950, 1946, 1945, 1941, 1936, 1930, 1926, 1925, 1922, 1921, 1920
425 31ST ST	2003, 2002, 2001, 1997, 1995, 1992, 1991, 1986, 1980, 1975, 1971, 1970, 1966, 1965, 1961, 1960, 1956, 1955, 1952, 1950, 1946, 1945, 1941, 1936, 1930, 1926, 1925, 1922, 1921, 1920

Address Researched	Address Not Identified in Research Source
425 31ST ST NEWPORT BEACH	2013, 2008, 2003, 2002, 2001, 1997, 1995, 1992, 1991, 1986, 1980, 1971, 1970, 1966, 1965, 1961, 1960, 1956, 1955, 1952, 1950, 1946, 1945, 1941, 1936, 1930, 1926, 1925, 1922, 1921, 1920
425 32ND NB	2013, 2008, 2003, 2002, 2001, 1997, 1995, 1992, 1991, 1986, 1980, 1975, 1971, 1966, 1965, 1961, 1960, 1956, 1955, 1952, 1950, 1946, 1945, 1941, 1936, 1930, 1926, 1925, 1922, 1921, 1920
425 32ND ST	2013, 2008, 2003, 2001, 1997, 1995, 1992, 1991, 1986, 1980, 1975, 1971, 1965, 1961, 1960, 1956, 1952, 1946, 1945, 1941, 1936, 1930, 1926, 1925, 1922, 1921, 1920
426 31ST	2013, 2008, 2003, 2002, 2001, 1997, 1992, 1991, 1975, 1971, 1970, 1966, 1965, 1961, 1960, 1956, 1955, 1952, 1950, 1946, 1945, 1941, 1936, 1930, 1926, 1925, 1922, 1921, 1920
426 31ST ST	2013, 2008, 2003, 2001, 1997, 1995, 1992, 1986, 1980, 1971, 1965, 1961, 1960, 1956, 1952, 1950, 1946, 1945, 1941, 1936, 1930, 1926, 1925, 1922, 1921, 1920
426 31ST ST	2008, 2003, 2002, 2001, 1997, 1995, 1992, 1991, 1986, 1980, 1975, 1971, 1970, 1966, 1965, 1961, 1960, 1956, 1955, 1952, 1950, 1946, 1945, 1941, 1936, 1930, 1926, 1925, 1922, 1921, 1920
427 31ST	2013, 2008, 2003, 2002, 2001, 1997, 1995, 1992, 1991, 1986, 1975, 1971, 1970, 1966, 1965, 1961, 1960, 1956, 1955, 1952, 1950, 1946, 1945, 1941, 1936, 1930, 1926, 1925, 1922, 1921, 1920
427 31ST ST	2013, 2008, 2003, 2001, 1997, 1992, 1986, 1980, 1975, 1971, 1970, 1966, 1965, 1961, 1960, 1956, 1955, 1952, 1946, 1945, 1941, 1936, 1930, 1926, 1925, 1922, 1921, 1920
427 31ST ST	2002, 2001, 1997, 1995, 1992, 1991, 1986, 1980, 1975, 1971, 1970, 1966, 1965, 1961, 1960, 1956, 1955, 1952, 1950, 1946, 1945, 1941, 1936, 1930, 1926, 1925, 1922, 1921, 1920
427 32ND ST	2013, 2008, 2003, 2002, 2001, 1997, 1995, 1992, 1986, 1980, 1975, 1971, 1970, 1966, 1965, 1961, 1960, 1956, 1955, 1952, 1950, 1946, 1945, 1941, 1936, 1930, 1926, 1925, 1922, 1921, 1920
428 31ST	2013, 2008, 2003, 2002, 2001, 1997, 1995, 1992, 1991, 1980, 1975, 1971, 1970, 1966, 1965, 1961, 1960, 1956, 1955, 1952, 1950, 1946, 1945, 1941, 1936, 1930, 1926, 1925, 1922, 1921, 1920
428 31ST ST	2013, 2008, 2003, 2001, 1997, 1995, 1992, 1986, 1980, 1975, 1971, 1970, 1966, 1965, 1961, 1960, 1956, 1955, 1952, 1950, 1946, 1945, 1941, 1936, 1930, 1926, 1925, 1922, 1921, 1920
428 32ND	2013, 2008, 2003, 2002, 2001, 1997, 1992, 1975, 1971, 1970, 1966, 1965, 1961, 1960, 1956, 1955, 1952, 1950, 1946, 1945, 1941, 1936, 1930, 1926, 1925, 1921, 1920
428 32ND ST	2013, 2008, 2003, 2001, 1997, 1995, 1992, 1986, 1980, 1971, 1965, 1961, 1960, 1956, 1952, 1946, 1945, 1941, 1936, 1930, 1926, 1925, 1922, 1921, 1920
428 32ND ST	2013, 2008, 2002, 2001, 1997, 1995, 1992, 1991, 1986, 1980, 1975, 1971, 1970, 1966, 1965, 1961, 1960, 1956, 1955, 1952, 1950, 1946, 1945, 1941, 1936, 1930, 1926, 1925, 1922, 1921, 1920
430 31ST	2013, 2008, 2003, 2002, 2001, 1997, 1995, 1992, 1991, 1980, 1975, 1971, 1970, 1966, 1965, 1961, 1960, 1956, 1955, 1952, 1950, 1946, 1945, 1941, 1936, 1930, 1926, 1925, 1922, 1921, 1920
430 31ST ST	2002, 2001, 1997, 1995, 1992, 1991, 1986, 1980, 1975, 1971, 1970, 1966, 1965, 1961, 1960, 1956, 1955, 1952, 1950, 1946, 1945, 1941, 1936, 1930, 1926, 1925, 1922, 1921, 1920
430 31ST ST	2013, 2008, 2003, 2001, 1997, 1992, 1986, 1980, 1971, 1965, 1961, 1960, 1956, 1952, 1950, 1946, 1945, 1941, 1936, 1930, 1926, 1925, 1922, 1921, 1920

Address Researched	Address Not Identified in Research Source
430 32ND	2013, 2008, 2003, 2002, 2001, 1997, 1992, 1986, 1980, 1975, 1971, 1970, 1966, 1965, 1961, 1960, 1956, 1955, 1952, 1950, 1946, 1945, 1941, 1936, 1930, 1926, 1925, 1922, 1921, 1920
430 32ND NB	2013, 2008, 2003, 2002, 2001, 1997, 1995, 1992, 1991, 1986, 1980, 1975, 1971, 1966, 1965, 1961, 1960, 1956, 1955, 1952, 1950, 1946, 1945, 1941, 1936, 1930, 1926, 1925, 1922, 1921, 1920
430 32ND NB 6751122	2013, 2008, 2003, 2002, 2001, 1997, 1995, 1992, 1991, 1986, 1980, 1975, 1971, 1966, 1965, 1961, 1960, 1956, 1955, 1952, 1950, 1946, 1945, 1941, 1936, 1930, 1926, 1925, 1922, 1921, 1920
430 32ND ST	2013, 2008, 2003, 2002, 2001, 1997, 1995, 1992, 1986, 1980, 1971, 1965, 1961, 1960, 1956, 1955, 1952, 1950, 1946, 1945, 1941, 1936, 1930, 1926, 1925, 1922, 1921, 1920
430 32ND ST	2002, 2001, 1997, 1995, 1992, 1991, 1986, 1980, 1975, 1971, 1970, 1966, 1965, 1961, 1960, 1956, 1955, 1952, 1950, 1946, 1945, 1941, 1936, 1930, 1926, 1925, 1922, 1921, 1920
431 31ST	2013, 2008, 2003, 2002, 2001, 1997, 1995, 1992, 1991, 1986, 1975, 1971, 1970, 1966, 1965, 1961, 1960, 1956, 1955, 1952, 1950, 1946, 1945, 1941, 1936, 1930, 1926, 1925, 1922, 1921, 1920
431 31ST ST	2013, 2008, 2003, 2001, 1997, 1995, 1992, 1986, 1980, 1971, 1970, 1966, 1965, 1961, 1960, 1956, 1955, 1952, 1950, 1946, 1945, 1941, 1936, 1930, 1926, 1925, 1922, 1921, 1920
432 32ND	2013, 2008, 2003, 2002, 2001, 1997, 1992, 1991, 1986, 1980, 1975, 1971, 1970, 1966, 1965, 1961, 1960, 1956, 1955, 1952, 1950, 1946, 1945, 1941, 1936, 1930, 1926, 1925, 1922, 1921, 1920
432 32ND ST	2013, 2008, 2003, 2001, 1997, 1995, 1992, 1991, 1986, 1980, 1971, 1965, 1961, 1960, 1956, 1952, 1950, 1946, 1945, 1941, 1936, 1930, 1926, 1925, 1922, 1921, 1920
432 32ND ST	2002, 2001, 1997, 1995, 1992, 1991, 1986, 1980, 1975, 1971, 1970, 1966, 1965, 1961, 1960, 1956, 1955, 1952, 1950, 1946, 1945, 1941, 1936, 1930, 1926, 1925, 1922, 1921, 1920
433 31ST ST	2013, 2008, 2003, 2001, 1997, 1995, 1992, 1991, 1986, 1980, 1971, 1970, 1966, 1965, 1961, 1960, 1956, 1955, 1952, 1950, 1946, 1945, 1941, 1936, 1930, 1926, 1925, 1922, 1921, 1920
434 32ND	2013, 2008, 2003, 2002, 2001, 1997, 1995, 1992, 1991, 1986, 1975, 1971, 1970, 1966, 1965, 1961, 1960, 1956, 1955, 1952, 1950, 1946, 1945, 1941, 1936, 1930, 1926, 1925, 1922, 1921, 1920
434 32ND ST	2013, 2008, 2003, 2001, 1997, 1995, 1992, 1991, 1986, 1980, 1975, 1971, 1970, 1966, 1965, 1961, 1960, 1956, 1952, 1946, 1945, 1941, 1936, 1930, 1926, 1925, 1922, 1921, 1920
436 32ND	2013, 2008, 2003, 2002, 2001, 1997, 1992, 1991, 1986, 1980, 1975, 1971, 1970, 1966, 1965, 1961, 1960, 1956, 1955, 1952, 1950, 1946, 1945, 1941, 1936, 1930, 1926, 1925, 1922, 1921, 1920
436 32ND ST	2013, 2008, 2003, 2001, 1997, 1995, 1992, 1991, 1986, 1980, 1975, 1971, 1965, 1961, 1960, 1956, 1952, 1946, 1945, 1941, 1936, 1930, 1926, 1925, 1922, 1921, 1920
436 32ND ST	2013, 2008, 2002, 2001, 1997, 1995, 1992, 1991, 1986, 1980, 1975, 1971, 1970, 1966, 1965, 1961, 1960, 1956, 1955, 1952, 1950, 1946, 1945, 1941, 1936, 1930, 1926, 1925, 1922, 1921, 1920
439 31ST	2013, 2008, 2003, 2002, 2001, 1997, 1995, 1992, 1991, 1975, 1971, 1970, 1966, 1965, 1961, 1960, 1956, 1955, 1952, 1950, 1946, 1945, 1941, 1936, 1930, 1926, 1925, 1922, 1921, 1920

Address Researched	Address Not Identified in Research Source
439 31ST ST	2013, 2008, 2003, 2001, 1997, 1992, 1986, 1980, 1971, 1970, 1966, 1965, 1961, 1960, 1956, 1955, 1952, 1950, 1946, 1945, 1941, 1936, 1930, 1926, 1925, 1921, 1920
475 32ND	2013, 2008, 2003, 2002, 2001, 1997, 1995, 1992, 1991, 1986, 1975, 1971, 1970, 1966, 1965, 1961, 1960, 1956, 1955, 1952, 1950, 1946, 1945, 1941, 1936, 1930, 1926, 1925, 1922, 1921, 1920
475 32ND NEWPORT BEACH	2013, 2008, 2003, 2002, 2001, 1997, 1995, 1992, 1991, 1986, 1980, 1971, 1970, 1966, 1965, 1961, 1960, 1956, 1955, 1952, 1950, 1946, 1945, 1941, 1936, 1930, 1926, 1925, 1922, 1921, 1920
475 32ND NPT BEACH	2013, 2008, 2003, 2002, 2001, 1997, 1995, 1992, 1991, 1986, 1980, 1975, 1971, 1970, 1965, 1961, 1960, 1956, 1955, 1952, 1950, 1946, 1945, 1941, 1936, 1930, 1926, 1925, 1922, 1921, 1920
475 32ND ST	2013, 2008, 2003, 2001, 1997, 1995, 1992, 1986, 1980, 1971, 1965, 1961, 1960, 1956, 1952, 1950, 1946, 1945, 1941, 1936, 1930, 1926, 1925, 1922, 1921, 1920
499 32ND ST	2013, 2008, 2003, 2002, 2001, 1997, 1995, 1992, 1986, 1980, 1975, 1971, 1970, 1966, 1965, 1961, 1960, 1956, 1955, 1952, 1950, 1946, 1945, 1941, 1936, 1930, 1926, 1925, 1922, 1921, 1920
500 31ST	2013, 2008, 2003, 2002, 2001, 1997, 1995, 1992, 1991, 1986, 1975, 1971, 1970, 1966, 1965, 1961, 1960, 1956, 1955, 1952, 1950, 1946, 1945, 1941, 1936, 1930, 1926, 1925, 1922, 1921, 1920
500 31ST ST	2013, 2008, 2003, 2001, 1997, 1995, 1992, 1991, 1986, 1980, 1975, 1971, 1966, 1965, 1961, 1960, 1956, 1952, 1950, 1946, 1945, 1941, 1936, 1930, 1926, 1925, 1922, 1921, 1920
500 35TH	2013, 2008, 2003, 2002, 2001, 1997, 1992, 1991, 1980, 1975, 1971, 1970, 1966, 1965, 1961, 1960, 1956, 1955, 1952, 1950, 1946, 1945, 1941, 1936, 1930, 1926, 1925, 1922, 1921, 1920
500 35TH ST	2013, 2008, 2003, 2001, 1997, 1995, 1992, 1991, 1986, 1980, 1971, 1970, 1966, 1965, 1961, 1960, 1956, 1955, 1952, 1950, 1946, 1945, 1941, 1936, 1930, 1926, 1925, 1922, 1921, 1920
500 CLUB HOUSE AVE	2013, 2008, 2003, 2001, 1997, 1995, 1992, 1991, 1986, 1980, 1975, 1971, 1970, 1966, 1965, 1961, 1960, 1956, 1955, 1952, 1950, 1946, 1945, 1941, 1936, 1930, 1926, 1925, 1922, 1921, 1920
500 MALAGA	2013, 2008, 2003, 2002, 2001, 1997, 1995, 1992, 1991, 1986, 1980, 1975, 1971, 1970, 1966, 1965, 1961, 1960, 1956, 1952, 1950, 1946, 1945, 1941, 1936, 1930, 1926, 1925, 1922, 1921, 1920
501 31ST	2013, 2008, 2003, 2002, 2001, 1997, 1992, 1986, 1980, 1975, 1971, 1970, 1966, 1965, 1961, 1960, 1956, 1955, 1952, 1950, 1946, 1945, 1941, 1936, 1930, 1926, 1925, 1922, 1921, 1920
501 31ST ST	2013, 2008, 2003, 2001, 1997, 1992, 1980, 1971, 1966, 1965, 1961, 1960, 1956, 1952, 1945, 1941, 1936, 1930, 1926, 1925, 1922, 1921, 1920
501 31ST ST	2002, 2001, 1997, 1995, 1992, 1991, 1986, 1980, 1975, 1971, 1970, 1966, 1965, 1961, 1960, 1956, 1955, 1952, 1950, 1946, 1945, 1941, 1936, 1930, 1926, 1925, 1922, 1921, 1920
501 34TH	2013, 2008, 2003, 2002, 2001, 1997, 1995, 1992, 1991, 1986, 1975, 1971, 1970, 1966, 1965, 1961, 1960, 1956, 1955, 1952, 1950, 1946, 1945, 1941, 1936, 1930, 1926, 1925, 1922, 1921, 1920
501 34TH ST	2013, 2008, 2003, 2001, 1997, 1995, 1992, 1991, 1986, 1980, 1971, 1970, 1965, 1961, 1960, 1956, 1952, 1946, 1945, 1941, 1936, 1930, 1926, 1925, 1922, 1921, 1920
501 35TH	2013, 2008, 2003, 2002, 2001, 1997, 1995, 1992, 1991, 1986, 1975, 1971, 1970, 1966, 1965, 1961, 1960, 1956, 1955, 1952, 1950, 1946, 1945, 1941, 1936, 1930, 1926, 1925, 1922, 1921, 1920

Address Researched	Address Not Identified in Research Source
501 35TH ST	2013, 2008, 2003, 2001, 1997, 1995, 1992, 1991, 1980, 1971, 1965, 1961, 1960, 1956, 1952, 1946, 1945, 1941, 1936, 1930, 1926, 1925, 1922, 1921, 1920
502 31ST	2013, 2008, 2003, 2002, 2001, 1997, 1995, 1992, 1991, 1986, 1975, 1971, 1970, 1966, 1965, 1961, 1960, 1956, 1955, 1952, 1950, 1946, 1945, 1941, 1936, 1930, 1926, 1925, 1922, 1921, 1920
502 31ST ST	2013, 2008, 2003, 2001, 1997, 1995, 1992, 1986, 1980, 1971, 1966, 1965, 1961, 1960, 1956, 1952, 1950, 1946, 1945, 1941, 1936, 1930, 1926, 1925, 1922, 1921, 1920
502 35TH ST	2013, 2008, 2003, 2001, 1997, 1992, 1980, 1971, 1965, 1961, 1960, 1956, 1952, 1946, 1945, 1941, 1936, 1930, 1926, 1925, 1922, 1921, 1920
502 CLUB HOUSE AVE	2013, 2008, 2003, 2001, 1997, 1995, 1992, 1991, 1986, 1980, 1975, 1971, 1970, 1966, 1965, 1961, 1960, 1956, 1955, 1952, 1950, 1946, 1945, 1941, 1936, 1930, 1926, 1925, 1922, 1921, 1920
502 CLUBHOUSE AVE	2008, 2003, 2002, 2001, 1997, 1995, 1992, 1991, 1986, 1980, 1975, 1971, 1970, 1966, 1965, 1961, 1960, 1956, 1955, 1952, 1950, 1946, 1945, 1941, 1936, 1930, 1926, 1925, 1922, 1921, 1920
502 MALAGA	2013, 2008, 2003, 2002, 2001, 1997, 1995, 1992, 1991, 1986, 1980, 1975, 1971, 1970, 1966, 1965, 1961, 1960, 1956, 1952, 1950, 1946, 1945, 1941, 1936, 1930, 1926, 1925, 1922, 1921, 1920
503 31ST ST	2013, 2008, 2003, 2001, 1997, 1995, 1992, 1986, 1980, 1975, 1971, 1970, 1966, 1965, 1961, 1960, 1956, 1952, 1945, 1941, 1936, 1930, 1926, 1925, 1922, 1921, 1920
503 31ST ST	2003, 2002, 2001, 1997, 1995, 1992, 1991, 1986, 1980, 1975, 1971, 1970, 1966, 1965, 1961, 1960, 1956, 1955, 1952, 1950, 1946, 1945, 1941, 1936, 1930, 1926, 1925, 1922, 1921, 1920
503 32ND	2013, 2008, 2003, 2002, 2001, 1997, 1992, 1991, 1986, 1980, 1975, 1971, 1970, 1966, 1965, 1961, 1960, 1956, 1955, 1952, 1950, 1946, 1945, 1941, 1936, 1930, 1926, 1925, 1922, 1921, 1920
503 32ND NB 675	2013, 2008, 2003, 2002, 2001, 1997, 1995, 1992, 1991, 1986, 1980, 1975, 1971, 1966, 1965, 1961, 1960, 1956, 1955, 1952, 1950, 1946, 1945, 1941, 1936, 1930, 1926, 1925, 1922, 1921, 1920
503 32ND ST	2013, 2008, 2003, 2001, 1997, 1995, 1992, 1980, 1975, 1971, 1965, 1961, 1960, 1956, 1952, 1950, 1946, 1945, 1941, 1936, 1930, 1926, 1925, 1922, 1921, 1920
503 32ND ST	2002, 2001, 1997, 1995, 1992, 1991, 1986, 1980, 1975, 1971, 1970, 1966, 1965, 1961, 1960, 1956, 1955, 1952, 1950, 1946, 1945, 1941, 1936, 1930, 1926, 1925, 1922, 1921, 1920
503 32ND WB	2013, 2008, 2003, 2002, 2001, 1997, 1995, 1992, 1991, 1986, 1980, 1975, 1971, 1966, 1965, 1961, 1960, 1956, 1955, 1952, 1950, 1946, 1945, 1941, 1936, 1930, 1926, 1925, 1922, 1921, 1920
503 34TH	2013, 2008, 2003, 2002, 2001, 1997, 1992, 1991, 1980, 1975, 1971, 1970, 1966, 1965, 1961, 1960, 1956, 1955, 1952, 1950, 1946, 1945, 1941, 1936, 1930, 1926, 1925, 1922, 1921, 1920
503 34TH ST	2013, 2008, 2003, 2001, 1997, 1995, 1992, 1986, 1980, 1971, 1965, 1961, 1960, 1956, 1952, 1945, 1941, 1936, 1930, 1926, 1925, 1922, 1921, 1920
503 35TH ST	2013, 2008, 2003, 2002, 2001, 1997, 1995, 1992, 1991, 1980, 1971, 1970, 1965, 1961, 1960, 1956, 1952, 1945, 1941, 1936, 1930, 1926, 1925, 1922, 1921, 1920
504 31ST	2013, 2008, 2003, 2002, 2001, 1997, 1995, 1992, 1991, 1975, 1971, 1970, 1966, 1965, 1961, 1960, 1956, 1955, 1952, 1950, 1946, 1945, 1941, 1936, 1930, 1926, 1925, 1922, 1921, 1920

Address Researched	Address Not Identified in Research Source
504 31ST ST	2013, 2008, 2003, 2002, 2001, 1997, 1995, 1992, 1991, 1980, 1975, 1971, 1970, 1966, 1965, 1961, 1960, 1956, 1955, 1952, 1950, 1946, 1945, 1941, 1936, 1930, 1926, 1925, 1922, 1921, 1920
504 35TH	2013, 2008, 2003, 2002, 2001, 1997, 1995, 1992, 1991, 1975, 1971, 1970, 1966, 1965, 1961, 1960, 1956, 1955, 1952, 1950, 1946, 1945, 1941, 1936, 1930, 1926, 1925, 1922, 1921, 1920
504 35TH ST	2013, 2008, 2003, 2001, 1997, 1995, 1992, 1991, 1986, 1980, 1971, 1965, 1961, 1960, 1956, 1952, 1950, 1946, 1945, 1941, 1936, 1930, 1926, 1925, 1922, 1921, 1920
504 CLUB HOUSE AVE	2013, 2008, 2003, 2001, 1997, 1995, 1992, 1991, 1986, 1980, 1975, 1971, 1970, 1966, 1965, 1961, 1960, 1956, 1955, 1952, 1950, 1946, 1945, 1941, 1936, 1930, 1926, 1925, 1922, 1921, 1920
504 CLUBHOUSE AVE	2013, 2008, 2003, 2002, 2001, 1997, 1992, 1986, 1971, 1970, 1966, 1965, 1961, 1960, 1956, 1952, 1945, 1941, 1936, 1930, 1926, 1925, 1922, 1921, 1920
504 CLUBHOUSE AVE	2013, 2003, 2002, 2001, 1997, 1995, 1992, 1991, 1986, 1980, 1975, 1971, 1970, 1966, 1965, 1961, 1960, 1956, 1955, 1952, 1950, 1946, 1945, 1941, 1936, 1930, 1926, 1925, 1922, 1921, 1920
505 31ST	2013, 2008, 2003, 2002, 2001, 1997, 1995, 1992, 1991, 1975, 1971, 1970, 1966, 1965, 1961, 1960, 1956, 1955, 1952, 1950, 1946, 1945, 1941, 1936, 1930, 1926, 1925, 1922, 1921, 1920
505 31ST ST	2013, 2008, 2003, 2001, 1997, 1995, 1992, 1991, 1986, 1980, 1971, 1965, 1961, 1960, 1956, 1955, 1952, 1950, 1946, 1945, 1941, 1936, 1930, 1926, 1925, 1922, 1921, 1920
505 31ST ST	2013, 2002, 2001, 1997, 1995, 1992, 1991, 1986, 1980, 1975, 1971, 1970, 1966, 1965, 1961, 1960, 1956, 1955, 1952, 1950, 1946, 1945, 1941, 1936, 1930, 1926, 1925, 1922, 1921, 1920
505 32ND	2013, 2008, 2003, 2002, 2001, 1997, 1995, 1992, 1991, 1986, 1975, 1971, 1970, 1966, 1965, 1961, 1960, 1956, 1955, 1952, 1950, 1946, 1945, 1941, 1936, 1930, 1926, 1925, 1922, 1921, 1920
505 32ND NEWPORT BEACH	2013, 2008, 2003, 2002, 2001, 1997, 1995, 1992, 1991, 1986, 1980, 1971, 1970, 1966, 1965, 1961, 1960, 1956, 1955, 1952, 1950, 1946, 1945, 1941, 1936, 1930, 1926, 1925, 1922, 1921, 1920
505 32ND ST	2013, 2008, 2003, 2001, 1997, 1995, 1992, 1980, 1971, 1965, 1961, 1960, 1956, 1952, 1950, 1946, 1945, 1941, 1936, 1930, 1926, 1925, 1922, 1921, 1920
505 35TH	2013, 2008, 2003, 2002, 2001, 1997, 1995, 1992, 1991, 1975, 1971, 1970, 1966, 1965, 1961, 1960, 1956, 1955, 1952, 1950, 1946, 1945, 1941, 1936, 1930, 1926, 1925, 1922, 1921, 1920
505 35TH ST	2013, 2008, 2003, 2002, 2001, 1997, 1995, 1992, 1980, 1975, 1971, 1966, 1965, 1961, 1960, 1956, 1952, 1950, 1946, 1945, 1941, 1936, 1930, 1926, 1925, 1922, 1921, 1920
505 CLUB HOUSE AVE	2013, 2008, 2003, 2001, 1997, 1995, 1992, 1991, 1986, 1980, 1975, 1971, 1970, 1966, 1965, 1961, 1960, 1956, 1955, 1952, 1950, 1946, 1945, 1941, 1936, 1930, 1926, 1925, 1922, 1921, 1920
505 CLUBHOUSE AVE	2013, 2008, 2003, 2002, 2001, 1997, 1995, 1992, 1991, 1986, 1980, 1971, 1970, 1966, 1965, 1961, 1960, 1956, 1955, 1952, 1950, 1946, 1945, 1941, 1936, 1930, 1926, 1925, 1922, 1921, 1920
505 CLUBHOUSE LN	2013, 2008, 2003, 2002, 2001, 1997, 1995, 1992, 1991, 1986, 1980, 1975, 1971, 1966, 1965, 1961, 1960, 1956, 1955, 1952, 1950, 1946, 1945, 1941, 1936, 1930, 1926, 1925, 1922, 1921, 1920
506 31ST	2013, 2008, 2003, 2002, 2001, 1997, 1992, 1991, 1980, 1975, 1971, 1966, 1965, 1961, 1960, 1956, 1955, 1952, 1950, 1946, 1945, 1941, 1936, 1930, 1926, 1925, 1922, 1921, 1920

Address Researched	Address Not Identified in Research Source
506 31ST NB	2013, 2008, 2003, 2002, 2001, 1997, 1995, 1992, 1991, 1986, 1980, 1975, 1971, 1966, 1965, 1961, 1960, 1956, 1955, 1952, 1950, 1946, 1945, 1941, 1936, 1930, 1926, 1925, 1922, 1921, 1920
506 31ST ST	2013, 2008, 2003, 2001, 1997, 1992, 1991, 1986, 1980, 1971, 1965, 1961, 1960, 1956, 1952, 1950, 1946, 1945, 1941, 1936, 1930, 1926, 1925, 1922, 1921, 1920
506 31ST ST	2002, 2001, 1997, 1995, 1992, 1991, 1986, 1980, 1975, 1971, 1970, 1966, 1965, 1961, 1960, 1956, 1955, 1952, 1950, 1946, 1945, 1941, 1936, 1930, 1926, 1925, 1922, 1921, 1920
506 35TH	2013, 2008, 2003, 2002, 2001, 1997, 1992, 1991, 1980, 1975, 1971, 1970, 1966, 1965, 1961, 1960, 1956, 1955, 1952, 1950, 1946, 1945, 1941, 1936, 1930, 1926, 1925, 1922, 1921, 1920
506 35TH ST	2013, 2008, 2003, 2001, 1997, 1995, 1992, 1986, 1980, 1971, 1965, 1961, 1960, 1956, 1955, 1952, 1946, 1945, 1941, 1936, 1930, 1926, 1925, 1922, 1921, 1920
506 CLUB HOUSE AVE	2013, 2008, 2003, 2001, 1997, 1995, 1992, 1991, 1986, 1980, 1975, 1971, 1970, 1966, 1965, 1961, 1960, 1956, 1955, 1952, 1950, 1946, 1945, 1941, 1936, 1930, 1926, 1925, 1922, 1921, 1920
506 CLUBHOUSE AVE	2013, 2008, 2003, 2002, 2001, 1997, 1995, 1992, 1991, 1986, 1980, 1975, 1971, 1970, 1965, 1961, 1960, 1956, 1955, 1952, 1950, 1946, 1945, 1941, 1936, 1930, 1926, 1925, 1922, 1921, 1920
507 35TH	2013, 2008, 2003, 2002, 2001, 1997, 1992, 1991, 1975, 1971, 1970, 1966, 1965, 1961, 1960, 1956, 1955, 1952, 1950, 1946, 1945, 1941, 1936, 1930, 1926, 1925, 1922, 1921, 1920
507 35TH ST	2013, 2008, 2003, 2001, 1997, 1995, 1992, 1991, 1980, 1971, 1970, 1965, 1961, 1960, 1956, 1952, 1946, 1945, 1941, 1936, 1930, 1926, 1925, 1922, 1921, 1920
507 CLUB HOUSE AVE	2013, 2008, 2003, 2001, 1997, 1995, 1992, 1991, 1986, 1980, 1975, 1971, 1970, 1966, 1965, 1961, 1960, 1956, 1955, 1952, 1950, 1946, 1945, 1941, 1936, 1930, 1926, 1925, 1922, 1921, 1920
507 CLUBHOUSE AVE	2013, 2008, 2003, 2002, 2001, 1997, 1995, 1992, 1991, 1986, 1975, 1971, 1970, 1966, 1965, 1961, 1960, 1956, 1955, 1952, 1946, 1945, 1941, 1936, 1930, 1926, 1925, 1922, 1921, 1920
507 CLUBHOUSE DR	2013, 2008, 2003, 2002, 2001, 1997, 1995, 1992, 1991, 1986, 1980, 1975, 1971, 1970, 1966, 1965, 1961, 1960, 1956, 1952, 1950, 1946, 1945, 1941, 1936, 1930, 1926, 1925, 1922, 1921, 1920
507 CLUBHOUSE LN	2013, 2008, 2003, 2002, 2001, 1997, 1995, 1992, 1991, 1986, 1980, 1975, 1971, 1965, 1961, 1960, 1956, 1955, 1952, 1950, 1946, 1945, 1941, 1936, 1930, 1926, 1925, 1922, 1921, 1920
508 31ST	2013, 2008, 2003, 2002, 2001, 1997, 1995, 1992, 1991, 1975, 1971, 1970, 1966, 1965, 1961, 1960, 1956, 1955, 1952, 1950, 1946, 1945, 1941, 1936, 1930, 1926, 1925, 1922, 1921, 1920
508 31ST ST	2013, 2008, 2003, 2001, 1997, 1995, 1992, 1986, 1980, 1971, 1970, 1965, 1961, 1960, 1956, 1952, 1950, 1945, 1941, 1936, 1930, 1926, 1925, 1922, 1921, 1920
508 35TH	2013, 2008, 2003, 2002, 2001, 1997, 1995, 1992, 1975, 1971, 1970, 1966, 1965, 1961, 1960, 1956, 1955, 1952, 1950, 1946, 1945, 1941, 1936, 1930, 1926, 1925, 1922, 1921, 1920
508 35TH ST	2013, 2008, 2003, 2001, 1997, 1992, 1980, 1971, 1965, 1961, 1960, 1956, 1955, 1952, 1945, 1941, 1936, 1930, 1926, 1925, 1922, 1921, 1920
508 CLUB HOUSE AVE	2013, 2008, 2003, 2001, 1997, 1995, 1992, 1991, 1986, 1980, 1975, 1971, 1970, 1966, 1965, 1961, 1960, 1956, 1955, 1952, 1950, 1946, 1945, 1941, 1936, 1930, 1926, 1925, 1922, 1921, 1920

Address Researched	Address Not Identified in Research Source
508 CLUBHOUSE AVE	2013, 2008, 2003, 2002, 2001, 1997, 1995, 1992, 1971, 1970, 1966, 1965, 1961, 1960, 1956, 1955, 1952, 1950, 1946, 1945, 1941, 1936, 1930, 1926, 1925, 1921, 1920
508 CLUBHOUSE DR	2013, 2008, 2003, 2002, 2001, 1997, 1995, 1992, 1991, 1986, 1980, 1975, 1971, 1970, 1966, 1965, 1961, 1960, 1956, 1952, 1950, 1946, 1945, 1941, 1936, 1930, 1926, 1925, 1922, 1921, 1920
509 31ST	2013, 2008, 2003, 2002, 2001, 1997, 1992, 1991, 1986, 1975, 1971, 1970, 1966, 1965, 1961, 1960, 1956, 1955, 1952, 1950, 1946, 1945, 1941, 1936, 1930, 1926, 1925, 1922, 1921, 1920
509 31ST ST	2013, 2008, 2003, 2001, 1997, 1992, 1980, 1975, 1971, 1966, 1965, 1961, 1960, 1956, 1955, 1952, 1950, 1945, 1941, 1936, 1930, 1926, 1925, 1922, 1921, 1920
509 31ST ST	2002, 2001, 1997, 1995, 1992, 1991, 1986, 1980, 1975, 1971, 1970, 1966, 1965, 1961, 1960, 1956, 1955, 1952, 1950, 1946, 1945, 1941, 1936, 1930, 1926, 1925, 1922, 1921, 1920
509 35TH	2013, 2008, 2003, 2002, 2001, 1997, 1992, 1991, 1986, 1975, 1971, 1970, 1966, 1965, 1961, 1960, 1956, 1955, 1952, 1950, 1946, 1945, 1941, 1936, 1930, 1926, 1925, 1922, 1921, 1920
509 35TH ST	2013, 2008, 2003, 2002, 2001, 1997, 1995, 1992, 1980, 1975, 1971, 1970, 1966, 1965, 1961, 1960, 1956, 1955, 1952, 1950, 1946, 1945, 1941, 1936, 1930, 1926, 1925, 1922, 1921, 1920
510 31ST	2013, 2008, 2003, 2002, 2001, 1997, 1992, 1975, 1971, 1970, 1966, 1965, 1961, 1960, 1956, 1955, 1952, 1950, 1946, 1945, 1941, 1936, 1930, 1926, 1925, 1922, 1921, 1920
510 31ST ST	2013, 2008, 2003, 2001, 1997, 1992, 1986, 1980, 1971, 1965, 1961, 1960, 1956, 1952, 1950, 1946, 1945, 1941, 1936, 1930, 1926, 1925, 1922, 1921, 1920
510 31ST ST	2002, 2001, 1997, 1995, 1992, 1991, 1986, 1980, 1975, 1971, 1970, 1966, 1965, 1961, 1960, 1956, 1955, 1952, 1950, 1946, 1945, 1941, 1936, 1930, 1926, 1925, 1922, 1921, 1920
510 35TH	2013, 2008, 2003, 2002, 2001, 1997, 1995, 1992, 1991, 1975, 1971, 1970, 1966, 1965, 1961, 1960, 1956, 1955, 1952, 1950, 1946, 1945, 1941, 1936, 1930, 1926, 1925, 1922, 1921, 1920
510 35TH ST	2013, 2008, 2003, 2002, 2001, 1997, 1995, 1992, 1991, 1986, 1980, 1971, 1970, 1965, 1961, 1960, 1956, 1952, 1950, 1946, 1945, 1941, 1936, 1930, 1926, 1925, 1922, 1921, 1920
510 CLUB HOUSE AVE	2013, 2008, 2003, 2001, 1997, 1995, 1992, 1991, 1986, 1980, 1975, 1971, 1970, 1966, 1965, 1961, 1960, 1956, 1955, 1952, 1950, 1946, 1945, 1941, 1936, 1930, 1926, 1925, 1922, 1921, 1920
511 31ST ST	2013, 2008, 2003, 2001, 1997, 1995, 1992, 1991, 1986, 1980, 1975, 1971, 1966, 1965, 1961, 1960, 1956, 1952, 1946, 1945, 1941, 1936, 1930, 1926, 1925, 1921, 1920
511 35TH	2013, 2008, 2003, 2002, 2001, 1997, 1992, 1980, 1975, 1971, 1970, 1966, 1965, 1961, 1960, 1956, 1955, 1952, 1950, 1946, 1945, 1941, 1936, 1930, 1926, 1925, 1922, 1921, 1920
511 35TH ST	2013, 2008, 2003, 2001, 1997, 1995, 1992, 1980, 1971, 1966, 1965, 1961, 1960, 1956, 1952, 1950, 1946, 1945, 1941, 1936, 1930, 1926, 1925, 1922, 1921, 1920
512 31ST ST	2013, 2008, 2003, 2002, 2001, 1997, 1995, 1992, 1980, 1971, 1970, 1965, 1961, 1960, 1956, 1952, 1950, 1946, 1945, 1941, 1936, 1930, 1926, 1925, 1922, 1921, 1920
512 35TH	2013, 2008, 2003, 2002, 2001, 1997, 1995, 1992, 1986, 1980, 1975, 1971, 1970, 1966, 1965, 1961, 1960, 1956, 1955, 1952, 1950, 1946, 1945, 1941, 1936, 1930, 1926, 1925, 1922, 1921, 1920

Address Researched	Address Not Identified in Research Source
512 35TH ST	2013, 2008, 2003, 2001, 1997, 1995, 1992, 1991, 1986, 1980, 1975, 1971, 1970, 1966, 1965, 1961, 1960, 1956, 1955, 1952, 1946, 1945, 1941, 1936, 1930, 1926, 1925, 1922, 1921, 1920
512 CLUB HOUSE AVE	2013, 2008, 2003, 2001, 1997, 1995, 1992, 1991, 1986, 1980, 1975, 1971, 1970, 1966, 1965, 1961, 1960, 1956, 1955, 1952, 1950, 1946, 1945, 1941, 1936, 1930, 1926, 1925, 1922, 1921, 1920
512 CLUBHOUSE AVE	2013, 2008, 2003, 2002, 2001, 1997, 1995, 1992, 1991, 1986, 1980, 1971, 1970, 1965, 1961, 1960, 1956, 1955, 1952, 1945, 1941, 1936, 1930, 1926, 1925, 1922, 1921, 1920
512 CLUBHOUSE DR	2013, 2008, 2003, 2002, 2001, 1997, 1995, 1992, 1991, 1986, 1980, 1975, 1971, 1970, 1966, 1965, 1961, 1960, 1956, 1952, 1950, 1946, 1945, 1941, 1936, 1930, 1926, 1925, 1922, 1921, 1920
513 35TH	2013, 2008, 2003, 2002, 2001, 1997, 1995, 1992, 1991, 1986, 1975, 1971, 1970, 1966, 1965, 1961, 1960, 1956, 1955, 1952, 1950, 1946, 1945, 1941, 1936, 1930, 1926, 1925, 1922, 1921, 1920
513 35TH ST	2013, 2008, 2003, 2001, 1997, 1995, 1992, 1980, 1971, 1970, 1965, 1961, 1960, 1956, 1955, 1952, 1950, 1946, 1945, 1941, 1936, 1930, 1926, 1925, 1922, 1921, 1920
514 CLUB HOUSE AVE	2013, 2008, 2003, 2001, 1997, 1995, 1992, 1991, 1986, 1980, 1975, 1971, 1970, 1966, 1965, 1961, 1960, 1956, 1955, 1952, 1950, 1946, 1945, 1941, 1936, 1930, 1926, 1925, 1922, 1921, 1920
514 CLUBHOUSE AVE	2013, 2008, 2003, 2002, 2001, 1997, 1992, 1991, 1980, 1971, 1970, 1965, 1961, 1960, 1956, 1955, 1952, 1950, 1946, 1945, 1941, 1936, 1930, 1926, 1925, 1922, 1921, 1920
514 CLUBHOUSE AVE	2013, 2003, 2002, 2001, 1997, 1995, 1992, 1991, 1986, 1980, 1975, 1971, 1970, 1966, 1965, 1961, 1960, 1956, 1955, 1952, 1950, 1946, 1945, 1941, 1936, 1930, 1926, 1925, 1922, 1921, 1920
514 CLUBHOUSE LN	2013, 2008, 2003, 2002, 2001, 1997, 1995, 1992, 1991, 1986, 1980, 1975, 1971, 1966, 1965, 1961, 1960, 1956, 1955, 1952, 1950, 1946, 1945, 1941, 1936, 1930, 1926, 1925, 1922, 1921, 1920
515 35TH	2013, 2008, 2003, 2002, 2001, 1997, 1992, 1991, 1986, 1975, 1971, 1970, 1966, 1965, 1961, 1960, 1956, 1955, 1952, 1950, 1946, 1945, 1941, 1936, 1930, 1926, 1925, 1922, 1921, 1920
515 35TH ST	2013, 2008, 2003, 2001, 1997, 1995, 1992, 1991, 1980, 1971, 1970, 1966, 1965, 1961, 1960, 1956, 1952, 1945, 1941, 1936, 1930, 1926, 1925, 1922, 1921, 1920
516 35TH	2013, 2008, 2003, 2002, 2001, 1997, 1995, 1992, 1991, 1975, 1971, 1970, 1966, 1965, 1961, 1960, 1956, 1955, 1952, 1950, 1946, 1945, 1941, 1936, 1930, 1926, 1925, 1922, 1921, 1920
516 35TH ST	2013, 2008, 2003, 2001, 1997, 1995, 1992, 1986, 1980, 1971, 1970, 1966, 1965, 1961, 1960, 1956, 1955, 1952, 1950, 1946, 1945, 1941, 1936, 1930, 1926, 1925, 1922, 1921, 1920
516 CLUB HOUSE AVE	2013, 2008, 2003, 2001, 1997, 1995, 1992, 1991, 1986, 1980, 1975, 1971, 1970, 1966, 1965, 1961, 1960, 1956, 1955, 1952, 1950, 1946, 1945, 1941, 1936, 1930, 1926, 1925, 1922, 1921, 1920
516 CLUBHOUSE AVE	2013, 2008, 2003, 2002, 2001, 1997, 1995, 1992, 1991, 1986, 1980, 1971, 1970, 1965, 1961, 1960, 1956, 1952, 1946, 1945, 1941, 1936, 1930, 1926, 1925, 1922, 1921, 1920
516 CLUBHOUSE AVE	2013, 2003, 2002, 2001, 1997, 1995, 1992, 1991, 1986, 1980, 1975, 1971, 1970, 1966, 1965, 1961, 1960, 1956, 1955, 1952, 1950, 1946, 1945, 1941, 1936, 1930, 1926, 1925, 1922, 1921, 1920

Address Researched	Address Not Identified in Research Source
517 35TH	2013, 2008, 2003, 2002, 2001, 1997, 1992, 1991, 1986, 1980, 1975, 1971, 1970, 1966, 1965, 1961, 1960, 1956, 1955, 1952, 1950, 1946, 1945, 1941, 1936, 1930, 1926, 1925, 1922, 1921, 1920
517 35TH ST	2013, 2008, 2002, 2001, 1997, 1995, 1992, 1991, 1986, 1980, 1975, 1971, 1970, 1966, 1965, 1961, 1960, 1956, 1955, 1952, 1950, 1946, 1945, 1941, 1936, 1930, 1926, 1925, 1922, 1921, 1920
517 35TH ST	2013, 2008, 2003, 2001, 1997, 1995, 1992, 1991, 1980, 1971, 1970, 1966, 1965, 1961, 1960, 1956, 1955, 1952, 1950, 1946, 1945, 1941, 1936, 1930, 1926, 1925, 1922, 1921, 1920
519 35TH	2013, 2008, 2003, 2002, 2001, 1997, 1995, 1992, 1991, 1986, 1975, 1971, 1970, 1966, 1965, 1961, 1960, 1956, 1955, 1952, 1950, 1946, 1945, 1941, 1936, 1930, 1926, 1925, 1922, 1921, 1920
519 35TH ST	2013, 2008, 2003, 2001, 1997, 1995, 1992, 1991, 1986, 1980, 1971, 1970, 1965, 1961, 1960, 1956, 1952, 1945, 1941, 1936, 1930, 1926, 1925, 1922, 1921, 1920
521 35 S 1	2013, 2008, 2003, 2002, 2001, 1997, 1992, 1991, 1986, 1980, 1975, 1971, 1970, 1966, 1965, 1961, 1960, 1956, 1955, 1952, 1950, 1946, 1945, 1941, 1936, 1930, 1926, 1925, 1922, 1921, 1920
521 35TH ST	2013, 2008, 2003, 2002, 2001, 1997, 1995, 1992, 1986, 1980, 1975, 1971, 1970, 1966, 1965, 1961, 1960, 1956, 1955, 1952, 1950, 1946, 1945, 1941, 1936, 1930, 1926, 1925, 1922, 1921, 1920
522 CLUB HOUSE AVE	2013, 2008, 2003, 2001, 1997, 1995, 1992, 1991, 1986, 1980, 1975, 1971, 1970, 1966, 1965, 1961, 1960, 1956, 1955, 1952, 1950, 1946, 1945, 1941, 1936, 1930, 1926, 1925, 1922, 1921, 1920
522 CLUBHOUSE AVE	2013, 2008, 2003, 2002, 2001, 1997, 1995, 1992, 1991, 1986, 1971, 1970, 1965, 1961, 1960, 1956, 1955, 1952, 1950, 1946, 1945, 1941, 1936, 1930, 1926, 1925, 1922, 1921, 1920
522 CLUBHOUSE DR	2013, 2008, 2003, 2002, 2001, 1997, 1995, 1992, 1991, 1986, 1980, 1975, 1971, 1970, 1966, 1965, 1961, 1960, 1956, 1952, 1950, 1946, 1945, 1941, 1936, 1930, 1926, 1925, 1922, 1921, 1920
522 CLUBHOUSE LN	2013, 2008, 2003, 2002, 2001, 1997, 1995, 1992, 1991, 1986, 1980, 1975, 1971, 1966, 1965, 1961, 1960, 1956, 1955, 1952, 1950, 1946, 1945, 1941, 1936, 1930, 1926, 1925, 1922, 1921, 1920
524 CLUB HOUSE AVE	2013, 2008, 2003, 2001, 1997, 1995, 1992, 1991, 1986, 1980, 1975, 1971, 1970, 1966, 1965, 1961, 1960, 1956, 1955, 1952, 1950, 1946, 1945, 1941, 1936, 1930, 1926, 1925, 1922, 1921, 1920
524 CLUBHOUSE AVE	2013, 2008, 2003, 2002, 2001, 1997, 1992, 1991, 1971, 1970, 1966, 1965, 1961, 1960, 1956, 1955, 1952, 1950, 1946, 1945, 1941, 1936, 1930, 1926, 1925, 1922, 1921, 1920
524 CLUBHOUSE AVE N	2013, 2008, 2003, 2002, 2001, 1997, 1995, 1992, 1986, 1980, 1975, 1971, 1970, 1966, 1965, 1961, 1960, 1956, 1955, 1952, 1950, 1946, 1945, 1941, 1936, 1930, 1926, 1925, 1922, 1921, 1920
526 34TH ST	2013, 2008, 2003, 2002, 2001, 1997, 1995, 1992, 1986, 1980, 1975, 1971, 1970, 1966, 1965, 1961, 1960, 1956, 1955, 1952, 1950, 1946, 1945, 1941, 1936, 1930, 1926, 1925, 1922, 1921, 1920
540 34TH ST	2013, 2008, 2003, 2002, 2001, 1997, 1995, 1992, 1986, 1980, 1975, 1971, 1970, 1966, 1965, 1961, 1960, 1956, 1955, 1952, 1950, 1946, 1945, 1941, 1936, 1930, 1926, 1925, 1922, 1921, 1920
582 35 Z 4	2013, 2008, 2003, 2002, 2001, 1997, 1995, 1992, 1986, 1980, 1975, 1971, 1970, 1966, 1965, 1961, 1960, 1956, 1955, 1952, 1950, 1946, 1945, 1941, 1936, 1930, 1926, 1925, 1922, 1921, 1920

Address Researched	Address Not Identified in Research Source
593 34TH ST	2013, 2008, 2003, 2001, 1997, 1995, 1992, 1991, 1986, 1980, 1975, 1971, 1970, 1966, 1965, 1961, 1960, 1956, 1955, 1952, 1950, 1946, 1945, 1941, 1936, 1930, 1926, 1925, 1922, 1921, 1920
593 35TH ST	2013, 2008, 2003, 2001, 1997, 1995, 1992, 1991, 1986, 1980, 1975, 1971, 1970, 1966, 1965, 1961, 1960, 1956, 1955, 1952, 1950, 1946, 1945, 1941, 1936, 1930, 1926, 1925, 1922, 1921, 1920
595 35TH ST	2013, 2008, 2003, 2001, 1997, 1995, 1992, 1991, 1986, 1980, 1975, 1971, 1970, 1966, 1965, 1961, 1960, 1956, 1955, 1952, 1950, 1946, 1945, 1941, 1936, 1930, 1926, 1925, 1922, 1921, 1920

APPENDIX D

EDR ENVIRONMENTAL DATABASE REPORT



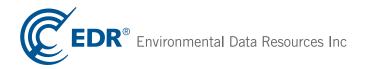
NEWPORT BLVD

NEWPORT BLVD Newport Beach, CA 92663

Inquiry Number: 3765005.1s

October 23, 2013

The EDR Radius Map™ Report with GeoCheck®



440 Wheelers Farms Road Milford, CT 06461 Toll Free: 800.352.0050 www.edrnet.com

TABLE OF CONTENTS

SECTION	PAGE
Executive Summary	ES1
Overview Map	2
Detail Map.	3
Map Findings Summary.	4
Map Findings	6
Orphan Summary	113
Government Records Searched/Data Currency Tracking	GR-1
GEOCHECK ADDENDUM	
Physical Setting Source Addendum	A-1
Physical Setting Source Summary	A-2
Physical Setting SSURGO Soil Map.	A-6
Physical Setting Source Map.	A-8
Physical Setting Source Map Findings.	A-10
Physical Setting Source Records Searched	A-18

Thank you for your business.Please contact EDR at 1-800-352-0050 with any questions or comments.

Disclaimer - Copyright and Trademark Notice

This Report contains certain information obtained from a variety of public and other sources reasonably available to Environmental Data Resources, Inc. It cannot be concluded from this Report that coverage information for the target and surrounding properties does not exist from other sources. NO WARRANTY EXPRESSED OR IMPLIED, IS MADE WHATSOEVER IN CONNECTION WITH THIS REPORT. ENVIRONMENTAL DATA RESOURCES, INC. SPECIFICALLY DISCLAIMS THE MAKING OF ANY SUCH WARRANTIES, INCLUDING WITHOUT LIMITATION, MERCHANTABILITY OR FITNESS FOR A PARTICULAR USE OR PURPOSE. ALL RISK IS ASSUMED BY THE USER. IN NO EVENT SHALL ENVIRONMENTAL DATA RESOURCES, INC. BE LIABLE TO ANYONE, WHETHER ARISING OUT OF ERRORS OR OMISSIONS, NEGLIGENCE, ACCIDENT OR ANY OTHER CAUSE, FOR ANY LOSS OF DAMAGE, INCLUDING, WITHOUT LIMITATION, SPECIAL, INCIDENTAL, CONSEQUENTIAL, OR EXEMPLARY DAMAGES. ANY LIABILITY ON THE PART OF ENVIRONMENTAL DATA RESOURCES, INC. IS STRICTLY LIMITED TO A REFUND OF THE AMOUNT PAID FOR THIS REPORT. Purchaser accepts this Report "AS IS". Any analyses, estimates, ratings, environmental risk levels or risk codes provided in this Report are provided for illustrative purposes only, and are not intended to provide, nor should they be interpreted as providing any facts regarding, or prediction or forecast of, any environmental risk for any property. Only a Phase I Environmental Site Assessment performed by an environmental professional can provide information regarding the environmental risk for any property. Additionally, the information provided in this Report is not to be construed as legal advice.

Copyright 2013 by Environmental Data Resources, Inc. All rights reserved. Reproduction in any media or format, in whole or in part, of any report or map of Environmental Data Resources, Inc., or its affiliates, is prohibited without prior written permission.

EDR and its logos (including Sanborn and Sanborn Map) are trademarks of Environmental Data Resources, Inc. or its affiliates. All other trademarks used herein are the property of their respective owners.

A search of available environmental records was conducted by Environmental Data Resources, Inc (EDR). The report was designed to assist parties seeking to meet the search requirements of EPA's Standards and Practices for All Appropriate Inquiries (40 CFR Part 312), the ASTM Standard Practice for Environmental Site Assessments (E 1527-05) or custom requirements developed for the evaluation of environmental risk associated with a parcel of real estate.

TARGET PROPERTY INFORMATION

ADDRESS

NEWPORT BLVD NEWPORT BEACH, CA 92663

COORDINATES

Latitude (North): 33.6166000 - 33° 36′ 59.76″ Longitude (West): 117.9304000 - 117° 55′ 49.44″

Universal Tranverse Mercator: Zone 11 UTM X (Meters): 413692.1 UTM Y (Meters): 3719841.5

Elevation: 8 ft. above sea level

USGS TOPOGRAPHIC MAP ASSOCIATED WITH TARGET PROPERTY

Target Property Map: 33117-E8 NEWPORT BEACH OE S, CA

Most Recent Revision: 1981

North Map: 33117-F8 NEWPORT BEACH (DIGITAL), CA

Most Recent Revision: 0

AERIAL PHOTOGRAPHY IN THIS REPORT

Photo Year: 2012 Source: USDA

TARGET PROPERTY SEARCH RESULTS

The target property was not listed in any of the databases searched by EDR.

DATABASES WITH NO MAPPED SITES

No mapped sites were found in EDR's search of available ("reasonably ascertainable ") government records either on the target property or within the search radius around the target property for the following databases:

STANDARD ENVIRONMENTAL RECORDS

Federal NPL site list	
NPL	National Priority List

Proposed NPL.....Proposed National Priority List Sites Federal Delisted NPL site list Delisted NPL..... National Priority List Deletions Federal RCRA CORRACTS facilities list CORRACTS...... Corrective Action Report Federal RCRA non-CORRACTS TSD facilities list RCRA-TSDF...... RCRA - Treatment, Storage and Disposal Federal RCRA generators list RCRA-LQG..... RCRA - Large Quantity Generators Federal institutional controls / engineering controls registries US ENG CONTROLS..... Engineering Controls Sites List US INST CONTROL..... Sites with Institutional Controls State- and tribal - equivalent NPL RESPONSE...... State Response Sites State and tribal landfill and/or solid waste disposal site lists SWF/LF..... Solid Waste Information System State and tribal leaking storage tank lists INDIAN LUST..... Leaking Underground Storage Tanks on Indian Land State and tribal registered storage tank lists Aboveground Petroleum Storage Tank Facilities INDIAN UST...... Underground Storage Tanks on Indian Land FEMA UST...... Underground Storage Tank Listing State and tribal voluntary cleanup sites VCP......Voluntary Cleanup Program Properties ADDITIONAL ENVIRONMENTAL RECORDS Local Brownfield lists US BROWNFIELDS..... A Listing of Brownfields Sites Local Lists of Landfill / Solid Waste Disposal Sites WMUDS/SWAT..... Waste Management Unit Database

SWRCY..... Recycler Database

Local Lists of Hazardous waste / Contaminated Sites

HIST Cal-Sites....... Historical Calsites Database Toxic Pits...... Toxic Pits Cleanup Act Sites

Local Land Records

LIENS 2...... CERCLA Lien Information
LIENS...... Environmental Liens Listing
DEED...... Deed Restriction Listing

Other Ascertainable Records

CA BOND EXP. PLAN...... Bond Expenditure Plan Notify 65..... Proposition 65 Records

SURROUNDING SITES: SEARCH RESULTS

Surrounding sites were identified in the following databases.

Elevations have been determined from the USGS Digital Elevation Model and should be evaluated on a relative (not an absolute) basis. Relative elevation information between sites of close proximity should be field verified. Sites with an elevation equal to or higher than the target property have been differentiated below from sites with an elevation lower than the target property.

Page numbers and map identification numbers refer to the EDR Radius Map report where detailed data on individual sites can be reviewed.

Sites listed in **bold italics** are in multiple databases.

Unmappable (orphan) sites are not considered in the foregoing analysis.

STANDARD ENVIRONMENTAL RECORDS

Federal CERCLIS list

CERCLIS: The Comprehensive Environmental Response, Compensation and Liability Information System contains data on potentially hazardous waste sites that have been reported to the USEPA by states, municipalities, private companies and private persons, pursuant to Section 103 of the Comprehensive Environmental Response, Compensation and Liability Act (CERCLA). CERCLIS contains sites which are either proposed to or on the National Priorities List (NPL) and sites which are in the screening and assessment phase for possible inclusion on the NPL.

A review of the CERCLIS list, as provided by EDR, and dated 04/26/2013 has revealed that there is 1 CERCLIS site within approximately 0.25 miles of the target property.

Equal/Higher Elevation	Address	Direction / Distance	Map ID	Page
CAGNEY TRUST	SW CORNER OF 32ND ST &	0 - 1/8 (0.000 mi.)	B2	6

Federal CERCLIS NFRAP site List

CERC-NFRAP: Archived sites are sites that have been removed and archived from the inventory of CERCLIS sites. Archived status indicates that, to the best of EPA's knowledge, assessment at a site has been completed and that EPA has determined no further steps will be taken to list this site on the National Priorities List (NPL), unless information indicates this decision was not appropriate or other considerations require a recommendation for listing at a later time. This decision does not necessarily mean that there is no hazard associated with a given site; it only means that, based upon available information, the location is not judged to be a potential NPL site.

A review of the CERC-NFRAP list, as provided by EDR, and dated 04/26/2013 has revealed that there are 2 CERC-NFRAP sites within approximately 0.25 miles of the target property.

Lower Elevation	Address	Direction / Distance	Map ID	Page
NEWPORT PLATING CO #3	2815 VILLA WAY	SSE 0 - 1/8 (0.111 mi.)	J51	72
NEWPORT PLATING CO	2810 VILLA WAY	SSE 1/8 - 1/4 (0.126 mi.)	J55	76

Federal RCRA generators list

RCRA-SQG: RCRAInfo is EPA's comprehensive information system, providing access to data supporting the Resource Conservation and Recovery Act (RCRA) of 1976 and the Hazardous and Solid Waste Amendments (HSWA) of 1984. The database includes selective information on sites which generate, transport, store, treat and/or dispose of hazardous waste as defined by the Resource Conservation and Recovery Act (RCRA). Small quantity generators (SQGs) generate between 100 kg and 1,000 kg of hazardous waste per month.

A review of the RCRA-SQG list, as provided by EDR, and dated 07/11/2013 has revealed that there are 7 RCRA-SQG sites within approximately 0.25 miles of the target property.

Equal/Higher Elevation	Address	Direction / Distance	Map ID	Page
WORLD OIL CO	3401 NEWPORT B;VD	0 - 1/8 (0.000 mi.)	A6	14
V I P CLEANERS	3121 W BALBOA BLVD	0 - 1/8 (0.000 mi.)	B20	39
PHILIPS ONE HR PHOTO	2825 NEWPORT BLVD	SSE 0 - 1/8 (0.067 mi.)	G32	53
SEA CREST CLEANERS	2825 NEWPORT BLVD UNIT	SSE 0 - 1/8 (0.067 mi.)	G33	54
IMAGE GRAPHIC	3428 VIA LIDO	NE 0 - 1/8 (0.072 mi.)	F34	55
Lower Elevation	Address	Direction / Distance	Map ID	Page
PENINSULA CLEANERS NEWPORT PLATING CO	3305 NEWPORT BLVD 2810 VILLA WAY	0 - 1/8 (0.000 mi.) SSE 1/8 - 1/4 (0.126 mi.)	A13 J55	30 76

Federal ERNS list

ERNS: The Emergency Response Notification System records and stores information on reported releases of oil and hazardous substances. The source of this database is the U.S. EPA.

A review of the ERNS list, as provided by EDR, and dated 12/31/2012 has revealed that there are 16 ERNS sites within approximately 0.25 miles of the target property.

Equal/Higher Elevation	Address	Direction / Distance	Map ID	Page
Not reported	313 33RD STREET	WSW 0 - 1/8 (0.042 mi.)	E29	51
Not reported	3432 VIA OPORTO RD	NNE 0 - 1/8 (0.051 mi.)	F31	53

Equal/Higher Elevation	Address	Direction / Distance	Map ID	Page
Not reported	3450 VIA OPORTO	NE 0 - 1/8 (0.094 mi.)	F40	61
Not reported	3446 VIA OPORTO	NE 0 - 1/8 (0.096 mi.)	F41	62
Not reported	3412 VIA OPORTO	NE 0 - 1/8 (0.102 mi.)	144	65
Not reported	3404 VIA OPORTO	NE 0 - 1/8 (0.104 mi.)	147	68
Not reported	3336 VIA LIDO ST PUBL	E 0 - 1/8 (0.115 mi.)	K53	74
Not reported	2804 LAFAYETTE AVE.	SE 1/8 - 1/4 (0.138 mi.)	J59	81
Not reported	NEWPORT PIER	S 1/8 - 1/4 (0.189 mi.)	L65	90
Not reported	3928 COAST HWY	N 1/8 - 1/4 (0.201 mi.)	N68	93
Not reported	BALBOA BLVD & 37 TH ST	W 1/8 - 1/4 (0.220 mi.)	74	98
Not reported	230 NEWPORT BLVD	NNE 1/8 - 1/4 (0.227 mi.)	P82	108
Lower Elevation	Address	Direction / Distance	Map ID	Page
Not reported	3412 MARCUS AVE	WNW 0 - 1/8 (0.080 mi.)	H36	57
Not reported	3366 VIA LIDO	ENE 1/8 - 1/4 (0.134 mi.)	156	78
Not reported	3322 VIA LIDO	E 1/8 - 1/4 (0.166 mi.)	K62	87
Not reported	CHANNEL NEWPORT 634 LID	ESE 1/8 - 1/4 (0.212 mi.)	M70	93

State- and tribal - equivalent CERCLIS

ENVIROSTOR: The Department of Toxic Substances Control's (DTSC's) Site Mitigation and Brownfields Reuse Program's (SMBRP's) EnviroStor database identifies sites that have known contamination or sites for which there may be reasons to investigate further. The database includes the following site types: Federal Superfund sites (National Priorities List (NPL)); State Response, including Military Facilities and State Superfund; Voluntary Cleanup; and School sites. EnviroStor provides similar information to the information that was available in CalSites, and provides additional site information, including, but not limited to, identification of formerly-contaminated properties that have been released for reuse, properties where environmental deed restrictions have been recorded to prevent inappropriate land uses, and risk characterization information that is used to assess potential impacts to public health and the environment at contaminated sites.

A review of the ENVIROSTOR list, as provided by EDR, and dated 09/05/2013 has revealed that there are 3 ENVIROSTOR sites within approximately 0.25 miles of the target property.

Equal/Higher Elevation	Address	Direction / Distance	Map ID	Page
LIDO CLEANERS Status: Refer: 1248 Local Agency	3424 VIA LIDO	NE 0 - 1/8 (0.074 mi.)	F35	56
Lower Elevation	Address	Direction / Distance	Map ID	Page
NEWPORT PLATING COMPANY #3 Status: Refer: RCRA	2815 VILLA WAY	SSE 0 - 1/8 (0.111 mi.)	J52	73
NEWPORT PLATING COMPANY Status: Refer: Other Agency	2810 VILLA WAY	SSE 1/8 - 1/4 (0.126 mi.)	J54	74

State and tribal leaking storage tank lists

LUST: The Leaking Underground Storage Tank Incident Reports contain an inventory of reported leaking underground storage tank incidents. The data come from the State Water Resources Control Board Leaking Underground Storage Tank Information System.

A review of the LUST list, as provided by EDR, and dated 09/16/2013 has revealed that there are 12 LUST sites within approximately 0.25 miles of the target property.

Equal/Higher Elevation	Address	Direction / Distance	Map ID	Page
CHEVRON #7100 Status: Completed - Case Closed	3531 NEWPORT BLVD	0 - 1/8 (0.000 mi.)	C5	11
UNOCAL #5310 Status: Completed - Case Closed Status: Open - Eligible for Closure	3001 NEWPORT BLVD	0 - 1/8 (0.000 mi.)	D9	17
GERMAN AUTOS Status: Completed - Case Closed	3000 NEWPORT BLVD	0 - 1/8 (0.000 mi.)	D10	24
GERMAN AUTOS NEWPORT BEACH CITY HALL Status: Completed - Case Closed	3000 NEWPORT BLVD 3300 NEWPORT BLVD	0 - 1/8 (0.000 mi.) 0 - 1/8 (0.000 mi.)	D11 A12	26 27
WORLD OIL STATION #42 Status: Completed - Case Closed	3401 NEWPORT BLVD	0 - 1/8 (0.000 mi.)	A17	34
MOBIL Status: Completed - Case Closed	3600 NEWPORT BLVD	N 0 - 1/8 (0.010 mi.)	C25	44
UNDESIGNATED PARKING AREA Status: Completed - Case Closed	2809 NEWPORT	SSE 0 - 1/8 (0.110 mi.)	G49	69
SHELL OIL (FORMER) Status: Completed - Case Closed	3600 COAST	N 1/8 - 1/4 (0.149 mi.)	60	81
HARBOR CLUB MARINA Status: Completed - Case Closed	3333 COAST HWY	NNE 1/8 - 1/4 (0.226 mi.)	077	101
Lower Elevation	Address	Direction / Distance	Map ID	Page
LIDO PARK CONDOMINIUMS Status: Completed - Case Closed	601 LIDO PARK DR	ESE 1/8 - 1/4 (0.193 mi.)	M66	90
DELANEYS Status: Completed - Case Closed	634 LIDO PARK DR	ESE 1/8 - 1/4 (0.212 mi.)	M71	93

State and tribal registered storage tank lists

UST: The Underground Storage Tank database contains registered USTs. USTs are regulated under Subtitle I of the Resource Conservation and Recovery Act (RCRA). The data come from the State Water Resources Control Board's Hazardous Substance Storage Container Database.

A review of the UST list, as provided by EDR, and dated 09/16/2013 has revealed that there are 12 UST sites within approximately 0.25 miles of the target property.

Equal/Higher Elevation	Address	Direction / Distance	Map ID	Page	
CITY OF NEWPORT BEACH	3300 NEWPORT BLVD	0 - 1/8 (0.000 mi.)	A1	6	
WORLD OIL STATION #42	3401 NEWPORT BLVD	0 - 1/8 (0.000 mi.)	A4	9	

Equal/Higher Elevation	Address	Direction / Distance	Map ID	Page	
UNOCAL #5310	3001 NEWPORT BLVD # 531	0 - 1/8 (0.000 mi.)	D8	17	
GERMAN AUTOS	3000 NEWPORT BLVD	0 - 1/8 (0.000 mi.)	D11	26	
CHEVRON STATION #97100	3531 NEWPORT	0 - 1/8 (0.000 mi.)	C18	38	
CITY OF NEWPORT BEACH	3600 NEWPORT BLVD	N 0 - 1/8 (0.010 mi.)	C24	44	
UNDERSIGNED PARKING AREA	2809 NEWPORT BLVD	SSE 0 - 1/8 (0.110 mi.)	G50	72	
UNOCAL #4898	3928 W COAST HWY # 4898	N 1/8 - 1/4 (0.202 mi.)	N69	93	
JERRYS MARINE FUEL SERVICE	3333 W COAST HWY	NNE 1/8 - 1/4 (0.226 mi.)	O80	105	
UNITED OIL #32	3400 W COAST HWY	NNE 1/8 - 1/4 (0.228 mi.)	O83	108	
Lower Elevation	Address	Direction / Distance	Map ID	Page	
601 LIDO	601 LIDO PARK DR	ESE 1/8 - 1/4 (0.193 mi.)	M67	93	
LEVON GUGASIAN	634 LIDO PARK DR	ESE 1/8 - 1/4 (0.212 mi.)	M72	96	

ADDITIONAL ENVIRONMENTAL RECORDS

Local Lists of Registered Storage Tanks

CA FID UST: The Facility Inventory Database contains active and inactive underground storage tank locations. The source is the State Water Resource Control Board.

A review of the CA FID UST list, as provided by EDR, and dated 10/31/1994 has revealed that there are 4 CA FID UST sites within approximately 0.25 miles of the target property.

Equal/Higher Elevation	Address	Direction / Distance	Map ID	Page	
UNOCAL #5310	3001 NEWPORT BLVD	0 - 1/8 (0.000 mi.)	D9	17	
CITY OF NEWPORT BEACH	3300 NEWPORT BLVD	0 - 1/8 (0.000 mi.)	A14	31	
WORLD OIL STATION #42	3401 NEWPORT BLVD	0 - 1/8 (0.000 mi.)	A17	34	
JERRYS MARINE FUEL SERVICE	3333 W COAST HWY	NNE 1/8 - 1/4 (0.226 mi.)	O78	103	

HIST UST: Historical UST Registered Database.

A review of the HIST UST list, as provided by EDR, and dated 10/15/1990 has revealed that there are 6 HIST UST sites within approximately 0.25 miles of the target property.

Equal/Higher Elevation	Address	Direction / Distance	Map ID	Page	
WORLD OIL CO	3401 NEWPORT B;VD	0 - 1/8 (0.000 mi.)	A6	14	
97100	3531 NEWPORT BLVD	0 - 1/8 (0.000 mi.)	C7	16	
NEWPORT BEACH CITY HALL	3300 NEWPORT BLVD	0 - 1/8 (0.000 mi.)	A12	27	
UNION OIL SERVICE STATION #531	3001 NEWPORT BLVD	0 - 1/8 (0.001 mi.)	D21	40	
JERRYS MARINE FUEL SERVICE	3333 W COAST HWY	NNE 1/8 - 1/4 (0.226 mi.)	O79	104	
BALBOA BOAT YARD, INC.	2414 NEWPORT BLVD	SSE 1/8 - 1/4 (0.245 mi.)	85	110	

SWEEPS UST: Statewide Environmental Evaluation and Planning System. This underground storage tank listing was updated and maintained by a company contacted by the SWRCB in the early 1990's. The listing is no longer updated or maintained. The local agency is the contact for more information on a site on the SWEEPS list.

A review of the SWEEPS UST list, as provided by EDR, and dated 06/01/1994 has revealed that there are 4 SWEEPS UST sites within approximately 0.25 miles of the target property.

Equal/Higher Elevation	Address	Direction / Distance	Map ID	Page	
CITY OF NEWPORT BEACH	3300 NEWPORT BLVD	0 - 1/8 (0.000 mi.)	A1	6	
WORLD OIL STATION #42	3401 NEWPORT BLVD	0 - 1/8 (0.000 mi.)	A4	9	
UNOCAL #5310	3001 NEWPORT BLVD	0 - 1/8 (0.000 mi.)	D9	17	
JERRYS MARINE FUEL SERVICE	3333 W COAST HWY	NNE 1/8 - 1/4 (0.226 mi.)	O80	105	

Records of Emergency Release Reports

CHMIRS: The California Hazardous Material Incident Report System contains information on reported hazardous material incidents, i.e., accidental releases or spills. The source is the California Office of Emergency Services.

A review of the CHMIRS list, as provided by EDR, and dated 03/12/2013 has revealed that there are 29 CHMIRS sites within approximately 0.25 miles of the target property.

Equal/Higher Elevation	Address	Direction / Distance	Map ID	Page
Not reported Date Completed: 06-FEB-91	3300 NEWPORT BLVD.	0 - 1/8 (0.000 mi.)	A3	8
Not reported Not reported Not reported Not reported Not reported Not reported Date Completed: 18-MAR-91	3500 NEWPORT BLVD, LIDO 3431 NEWPORT BLVD 3445 NEWPORT BLVD. 3206 MARCUS STREET 3112 NEWPORT BLVD 3531 NEWPORT BLVD./SHOR	0 - 1/8 (0.000 mi.) 0 - 1/8 (0.000 mi.) 0 - 1/8 (0.000 mi.) 0 - 1/8 (0.001 mi.) S 0 - 1/8 (0.003 mi.) R NNW 0 - 1/8 (0.036 mi.)	C15 A16 A19 E22 B23 C27	31 33 38 41 43 48
Not reported Date Completed: 11-JUN-90	313 33RD STREET	WSW 0 - 1/8 (0.042 mi.)	E28	50
Not reported Not reported Not reported Date Completed: 09-SEP-90	2902 NEWPORT BLVD 221 32ND ST 3450 VIA OPORTO	SSE 0 - 1/8 (0.046 mi.) SW 0 - 1/8 (0.093 mi.) NE 0 - 1/8 (0.094 mi.)	D30 38 F39	51 59 60
Not reported Date Completed: 16-OCT-90	3432 VIA OPORTO	NE 0 - 1/8 (0.099 mi.)	F42	62
Not reported Date Completed: 01-JUN-91	3412 VIA OPORTO	NE 0 - 1/8 (0.102 mi.)	143	63
Not reported Not reported Not reported Not reported Date Completed: 15-SEP-90	3404 VIA OPORTO, LIDO M 3405 VIA OPORTO 316 35S (WELL) 2806 LAFAYETTE AVENUE	NE 0 - 1/8 (0.104 mi.) NE 0 - 1/8 (0.104 mi.) W 0 - 1/8 (0.108 mi.) SE 1/8 - 1/4 (0.137 mi.)	145 146 H48 J58	65 66 68 80
Not reported Not reported Not reported Not reported	2700 NEWPORT BLVD, SLIP 3333 PACIFIC COAST HWY 3333 WEST COAST HWY 230 NEWPORT BLVD	SSE 1/8 - 1/4 (0.169 mi.) NNE 1/8 - 1/4 (0.226 mi.) NNE 1/8 - 1/4 (0.226 mi.) NNE 1/8 - 1/4 (0.227 mi.)	L64 O75 O76 P81	89 98 99 107

Equal/Higher Elevation	Address	Direction / Distance	Map ID	Page	
Not reported Date Completed: 06-APR-90	3300 W. COAST HWY	NNE 1/8 - 1/4 (0.244 mi.)	O84	109	
Not reported	3335 WEST PACIFIC COAST	NNE 1/8 - 1/4 (0.246 mi.)	O86	111	
Lower Elevation	Address	Direction / Distance	Map ID	Page	
Not reported Date Completed: 10-JUN-90	3300 MARCUS AVENUE	WSW 0 - 1/8 (0.014 mi.)	E26	47	
Not reported Not reported Not reported Date Completed: 16-DEC-91	3410 MARCUS 3366 VIA LIDO 3010 LAFAYETTE AVENUE	WNW 0 - 1/8 (0.082 mi.) ENE 1/8 - 1/4 (0.135 mi.) SE 1/8 - 1/4 (0.150 mi.)	H37 I57 61	57 78 86	
Not reported Not reported	3322 VIA LIDO 634 LIDO PARK DR.	E 1/8 - 1/4 (0.166 mi.) ESE 1/8 - 1/4 (0.212 mi.)	K63 M73	87 96	

Other Ascertainable Records

Cortese: The sites for the list are designated by the State Water Resource Control Board (LUST), the Integrated Waste Board (SWF/LS), and the Department of Toxic Substances Control (Cal-Sites).

A review of the Cortese list, as provided by EDR, and dated 07/05/2013 has revealed that there is 1 Cortese site within approximately 0.25 miles of the target property.

Lower Elevation	Address	Direction / Distance	Map ID	Page
NEWPORT PLATING COMPANY	2810 VILLA WAY	SSE 1/8 - 1/4 (0.126 mi.)	J54	74

HIST CORTESE: The sites for the list are designated by the State Water Resource Control Board [LUST], the Integrated Waste Board [SWF/LS], and the Department of Toxic Substances Control [CALSITES]. This listing is no longer updated by the state agency.

A review of the HIST CORTESE list, as provided by EDR, and dated 04/01/2001 has revealed that there are 10 HIST CORTESE sites within approximately 0.25 miles of the target property.

Equal/Higher Elevation	Address	Direction / Distance	Map ID	Page
CHEVRON #7100	3531 NEWPORT BLVD 0 - 1/8 (0.000 mi.)		C5	11
UNOCAL #5310	3001 NEWPORT BLVD	0 - 1/8 (0.000 mi.)	D9	17
GERMAN AUTOS	3000 NEWPORT BLVD	0 - 1/8 (0.000 mi.)	D10	24
NEWPORT BEACH CITY HALL	3300 NEWPORT BLVD	0 - 1/8 (0.000 mi.)	A12	27
WORLD OIL STATION #42	3401 NEWPORT BLVD	0 - 1/8 (0.000 mi.)	A17	34
MOBIL	3600 NEWPORT BLVD	N 0 - 1/8 (0.010 mi.)	C25	44
UNDESIGNATED PARKING AREA	2809 NEWPORT	SSE 0 - 1/8 (0.110 mi.)	G49	69
HARBOR CLUB MARINA	3333 COAST HWY	NNE 1/8 - 1/4 (0.226 mi.)	077	101
Lower Elevation	Address	Direction / Distance	Map ID	Page
NEWPORT PLATING COMPANY	2810 VILLA WAY	SSE 1/8 - 1/4 (0.126 mi.)	J54	74
DELANEYS	634 LIDO PARK DR	ESE 1/8 - 1/4 (0.212 mi.)	M71	93

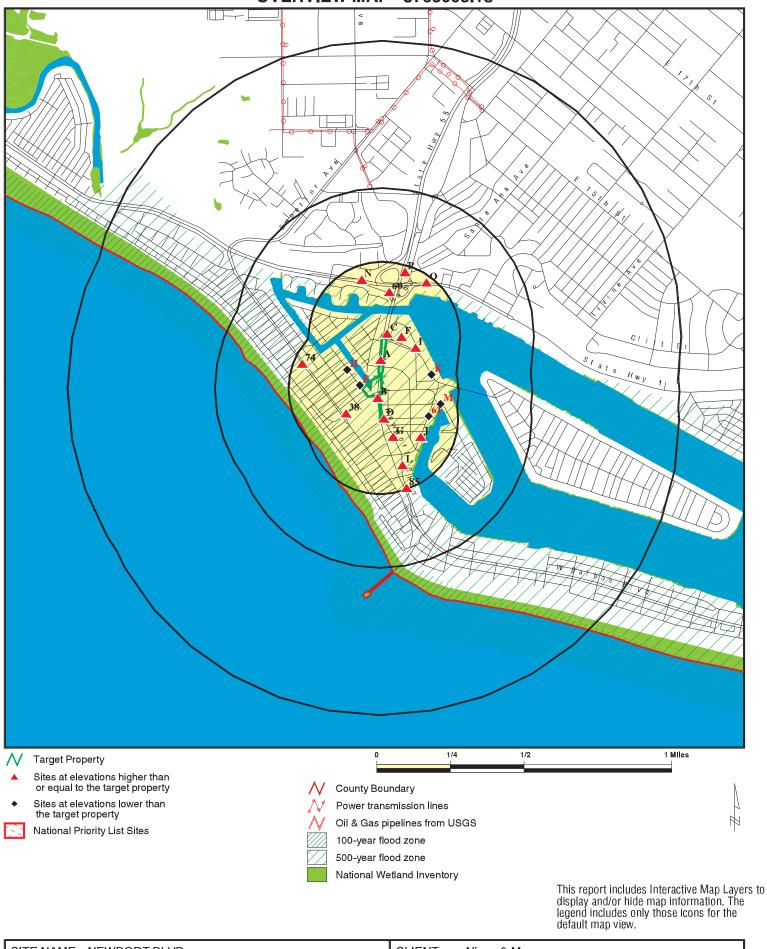
Due to poor or inadequate address information, the following sites were not mapped. Count: 4 records

Site Name

GW CLEANUP-N.B.,PCH & BAL SOUTH BASIN OIL CO WELL #1 SCHAEFER RANCH DUNKEL BROS PROPERTY Database(s)

HIST CORTESE CERC-NFRAP HIST UST ENVIROSTOR

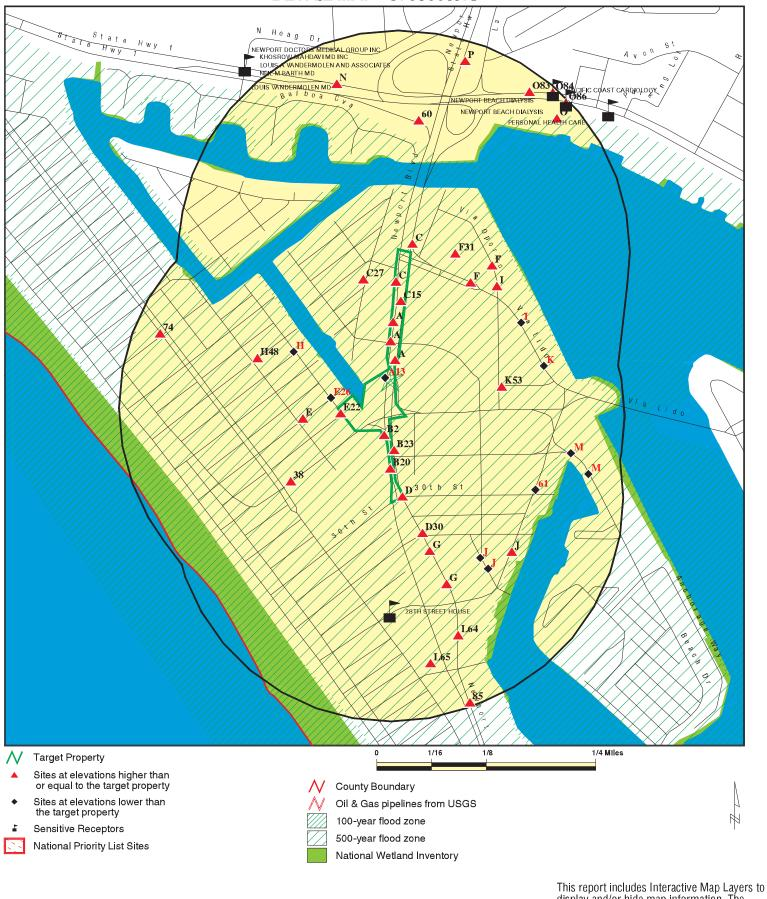
OVERVIEW MAP - 3765005.1s



SITE NAME: NEWPORT BLVD
ADDRESS: NEWPORT BLVD
Newport Beach CA 92663
LAT/LONG: 33.6166 / 117.9304

CLIENT: Ninyo & Moore
CONTACT: Beth Padgett
INQUIRY #: 3765005.1s
DATE: October 23, 2013 3:46 pm

DETAIL MAP - 3765005.1s



This report includes Interactive Map Layers to display and/or hide map information. The legend includes only those icons for the default map view.

SITE NAME: NEWPORT BLVD ADDRESS: NEWPORT BLVD

Newport Beach CA 92663 LAT/LONG: 33.6166 / 117.9304 CLIENT: Ninyo & Moore CONTACT: Beth Padgett INQUIRY#: 3765005.1s

DATE: October 23, 2013 3:47 pm

MAP FINDINGS SUMMARY

Database	Search Distance (Miles)	Target Property	< 1/8	1/8 - 1/4	1/4 - 1/2	1/2 - 1	> 1	Total Plotted
STANDARD ENVIRONMENT	AL RECORDS							
Federal NPL site list								
NPL Proposed NPL	1.000 0.250		0 0	0 0	0 NR	0 NR	NR NR	0 0
Federal Delisted NPL site	e list							
Delisted NPL	0.250		0	0	NR	NR	NR	0
Federal CERCLIS list								
CERCLIS	0.250		1	0	NR	NR	NR	1
Federal CERCLIS NFRAI	P site List							
CERC-NFRAP	0.250		1	1	NR	NR	NR	2
Federal RCRA CORRAC	TS facilities li	st						
CORRACTS	0.250		0	0	NR	NR	NR	0
Federal RCRA non-COR	RACTS TSD f	acilities list						
RCRA-TSDF	0.500		0	0	0	NR	NR	0
Federal RCRA generator	s list							
RCRA-LQG RCRA-SQG	0.250 0.250		0 6	0 1	NR NR	NR NR	NR NR	0 7
Federal institutional con engineering controls reg								
US ENG CONTROLS US INST CONTROL	0.250 0.250		0 0	0	NR NR	NR NR	NR NR	0 0
Federal ERNS list								
ERNS	0.250		8	8	NR	NR	NR	16
State- and tribal - equiva	lent NPL							
RESPONSE	0.250		0	0	NR	NR	NR	0
State- and tribal - equiva	lent CERCLIS	3						
ENVIROSTOR	0.250		2	1	NR	NR	NR	3
State and tribal landfill a solid waste disposal site								
SWF/LF	0.250		0	0	NR	NR	NR	0
State and tribal leaking s	storage tank l	ists						
LUST	0.250		8	4	NR	NR	NR	12
INDIAN LUST	0.250		0	0	NR	NR	NR	0
State and tribal registere	•	ık lists						
UST	0.250		7	5	NR	NR	NR	12

MAP FINDINGS SUMMARY

Database	Search Distance (Miles)	Target Property	< 1/8	1/8 - 1/4	1/4 - 1/2	1/2 - 1	> 1	Total Plotted
AST INDIAN UST FEMA UST	0.250 0.250 0.250		0 0 0	0 0 0	NR NR NR	NR NR NR	NR NR NR	0 0 0
State and tribal voluntary	y cleanup site	es						
VCP	0.250		0	0	NR	NR	NR	0
ADDITIONAL ENVIRONMEN	TAL RECORDS	<u> </u>						
Local Brownfield lists								
US BROWNFIELDS	0.250		0	0	NR	NR	NR	0
Local Lists of Landfill / S Waste Disposal Sites	Solid							
WMUDS/SWAT SWRCY	0.250 0.250		0	0 0	NR NR	NR NR	NR NR	0 0
Local Lists of Hazardous Contaminated Sites	s waste /							
HIST Cal-Sites Toxic Pits	0.250 0.250		0	0	NR NR	NR NR	NR NR	0
Local Lists of Registered	l Storage Tan	ks						
CA FID UST HIST UST SWEEPS UST	0.250 0.250 0.250		3 4 3	1 2 1	NR NR NR	NR NR NR	NR NR NR	4 6 4
Local Land Records								
LIENS 2 LIENS DEED	0.250 0.250 0.250		0 0 0	0 0 0	NR NR NR	NR NR NR	NR NR NR	0 0 0
Records of Emergency R	Release Repo	rts						
CHMIRS	0.250		18	11	NR	NR	NR	29
Other Ascertainable Rec	ords							
CA BOND EXP. PLAN Cortese HIST CORTESE Notify 65	0.250 0.250 0.250 0.250		0 0 7 0	0 1 3 0	NR NR NR NR	NR NR NR NR	NR NR NR NR	0 1 10 0

NOTES:

TP = Target Property

NR = Not Requested at this Search Distance

Sites may be listed in more than one database

Direction Distance

EDR ID Number Elevation Site Database(s) **EPA ID Number**

A1 CITY OF NEWPORT BEACH UST U003804560 3300 NEWPORT BLVD **SWEEPS UST** N/A

< 1/8 **NEWPORT BEACH, CA 92663**

1 ft.

Site 1 of 10 in cluster A

Relative: Higher

UST:

Facility ID: 7240 Latitude: 33.61674 Longitude: -117.93029

Actual: 8 ft.

ORANGE CO. UST:

FA0056623 Facility ID:

SWEEPS UST:

Status: Active Comp Number: 7240 Number:

Board Of Equalization: 44-016586 Referral Date: 09-30-92 09-15-92 Action Date: Created Date: 02-29-88 Tank Status: Α

Owner Tank Id: Not reported

Swrcb Tank Id: 30-000-007240-000001

Actv Date: Not reported Capacity: 12000 Tank Use: M.V. FUEL

Stq:

Content: **REG UNLEADED**

Number Of Tanks: 1

B2 **CAGNEY TRUST CERCLIS** SW CORNER OF 32ND ST & NEWPORT BLVD.

< 1/8 **NEWPORT BEACH, CA 92663**

1 ft.

Site 1 of 3 in cluster B

CERCLIS: Relative: Site ID: Higher

0904996 EPA ID: CA0000187997 Actual: Facility County: **ORANGE** 9 ft. Short Name: **CAGNEY TRUST**

Congressional District: 40

IFMS ID: Not reported SMSA Number: 0360 USGC Hydro Unit: Not reported Not a Federal Facility Federal Facility:

0.00000 DMNSN Number:

Site Orphan Flag: Ν

RCRA ID: Not reported USGS Quadrangle: Not reported Site Init By Prog: Not reported NFRAP Flag: Not reported Parent ID: Not reported RST Code: Not reported

EPA Region: 09

Classification: Not reported Site Settings Code: Not reported 1000855947

CA0000187997

Direction Distance

EDR ID Number Elevation Site Database(s) **EPA ID Number**

CAGNEY TRUST (Continued)

1000855947

NPL Status: Not on the NPL DMNSN Unit Code: Not reported Not reported RBRAC Code: RResp Fed Agency Code: Not reported

Non NPL Status: NFRAP-Site does not qualify for the NPL based on existing information

Non NPL Status Date: 09/11/00 Site Fips Code: 06059 CC Concurrence Date: 11

CC Concurrence FY: Not reported Alias EPA ID: Not reported Site FUDS Flag: Not reported

CERCLIS Site Contact Name(s):

Contact ID: 9271184.00000 Contact Name: Not reported Contact Tel: Not reported

Contact Title: Site Assessment Manager (SAM)

Contact Email: Not reported

13003854.00000 Contact ID: Not reported Contact Name: Contact Tel: Not reported

Contact Title: Site Assessment Manager (SAM)

Contact Email: Not reported

Contact ID: 13003858.00000 Contact Name: Not reported Contact Tel: Not reported

Contact Title: Site Assessment Manager (SAM)

Contact Email: Not reported

Contact ID: 13004003.00000 Contact Name: Not reported Contact Tel: Not reported

Contact Title: Site Assessment Manager (SAM)

Contact Email: Not reported

Alias Comments: Not reported

Site Description: Not reported **CERCLIS Assessment History:**

Action Code: 001

DISCOVERY Action:

Date Started: 11

Date Completed: 03/25/94 Priority Level: Not reported Operable Unit: **SITEWIDE**

Primary Responsibility: **EPA Fund-Financed** Planning Status: Not reported

Urgency Indicator: Not reported Action Anomaly: Not reported

Action Code: 001

Action: PRELIMINARY ASSESSMENT

Date Started: 02/23/99

Direction Distance

EDR ID Number Elevation Site Database(s) **EPA ID Number**

CAGNEY TRUST (Continued)

1000855947

S100276595

N/A

Date Completed: 08/30/99

NFRAP-Site does not qualify for the NPL based on existing information Priority Level:

Operable Unit: SITEWIDE Primary Responsibility: **EPA Fund-Financed**

Planning Status: Not reported Urgency Indicator: Not reported Action Anomaly: Not reported

CHMIRS

А3 3300 NEWPORT BLVD.

0

< 1/8 **NEWPORT BEACH, CA 92663** 1 ft.

Site 2 of 10 in cluster A

Relative:

CHMIRS:

OES Incident Number: 9100116 Higher OES notification: Not reported Actual: OES Date: Not reported 8 ft. **OES Time:** Not reported 06-FEB-91 Incident Date:

Date Completed: 06-FEB-91 Property Use: Not reported Agency Id Number: 30055 Agency Incident Number: 102238 Time Notified: 801 Time Completed: 830

Not reported Surrounding Area: Estimated Temperature: Not reported Property Management: Not reported Special Studies 1: Not reported Special Studies 2: Not reported Special Studies 3: Not reported Special Studies 4: Not reported Special Studies 5: Not reported Special Studies 6: Not reported More Than Two Substances Involved?: Resp Agncy Personel # Of Decontaminated: 0 Responding Agency Personel # Of Injuries:

Responding Agency Personel # Of Fatalities:

Others Number Of Decontaminated: 0 Others Number Of Injuries: 0 Others Number Of Fatalities: 0 Vehicle Make/year: Not reported Vehicle License Number: Not reported Vehicle State: Not reported Not reported Vehicle Id Number: Not reported CA/DOT/PUC/ICC Number: Company Name: Not reported Reporting Officer Name/ID: AJ WAGONER Report Date: 06-FEB-91

Comments: Facility Telephone: 714 644-3103 Waterway Involved: Not reported Waterway: Not reported Spill Site: Not reported Cleanup By: Not reported Containment: Not reported

Direction Distance

EDR ID Number Elevation Site Database(s) **EPA ID Number**

(Continued) S100276595

What Happened: Not reported Not reported Type: Not reported Measure: Other: Not reported Date/Time: Not reported 88-92 Year: Not reported Agency: Not reported Incident Date: Admin Agency: Not reported Amount: Not reported Not reported Contained: Not reported Site Type: 10-JUN-92 E Date: Substance: Not reported Quantity Released: Not reported BBLS: Not reported Cups: Not reported CUFT: Not reported Gallons: Not reported Not reported Grams: Pounds: Not reported Liters: Not reported Ounces: Not reported Pints: Not reported Quarts: Not reported Sheen: Not reported Tons: Not reported Unknown: Not reported Not reported Evacuations: Number of Injuries: Not reported Number of Fatalities: Not reported

Not reported

Α4 3401 NEWPORT BLVD < 1/8 **NEWPORT BEACH, CA 92663** 1 ft.

Site 3 of 10 in cluster A

WORLD OIL STATION #42

Description:

UST: Relative:

Facility ID: 4851 Higher Latitude: 33.61731 Actual: -117.93041 Longitude:

8 ft.

ORANGE CO. UST:

Facility ID: FA0024227

SWEEPS UST:

Status: Not reported Comp Number: 4851 Number: Not reported Board Of Equalization: 44-016284 Referral Date: Not reported Action Date: Not reported Created Date: Not reported Tank Status: Not reported Owner Tank Id: Not reported UST

SWEEPS UST

U003949239

N/A

Map ID MAP FINDINGS

Direction
Distance

Elevation Site Database(s) EPA ID Number

WORLD OIL STATION #42 (Continued)

Swrcb Tank Id: 30-000-004851-000004

Actv Date: Not reported
Capacity: 280
Tank Use: UNKNOWN
Stg: PRODUCT
Content: Not reported

Number Of Tanks:

Status: Active
Comp Number: 4851
Number: 9

 Board Of Equalization:
 44-016284

 Referral Date:
 09-30-92

 Action Date:
 09-15-92

 Created Date:
 02-29-88

 Tank Status:
 A

Owner Tank Id: Not reported

Swrcb Tank Id: 30-000-004851-000001

Actv Date: Not reported Capacity: 10000 Tank Use: M.V. FUEL

Stg:

Content: REG UNLEADED

Number Of Tanks: 3

Status: Active Comp Number: 4851 Number: 9

 Board Of Equalization:
 44-016284

 Referral Date:
 09-30-92

 Action Date:
 09-15-92

 Created Date:
 02-29-88

 Tank Status:
 A

Owner Tank Id: Not reported

Swrcb Tank Id: 30-000-004851-000002

Actv Date: Not reported Capacity: 12000 Tank Use: M.V. FUEL

Stg: P

Content: REG UNLEADED Number Of Tanks: Not reported

Status: Active Comp Number: 4851 Number: 9

 Board Of Equalization:
 44-016284

 Referral Date:
 09-30-92

 Action Date:
 09-15-92

 Created Date:
 02-29-88

 Tank Status:
 A

Owner Tank Id: Not reported

Swrcb Tank Id: 30-000-004851-000003

Actv Date: Not reported Capacity: 10000 Tank Use: M.V. FUEL

Stg: P

Content: REG UNLEADED

EDR ID Number

U003949239

Direction Distance

EDR ID Number Elevation Site Database(s) **EPA ID Number**

WORLD OIL STATION #42 (Continued)

U003949239 Number Of Tanks: Not reported

HIST CORTESE S104760689 C5 **CHEVRON #7100** LUST N/A

3531 NEWPORT BLVD **NEWPORT BEACH, CA 92663**

< 1/8 1 ft.

Site 1 of 7 in cluster C

CORTESE: Relative:

Region: CORTESE Higher Facility County Code: 30 Actual: Reg By: **LTNKA** 9 ft. Reg Id: 083000104T

LUST:

Region: STATE Global Id: T0605900081 Latitude: 33.618137 Longitude: -117.930436 Case Type: LUST Cleanup Site Status: Completed - Case Closed Status Date: 08/13/2001

ORANGE COUNTY LOP Lead Agency:

Case Worker: JK

Local Agency: ORANGE COUNTY LOP

RB Case Number: 083000104T LOC Case Number: 85UT010 File Location: Local Agency

Potential Media Affect: Other Groundwater (uses other than drinking water)

Potential Contaminants of Concern: Diesel, Gasoline Site History: Not reported

Click here to access the California GeoTracker records for this facility:

Contact:

T0605900081 Global Id:

Contact Type: Local Agency Caseworker Contact Name: DENAMARIE BAKER Organization Name: ORANGE COUNTY LOP Address: 1241 E. DYER ROAD, STE. 120

City: SANTA ANA Email: dbaker@ochca.com Phone Number: 7144336255

T0605900081 Global Id:

Contact Type: Regional Board Caseworker Contact Name: TOM E. MBEKE-EKANEM SANTA ANA RWQCB (REGION 8) Organization Name: 3737 MAIN STREET, SUITE 500 Address:

City: **RIVERSIDE**

Email: tmbeke-ekanem@waterboards.ca.gov

Phone Number: 9513202007

Status History:

Global Id: T0605900081

Status: Completed - Case Closed

Status Date: 08/13/2001

Direction Distance

EDR ID Number Elevation Site Database(s) **EPA ID Number**

CHEVRON #7100 (Continued)

S104760689

T0605900081 Global Id:

Open - Case Begin Date Status:

01/22/1985 Status Date:

Regulatory Activities:

T0605900081 Global Id: Action Type: REMEDIATION Date: 01/01/1950 Action: Excavation

T0605900081 Global Id: Action Type: REMEDIATION 01/01/1950 Date: Action: Excavation

T0605900081 Global Id: REMEDIATION Action Type: Date: 01/01/1950

Action: Free Product Removal

Global Id: T0605900081 Action Type: Other Date: 01/01/1950 Action: Leak Discovery

Global Id: T0605900081 Other Action Type: Date: 01/01/1950 Action: Leak Reported

ORANGE CO. LUST:

Region: **ORANGE** Facility Id: 85UT010

Current Status: Certification (Case Closed)

Released Substance: Diesel fuel oil and additives, Nos.1-D, 2-D, 2-4

Date Closed: 08/13/2001 Other Ground Water Case Type:

Record ID: RO0000992

ORANGE Region: Facility Id: 85UT010 **Current Status:** Not reported

Released Substance: Gasoline-Automotive (motor gasoline and additives), leaded & unleaded

Date Closed: 08/13/2001 Case Type: Not reported RO0000992 Record ID:

LUST REG 8:

Region: County: Orange

Regional Board: Santa Ana Region Facility Status: Case Closed Case Number: 083000104T Local Case Num: 85UT010

Case Type: Other ground water affected Map ID MAP FINDINGS

Distance Elevation

Site Database(s) EPA ID Number

CHEVRON #7100 (Continued)

S104760689

EDR ID Number

Substance: 12034,800661 0 Qty Leaked: Abate Method: Not reported Cross Street: Not reported Enf Type: Not reported Funding: Not reported How Discovered: Tank Closure Close Tank How Stopped: Leak Cause: Unknown Leak Source: Unknown T0605900081 Global ID: 9/9/9999 How Stopped Date: Not reported Enter Date: Review Date: Not reported Prelim Assess: Not reported Discover Date: 1/22/1985 **Enforcement Date:** Not reported 8/13/2001 Close Date: Workplan: Not reported Not reported Pollution Char: Remed Plan: Not reported Remed Action: Not reported Monitorina: Not reported Enter Date: Not reported Not reported GW Qualifies: Soil Qualifies: Not reported Operator: Not reported Facility Contact: Not reported Interim: Not reported Oversite Program: **LUST** Latitude: 33.6184712 Longitude: -117.9303944 MTBE Date: Not reported

MTBE Concentration: 0

Max MTBE GW:

Local Agency:

Max MTBE Soil: Not reported

MTBE Fuel: 0

MTBE Tested: Not Required to be Tested.

30000L

Not reported

MTBE Class: *
Staff: TME
Staff Initials: JK
Lead Agency: Local Agency

Hydr Basin #: Not reported
Beneficial: MAR
Priority: Not reported
Cleanup Fund Id: Not reported
Work Suspended: Not reported
Summary: Not reported

Map ID MAP FINDINGS

Direction Distance

Actual:

8 ft.

Distance Elevation Site EDR ID Number

EDR ID Number

EPA ID Number

A6 WORLD OIL CO RCRA-SQG 1000278365
3401 NEWPORT B;VD HIST UST CAD981160633

< 1/8 NEWPORT BEACH, CA 1 ft.

Site 4 of 10 in cluster A

Relative: RCRA-SQG:

Higher Date form received by agency: 09/01/1996

Facility name: WORLD OIL CO Facility address: 3401 NEWPORT B;VD

NEWPORT BEACH, CA 92660

EPA ID: CAD981160633
Mailing address: 9302 S GARFIELD

SOUTH GATE, CA 90280

Contact: Not reported Contact address: Not reported

Not reported

Contact country: Not reported
Contact telephone: Not reported
Contact email: Not reported

EPA Region: 09

Classification: Small Small Quantity Generator

Description: Handler: generates more than 100 and less than 1000 kg of hazardous

waste during any calendar month and accumulates less than 6000 kg of hazardous waste at any time; or generates 100 kg or less of hazardous waste during any calendar month, and accumulates more than 1000 kg of

hazardous waste at any time

Owner/Operator Summary:

Owner/operator name: WORLD OIL MARKETING CO #42

Owner/operator address: NOT REQUIRED

NOT REQUIRED, ME 99999

Owner/operator country: Not reported
Owner/operator telephone: (415) 555-1212
Legal status: Private

Owner/Operator Type: Owner
Owner/Op start date: Not reported
Owner/Op end date: Not reported

Owner/operator name: NOT REQUIRED Owner/operator address: NOT REQUIRED

NOT REQUIRED, ME 99999

Owner/operator country: Not reported
Owner/operator telephone: (415) 555-1212
Legal status: Private
Owner/Operator Type: Operator
Owner/Operator date: Not reported

Owner/Op start date:

Owner/Op end date:

Not reported

Not reported

Handler Activities Summary:

U.S. importer of hazardous waste: No Mixed waste (haz. and radioactive): No Recycler of hazardous waste: No Transporter of hazardous waste: No Treater, storer or disposer of HW: No Underground injection activity: No On-site burner exemption: No Furnace exemption: No

Direction Distance

EDR ID Number Elevation Site Database(s) **EPA ID Number**

WORLD OIL CO (Continued)

1000278365

Used oil fuel burner: No Used oil processor: No User oil refiner: No Used oil fuel marketer to burner: No Used oil Specification marketer: No Used oil transfer facility: No Used oil transporter: No

Historical Generators:

Date form received by agency: 10/29/1985 Facility name: WORLD OIL CO

Classification: Large Quantity Generator

Violation Status: No violations found

HIST UST:

Region: STATE 00000013725 Facility ID: Facility Type: Gas Station Other Type: Not reported

Total Tanks: 0003

Contact Name: **RON COLEMAN** Telephone: 2135608801

Owner Name: WORLD OIL MARKETING COMPANY

Owner Address: 9302 S. GARFIELD AVENUE Owner City,St,Zip: SOUTH GATE, CA 90280

Tank Num: 001 Container Num: 4201

Year Installed: Not reported Tank Capacity: 00010000 Tank Used for: **PRODUCT** Type of Fuel: **REGULAR** Tank Construction: Not reported Leak Detection: Stock Inventor

Tank Num: 002 Container Num: 4202 Year Installed:

Not reported 00012000 Tank Capacity: Tank Used for: **PRODUCT** Type of Fuel: UNLEADED Tank Construction: Not reported Leak Detection: Stock Inventor

Tank Num: 003 Container Num: 4203

Year Installed: Not reported 00010000 Tank Capacity: Tank Used for: **PRODUCT**

Type of Fuel: 06

Tank Construction: Not reported Leak Detection: Stock Inventor Map ID MAP FINDINGS

Direction Distance

Elevation Site Database(s) EPA ID Number

C7 97100 HIST UST U001577427 3531 NEWPORT BLVD N/A

< 1/8 NEWPORT BEACH, CA 92660 1 ft.

Site 2 of 7 in cluster C

Relative: Higher

Actual:

9 ft.

HIST UST:

Region: STATE
Facility ID: 00000062959
Facility Type: Gas Station
Other Type: Not reported

Total Tanks: 0004

Contact Name: TESCHNER,BEN 7146738131

Owner Name: CHEVRON U.S.A. INC.

Owner Address: 575 MARKET

Owner City, St, Zip: SAN FRANCISCO, CA 94105

Tank Num: 001 Container Num: 1

Year Installed: Not reported
Tank Capacity: 00010000
Tank Used for: PRODUCT
Type of Fuel: Not reported
Tank Construction: 0000370 unknown
Leak Detection: Stock Inventor

Tank Num: 002 Container Num: 2

Year Installed: Not reported
Tank Capacity: 00010000
Tank Used for: PRODUCT
Type of Fuel: Not reported
Tank Construction: 0000370 unknown
Leak Detection: Stock Inventor

Tank Num: 003 Container Num: 3

Year Installed: Not reported
Tank Capacity: 00010000
Tank Used for: PRODUCT
Type of Fuel: Not reported
Tank Construction: 0000370 unknown
Leak Detection: Stock Inventor

Tank Num: 004 Container Num: 4

Year Installed: Not reported
Tank Capacity: 00001000
Tank Used for: WASTE
Type of Fuel: Not reported
Tank Construction: 0000370 unknown
Leak Detection: Stock Inventor

EDR ID Number

MAP FINDINGS Map ID Direction

Distance **EDR ID Number** Elevation Site Database(s) **EPA ID Number**

D8 **UNOCAL #5310** UST U003982075 N/A

3001 NEWPORT BLVD # 5310 **NEWPORT BEACH, CA 92663**

< 1/8 1 ft.

Site 1 of 6 in cluster D

UST: Relative:

Facility ID: 4852 Higher

Latitude: 33.61463 Actual: Longitude: -117.93043

8 ft.

D9 **UNOCAL #5310** HIST CORTESE \$101588955 **LUST** N/A

3001 NEWPORT BLVD

< 1/8 **NEWPORT BEACH, CA 92660**

1 ft.

Site 2 of 6 in cluster D

CORTESE: Relative: Region: CORTESE Higher

Facility County Code: 30 Actual: Reg By: **LTNKA** 8 ft. 083001981T Reg Id:

> Region: CORTESE Facility County Code: 30 LTNKA Reg By: Reg Id: 083000431T

LUST:

STATE Region: Global Id: T0605937174 Latitude: 33.614688 Longitude: -117.9306

Case Type: LUST Cleanup Site Completed - Case Closed Status:

Status Date: 09/16/1986

Lead Agency: ORANGE COUNTY LOP

Case Worker: JK

ORANGE COUNTY LOP Local Agency:

RB Case Number: Not reported 86UT008 LOC Case Number: File Location: Local Agency Potential Media Affect: **Under Investigation**

Potential Contaminants of Concern: Gasoline Site History: Not reported

Click here to access the California GeoTracker records for this facility:

Contact:

Global Id: T0605937174

Local Agency Caseworker Contact Type: Contact Name: DENAMARIE BAKER Organization Name: ORANGE COUNTY LOP Address: 1241 E. DYER ROAD, STE. 120

City: SANTA ANA dbaker@ochca.com Email: Phone Number: 7144336255

T0605937174 Global Id:

Contact Type: Regional Board Caseworker **CA FID UST**

SWEEPS UST

Direction Distance

EDR ID Number Elevation Site Database(s) **EPA ID Number**

UNOCAL #5310 (Continued) S101588955

Contact Name: NANCY OLSON-MARTIN

SANTA ANA RWQCB (REGION 8) Organization Name: Address: 3737 MAIN STREET, SUITE 500

RIVERSIDE City:

Email: nolson-martin@waterboards.ca.gov

Phone Number: Not reported

Status History:

Global Id: T0605937174

Status: Completed - Case Closed

Status Date: 09/16/1986

Global Id: T0605937174

Status: Open - Case Begin Date

Status Date: 09/16/1986

Region: STATE Global Id: T0605900346 Latitude: 33.6150293 -117.9304954 Longitude: Case Type: **LUST Cleanup Site** Status: Open - Eligible for Closure

03/28/2013 Status Date:

ORANGE COUNTY LOP Lead Agency:

Case Worker: DB

Local Agency: ORANGE COUNTY LOP

RB Case Number: 083000431T LOC Case Number: 89UT089 File Location: Local Agency

Potential Media Affect: Other Groundwater (uses other than drinking water)

Potential Contaminants of Concern: Gasoline

Site History: Please refer to recent Site Documents or Monitoring Reports in

> GeoTracker for site history. Orange County is not responsible for the accuracy of any professional interpretations provided in reports

submitted by consultants for the responsible party.

Click here to access the California GeoTracker records for this facility:

Contact:

Global Id: T0605900346

Contact Type: Local Agency Caseworker Contact Name: DENAMARIE BAKER Organization Name: ORANGE COUNTY LOP Address: 1241 E. DYER ROAD, STE. 120

City: SANTA ANA Email: dbaker@ochca.com Phone Number: 7144336255

T0605900346 Global Id:

Regional Board Caseworker Contact Type: Contact Name: NANCY OLSON-MARTIN

SANTA ANA RWQCB (REGION 8) Organization Name: 3737 MAIN STREET, SUITE 500 Address:

City: RIVERSIDE

Email: nolson-martin@waterboards.ca.gov

Phone Number: Not reported Map ID MAP FINDINGS

Distance Elevation

Site Database(s) EPA ID Number

UNOCAL #5310 (Continued)

S101588955

EDR ID Number

Status History:

Global Id: T0605900346

Status: Open - Case Begin Date

Status Date: 05/12/1989

Global Id: T0605900346

Status: Open - Eligible for Closure

Status Date: 03/28/2013

Global Id: T0605900346
Status: Open - Remediation

Status Date: 08/19/1993

Regulatory Activities:

 Global Id:
 T0605900346

 Action Type:
 ENFORCEMENT

 Date:
 05/27/2011

 Action:
 File review

 Global Id:
 T0605900346

 Action Type:
 ENFORCEMENT

 Date:
 01/20/2012

 Action:
 File review

 Global Id:
 T0605900346

 Action Type:
 ENFORCEMENT

 Date:
 05/12/2005

 Action:
 Staff Letter

 Global Id:
 T0605900346

 Action Type:
 ENFORCEMENT

 Date:
 07/15/2009

 Action:
 Staff Letter

 Global Id:
 T0605900346

 Action Type:
 RESPONSE

 Date:
 06/07/2005

Action: Risk Assessment Report

 Global Id:
 T0605900346

 Action Type:
 ENFORCEMENT

 Date:
 05/25/1989

Action: Notice of Responsibility

 Global Id:
 T0605900346

 Action Type:
 ENFORCEMENT

 Date:
 06/13/2006

 Action:
 Staff Letter

 Global Id:
 T0605900346

 Action Type:
 ENFORCEMENT

 Date:
 01/25/2005

 Action:
 Staff Letter

Global Id: T0605900346
Action Type: ENFORCEMENT

Map ID MAP FINDINGS

Distance Elevation

n Site Database(s) EPA ID Number

UNOCAL #5310 (Continued)

S101588955

EDR ID Number

Date: 06/30/2005 Action: Staff Letter

 Global Id:
 T0605900346

 Action Type:
 ENFORCEMENT

 Date:
 03/14/2005

 Action:
 Staff Letter

 Global Id:
 T0605900346

 Action Type:
 ENFORCEMENT

 Date:
 05/20/2009

 Action:
 Staff Letter

 Global Id:
 T0605900346

 Action Type:
 RESPONSE

 Date:
 09/11/1992

Action: Site Assessment Report

 Global Id:
 T0605900346

 Action Type:
 RESPONSE

 Date:
 04/30/2005

 Action:
 Other Workplan

 Global Id:
 T0605900346

 Action Type:
 Other

 Date:
 01/01/1950

 Action:
 Leak Discovery

 Global Id:
 T0605900346

 Action Type:
 ENFORCEMENT

 Date:
 01/22/2009

 Action:
 Staff Letter

 Global Id:
 T0605900346

 Action Type:
 RESPONSE

 Date:
 10/15/2004

Action: Other Report / Document

 Global Id:
 T0605900346

 Action Type:
 REMEDIATION

 Date:
 01/01/1950

 Action:
 Excavation

 Global Id:
 T0605900346

 Action Type:
 REMEDIATION

 Date:
 01/01/1950

Action: Other (Use Description Field)

 Global Id:
 T0605900346

 Action Type:
 ENFORCEMENT

 Date:
 11/02/2010

 Action:
 Staff Letter

 Global Id:
 T0605900346

 Action Type:
 ENFORCEMENT

 Date:
 07/07/2010

 Action:
 Staff Letter

Direction Distance

EDR ID Number Elevation Site Database(s) **EPA ID Number**

UNOCAL #5310 (Continued)

S101588955

Global Id: T0605900346 RESPONSE Action Type: 08/10/1993 Date:

Action: Pilot Study/ Treatability Report

Global Id: T0605900346 **RESPONSE** Action Type: Date: 10/29/1993

Action: Tank Removal Report / UST Sampling Report

Global Id: T0605900346 Action Type: **RESPONSE** 05/05/1997 Date:

Action: Corrective Action Plan / Remedial Action Plan

Global Id: T0605900346 **RESPONSE** Action Type: 07/31/1991 Date:

Action: Site Assessment Report

Global Id: T0605900346 Action Type: Other 01/01/1950 Date: Action: Leak Reported

ORANGE CO. LUST:

Region: **ORANGE** Facility Id: 86UT008

Current Status: Certification (Case Closed)

Released Substance: Gasoline-Automotive (motor gasoline and additives), leaded & unleaded

Date Closed: 09/16/1986 Case Type: Undetermined Record ID: RO0001139

ORANGE Region: Facility Id: 89UT089 **Current Status:** Remedial Action

Released Substance: Gasoline-Automotive (motor gasoline and additives), leaded & unleaded

Date Closed: Not reported Other Ground Water Case Type:

Record ID: RO0002965

LUST REG 8:

Region: 8 County: Orange

Regional Board: Santa Ana Region

Facility Status: Remedial action (cleanup) Underway

Case Number: 083000431T 89UT089 Local Case Num:

Case Type: Other ground water affected

Gasoline Substance: Qty Leaked:

Abate Method: Not reported Cross Street: Not reported Enf Type: NOR

Direction Distance

EDR ID Number Elevation Site Database(s) **EPA ID Number**

UNOCAL #5310 (Continued)

S101588955

Funding: Not reported How Discovered: SA How Stopped: Other Means Leak Cause: Unknown Leak Source: Unknown Global ID: T0605900346 How Stopped Date: 9/9/9999 Enter Date: Not reported Review Date: Not reported Prelim Assess: Not reported 5/12/1989 Discover Date: Enforcement Date: Not reported Not reported Close Date: Workplan: Not reported Pollution Char: Not reported Remed Plan: Not reported 8/19/1993 Remed Action: Monitoring: Not reported Enter Date: Not reported

GW Qualifies: ND

Soil Qualifies: Not reported Operator: Not reported Facility Contact: Not reported Interim: Not reported Oversite Program: **LUST** Latitude: 33.6150293 Longitude: -117.9304954 MTBE Date: 9/27/2004 Max MTBE GW:

MTBE Concentration: 0

Max MTBE Soil: Not reported

MTBE Fuel:

MTBE Tested: MTBE Detected. Site tested for MTBE & MTBE detected

MTBE Class: NOM Staff: Staff Initials: JK

Local Agency Lead Agency: Local Agency: 30000L Hydr Basin #: Not reported Beneficial: MUN Priority: Not reported Cleanup Fund Id: Not reported Work Suspended: Not reported Summary: Not reported

Region:

County: Orange

Regional Board: Santa Ana Region Facility Status: Case Closed Case Number: Not reported 86UT008 Local Case Num: Case Type: Undefined Substance: Gasoline Qty Leaked:

Abate Method: Not reported Cross Street: Not reported Enf Type: Not reported

Direction Distance

Elevation Site Database(s) **EPA ID Number**

UNOCAL #5310 (Continued)

S101588955

EDR ID Number

Funding: Not reported Tank Closure How Discovered: How Stopped: Close Tank Leak Cause: Unknown Leak Source: Unknown T0605937174 Global ID: How Stopped Date: 9/9/9999 Enter Date: Not reported Review Date: Not reported Prelim Assess: Not reported 1/1/1965 Discover Date: Enforcement Date: Not reported 9/16/1986 Close Date: Workplan: Not reported Pollution Char: Not reported Remed Plan: Not reported Remed Action: Not reported Monitoring: Not reported Enter Date: Not reported GW Qualifies: Not reported Soil Qualifies: Not reported Operator: Not reported Facility Contact: Not reported Interim: Not reported Oversite Program: **LUST** Latitude: Not reported Longitude: Not reported MTBE Date: Not reported Max MTBE GW: Not reported

MTBE Concentration: 0

Max MTBE Soil: Not reported

MTBE Fuel:

MTBE Tested: Site NOT Tested for MTBE.Includes Unknown and Not Analyzed.

MTBE Class: NOM Staff: Staff Initials: JK

Local Agency Lead Agency: Local Agency: 30000L Not reported Hydr Basin #: Beneficial: MUN Priority: Not reported Cleanup Fund Id: Not reported Work Suspended: Not reported Summary: Not reported

CA FID UST:

Facility ID: 30000591 Regulated By: UTNKA Regulated ID: Not reported Cortese Code: Not reported SIC Code: Not reported Facility Phone: 7148368550 Mail To: Not reported

Mailing Address: 911 WILSHIRE BLVD STE 10

Mailing Address 2: Not reported

Mailing City, St, Zip: **NEWPORT BEACH 92660**

Contact: Not reported

Direction Distance

EDR ID Number Elevation Site Database(s) **EPA ID Number**

UNOCAL #5310 (Continued)

S101588955

Contact Phone: Not reported Not reported DUNs Number: NPDES Number: Not reported EPA ID: Not reported Comments: Not reported Status: Active

SWEEPS UST:

Status: Active Comp Number: 4852 Number: 9

Board Of Equalization: 44-001057 Referral Date: 09-30-92 09-15-92 Action Date: Created Date: 02-29-88

Tank Status:

Owner Tank Id: Not reported

Swrcb Tank Id: 30-000-004852-000001

Actv Date: Not reported 12000 Capacity: Tank Use: M.V. FUEL

Stg:

Content: **REG UNLEADED**

Number Of Tanks:

Status: Active Comp Number: 4852 Number: 9

Board Of Equalization: 44-001057 Referral Date: 09-30-92 Action Date: 09-15-92 Created Date: 02-29-88

Tank Status:

Owner Tank Id: Not reported

Swrcb Tank Id: 30-000-004852-000002

Actv Date: Not reported Capacity: 12000 Tank Use: M.V. FUEL Stg: DIESEL Content: Number Of Tanks: Not reported

D10 **GERMAN AUTOS** 3000 NEWPORT BLVD

NEWPORT BEACH, CA 92663

< 1/8 1 ft.

Site 3 of 6 in cluster D

CORTESE: Relative:

Higher Region: CORTESE Facility County Code: 30 Actual: Reg By: **LTNKA** 9 ft. 083001016T Reg Id:

LUST:

STATE Region: Global Id: T0605900804 HIST CORTESE \$102430749

N/A

LUST

Direction Distance

Elevation Site Database(s) **EPA ID Number**

GERMAN AUTOS (Continued)

S102430749

EDR ID Number

Latitude: 33.6264275 Longitude: -117.8822795 Case Type: LUST Cleanup Site Status: Completed - Case Closed

Status Date: 08/05/1988

ORANGE COUNTY LOP Lead Agency:

Case Worker: JK

ORANGE COUNTY LOP Local Agency:

RB Case Number: 083001016T LOC Case Number: 88UT124 Local Agency File Location:

Potential Media Affect: Soil

Potential Contaminants of Concern: Waste Oil / Motor / Hydraulic / Lubricating

Site History: Not reported

Click here to access the California GeoTracker records for this facility:

Contact:

Global Id: T0605900804

Contact Type: Local Agency Caseworker Contact Name: DENAMARIE BAKER Organization Name: ORANGE COUNTY LOP Address: 1241 E. DYER ROAD, STE. 120

City: SANTA ANA dbaker@ochca.com Email: Phone Number: 7144336255

Global Id: T0605900804

Contact Type: Regional Board Caseworker Contact Name: PATRICIA HANNON

Organization Name: SANTA ANA RWQCB (REGION 8) Address: 3737 MAIN STREET, SUITE 500

City: **RIVERSIDE**

Email: phannon@waterboards.ca.gov

Phone Number: Not reported

Status History:

Global Id: T0605900804

Completed - Case Closed Status:

08/05/1988 Status Date:

Global Id: T0605900804

Status: Open - Case Begin Date

Status Date: 06/30/1988

Regulatory Activities:

Global Id: T0605900804 Action Type: Other 01/01/1950 Date: Action: Leak Discovery

Global Id: T0605900804 Action Type: Other 01/01/1950 Date: Action: Leak Reported

Direction Distance

EDR ID Number Elevation Site Database(s) **EPA ID Number**

GERMAN AUTOS (Continued)

S102430749

U003784517

N/A

LUST

UST

ORANGE CO. LUST:

Region: ORANGE Facility Id: 88UT124

Current Status: Certification (Case Closed)

Released Substance: Waste oil/Used oil Date Closed: 08/05/1988 Case Type: Soil Only Record ID: RO0001824

D11 **GERMAN AUTOS** 3000 NEWPORT BLVD

NEWPORT BEACH, CA 92663

< 1/8 1 ft.

Site 4 of 6 in cluster D

LUST REG 8: Relative: Region: Higher

County: Orange

Actual: Santa Ana Region Regional Board: 9 ft. Facility Status: Case Closed Case Number: 083001016T

Local Case Num: 88UT124 Case Type: Soil only Substance: Waste Oil

Qtv Leaked:

Abate Method: Not reported Cross Street: Not reported Enf Type: Not reported Funding: Not reported How Discovered: Tank Closure How Stopped: Close Tank Leak Cause: Unknown Leak Source: Unknown T0605900804 Global ID: How Stopped Date: 9/9/9999 Enter Date: Not reported Review Date: Not reported Not reported Prelim Assess: 6/30/1988 Discover Date:

Enforcement Date: Not reported Close Date: 8/5/1988 Not reported Workplan: Pollution Char: Not reported Remed Plan: Not reported Remed Action: Not reported Monitoring: Not reported Enter Date: Not reported GW Qualifies: Not reported Not reported Soil Qualifies: Operator: Not reported Facility Contact: Not reported

33.6150953 Latitude: Longitude: -117.9301324 MTBE Date: Not reported Max MTBE GW: Not reported

Interim:

Oversite Program:

Not reported

LUST

Direction Distance

EDR ID Number Elevation Site Database(s) **EPA ID Number**

GERMAN AUTOS (Continued)

U003784517

HIST CORTESE U001577422

N/A

LUST

HIST UST

MTBE Concentration:

Max MTBE Soil: Not reported

MTBE Fuel:

MTBE Tested: Not Required to be Tested.

MTBE Class: PAH Staff: Staff Initials: JK

Lead Agency: Local Agency Local Agency: 30000L Hydr Basin #: Not reported MUN Beneficial: Priority: Not reported Cleanup Fund Id: Not reported Work Suspended: Not reported Summary: Not reported

UST:

Facility ID: 8183 Latitude: 33.61472 Longitude: -117.93023

NEWPORT BEACH CITY HALL A12

3300 NEWPORT BLVD

< 1/8 **NEWPORT BEACH, CA 92658**

1 ft.

Site 5 of 10 in cluster A

CORTESE: Relative: Region:

CORTESE Higher Facility County Code: 30 Actual: Reg By: **LTNKA** 8 ft. Reg Id: 083000199T

LUST:

Region: STATE Global Id: T0605900150 33.6167772 Latitude: Longitude: -117.9301394 Case Type: LUST Cleanup Site Status: Completed - Case Closed

Status Date: 06/19/1991

Lead Agency: ORANGE COUNTY LOP

Case Worker: JK

Local Agency: ORANGE COUNTY LOP

RB Case Number: 083000199T LOC Case Number: 88UT142 File Location: Local Agency

Other Groundwater (uses other than drinking water) Potential Media Affect:

Potential Contaminants of Concern: Gasoline Site History: Not reported

Click here to access the California GeoTracker records for this facility:

Contact:

Global Id: T0605900150

Contact Type: Local Agency Caseworker Contact Name: DENAMARIE BAKER

Direction Distance

EDR ID Number Elevation Site Database(s) **EPA ID Number**

NEWPORT BEACH CITY HALL (Continued)

U001577422

Organization Name: ORANGE COUNTY LOP 1241 E. DYER ROAD, STE. 120 Address:

City: SANTA ANA Email: dbaker@ochca.com

7144336255 Phone Number:

Global Id: T0605900150

Regional Board Caseworker Contact Type: Contact Name: PATRICIA HANNON

Organization Name: SANTA ANA RWQCB (REGION 8) 3737 MAIN STREET, SUITE 500 Address:

RIVERSIDE City:

phannon@waterboards.ca.gov Email:

Phone Number: Not reported

Status History:

Global Id: T0605900150

Status: Completed - Case Closed

Status Date: 06/19/1991

Global Id: T0605900150

Status: Open - Case Begin Date

Status Date: 08/09/1988

Regulatory Activities:

Global Id: T0605900150 Action Type: Other 01/01/1950 Date: Action: Leak Discovery

Global Id: T0605900150 Action Type: Other 01/01/1950 Date: Leak Reported Action:

ORANGE CO. LUST:

ORANGE Region: Facility Id: 88UT142

Current Status: Certification (Case Closed)

Released Substance: Gasoline-Automotive (motor gasoline and additives), leaded & unleaded

Date Closed: 06/19/1991

Case Type: Other Ground Water

RO0002304 Record ID:

LUST REG 8:

Region: 8 County: Orange

Regional Board: Santa Ana Region Case Closed Facility Status: 083000199T Case Number: Local Case Num: 88UT142

Case Type: Other ground water affected

Substance: Gasoline Qty Leaked:

Direction Distance Elevation

stance EDR ID Number evation Site Database(s) EPA ID Number

NEWPORT BEACH CITY HALL (Continued)

U001577422

Abate Method: Not reported Not reported Cross Street: Not reported Enf Type: Funding: Not reported How Discovered: Tank Closure Close Tank How Stopped: Leak Cause: Unknown Leak Source: Unknown Global ID: T0605900150 How Stopped Date: 9/9/9999 Enter Date: Not reported Not reported Review Date: Not reported Prelim Assess: Discover Date: 8/9/1988 **Enforcement Date:** Not reported 6/19/1991 Close Date: Workplan: Not reported Pollution Char: Not reported Remed Plan: Not reported Remed Action: Not reported Monitoring: Not reported Enter Date: Not reported GW Qualifies: Not reported Soil Qualifies: Not reported Operator: Not reported Facility Contact: Not reported Interim: Not reported Oversite Program: LUST 33.6167772 Latitude: Longitude: -117.9301394 MTBE Date: Not reported Max MTBE GW: Not reported

MTBE Concentration: 0

Max MTBE Soil: Not reported

MTBE Fuel: 1

MTBE Tested: Site NOT Tested for MTBE.Includes Unknown and Not Analyzed.

MTBE Class: *
Staff: PAH
Staff Initials: JK

Lead Agency: Local Agency Local Agency: 30000L Hydr Basin #: Not reported Beneficial: MAR Priority: Not reported Not reported Cleanup Fund Id: Work Suspended: Not reported Summary: Not reported

HIST UST:

Region: STATE
Facility ID: 00000057040
Facility Type: Other
Other Type: CITY HALL
Total Tanks: 0001
Contact Name: MEL KOEHN
Telephone: 7146443080

Owner Name: CITY OF NEWPORT BEACH

Direction Distance

EDR ID Number Elevation Site Database(s) **EPA ID Number**

NEWPORT BEACH CITY HALL (Continued)

U001577422

Owner Address: 3300 NEWPORT BLVD.

NEWPORT BEACH, CA 926588915 Owner City, St, Zip:

Tank Num: 001 Container Num:

Year Installed: Not reported 00010000 Tank Capacity: Tank Used for: **PRODUCT** Type of Fuel: UNLEADED Tank Construction: Not reported Leak Detection: Stock Inventor

A13 **PENINSULA CLEANERS** RCRA-SQG 1000857953 CAD983674086

3305 NEWPORT BLVD

< 1/8 **NEWPORT BEACH, CA 92663**

1 ft.

Site 6 of 10 in cluster A

RCRA-SQG: Relative:

Date form received by agency: 09/10/1993 Lower

Facility name: PENINSULA CLEANERS

Actual: Facility address: 3305 NEWPORT BLVD 7 ft. STE C AND D

NEWPORT BEACH, CA 92663

EPA ID: CAD983674086 Mailing address: NEWPORT BLVD STE C AND D

NEWPORT BEACH, CA 92663

Contact: JAKLIN MERCIYAN

Contact address: 3305 NEWPORT BLVD STE C AND D

NEWPORT BEACH, CA 92663

Contact country: US

Contact telephone: (714) 723-1803 Contact email: Not reported

EPA Region: 09

Small Small Quantity Generator Classification:

Description: Handler: generates more than 100 and less than 1000 kg of hazardous

waste during any calendar month and accumulates less than 6000 kg of hazardous waste at any time; or generates 100 kg or less of hazardous waste during any calendar month, and accumulates more than 1000 kg of

hazardous waste at any time

Owner/Operator Summary:

Owner/operator name: ARMAN MERCIYAN Owner/operator address: 3305 NEWPORT BLVD NEWPORT BEACH, CA 92663

Owner/operator country: Not reported

Owner/operator telephone: (714) 723-1803 Legal status: Private Owner/Operator Type: Owner Owner/Op start date: Not reported Owner/Op end date: Not reported

Handler Activities Summary:

U.S. importer of hazardous waste: No Mixed waste (haz. and radioactive): No Recycler of hazardous waste: No

Direction Distance

EDR ID Number Elevation Site Database(s) **EPA ID Number**

PENINSULA CLEANERS (Continued)

1000857953

U001559686

N/A

CA FID UST

CHMIRS

Transporter of hazardous waste: No Treater, storer or disposer of HW: No Underground injection activity: No On-site burner exemption: No Furnace exemption: No Used oil fuel burner: No Used oil processor: No User oil refiner: No Used oil fuel marketer to burner: No Used oil Specification marketer: No Used oil transfer facility: No Used oil transporter: No

Violation Status: No violations found

A14 CITY OF NEWPORT BEACH

3300 NEWPORT BLVD

< 1/8 **NEWPORT BEACH, CA 92663**

1 ft.

Actual:

8 ft.

Site 7 of 10 in cluster A

CA FID UST: Relative:

Higher

Facility ID: 30016503 Regulated By: UTNKA Regulated ID: Not reported Cortese Code: Not reported

SIC Code: Not reported Facility Phone: 7146443080 Mail To: Not reported

3300 NEWPORT BLVD P O BOX Mailing Address:

Mailing Address 2: Not reported

Mailing City, St, Zip: **NEWPORT BEACH 92663**

Contact: Not reported Contact Phone: Not reported DUNs Number: Not reported NPDES Number: Not reported Not reported EPA ID: Comments: Not reported Active Status:

3500 NEWPORT BLVD, LIDO PUMP STATION

NEWPORT BEACH, CA 92708 < 1/8

1 ft.

C15

Site 3 of 7 in cluster C

CHMIRS: Relative:

OES Incident Number: 99-3464 Higher OES notification: 08/18/1999 Actual: OES Date: Not reported 9 ft. OES Time: Not reported Incident Date: Not reported **Date Completed:** Not reported Not reported Property Use: Agency Id Number: Not reported

> Agency Incident Number: Not reported Time Notified: Not reported

S105660331

N/A

Direction Distance

Elevation Site Database(s) EPA ID Number

(Continued) S105660331

Time Completed: Not reported Not reported Surrounding Area: Estimated Temperature: Not reported Property Management: Not reported Special Studies 1: Not reported Special Studies 2: Not reported Special Studies 3: Not reported Special Studies 4: Not reported Special Studies 5: Not reported Special Studies 6: Not reported

More Than Two Substances Involved?:

Resp Agncy Personel # Of Decontaminated:
Responding Agency Personel # Of Injuries:
Responding Agency Personel # Of Fatalities:
Others Number Of Decontaminated:
Others Number Of Injuries:
Others Number Of Fatalities:
Not reported

Vehicle Make/year: Not reported Vehicle License Number: Not reported Vehicle State: Not reported Vehicle Id Number: Not reported CA/DOT/PUC/ICC Number: Not reported Not reported Company Name: Reporting Officer Name/ID: Not reported Report Date: Not reported Comments: Not reported Facility Telephone: Not reported Waterway Involved: No

Waterway: Not reported Spill Site: Not reported Cleanup By: Reporting Party Containment: Not reported What Happened: Not reported Type: Not reported Not reported Measure: Not reported Other: Date/Time: Not reported Year: 1999

Agency: Orange Co Sanitation Incident Date: 8/18/199912:00:00 AM

Admin Agency: Newport Beach Fire Department

Amount: Not reported

Contained: Yes

Site Type: Treatment/Sewage Facility

E Date: Not reported Substance: sewage Quantity Released: Not reported

BBLS: 0 Cups: 0 CUFT: 0 Gallons: 3740 Grams: 0 Pounds: 0 Liters: 0 Ounces: 0 Pints: 0 Quarts: 0

Direction Distance

EDR ID Number Elevation Site Database(s) **EPA ID Number**

(Continued) S105660331

Sheen: 0 0 Tons: 0 Unknown: Evacuations: 0 Number of Injuries: 0 Number of Fatalities: 0

Description: Contained in a construction pit, spill was caused by a power outage

at a pumping station. Spill has been cleaned up.

A16 CHMIRS S106399168 N/A

3431 NEWPORT BLVD < 1/8 **NEWPORT BEACH, CA 92708** 1 ft.

Site 8 of 10 in cluster A

Relative:

CHMIRS:

OES Incident Number: 03-2700 Higher OES notification: 05/25/2003 Actual: OES Date: Not reported 8 ft. **OES Time:** Not reported Incident Date: Not reported **Date Completed:**

Not reported Property Use: Not reported Agency Id Number: Not reported Agency Incident Number: Not reported Time Notified: Not reported Time Completed: Not reported Surrounding Area: Not reported Not reported Estimated Temperature: Property Management: Not reported Special Studies 1: Not reported Special Studies 2: Not reported Special Studies 3: Not reported Special Studies 4: Not reported Special Studies 5: Not reported Special Studies 6: Not reported

More Than Two Substances Involved?: Not reported Resp Agncy Personel # Of Decontaminated: Not reported Responding Agency Personel # Of Injuries: Not reported Responding Agency Personel # Of Fatalities: Not reported Others Number Of Decontaminated: Not reported Others Number Of Injuries: Not reported Others Number Of Fatalities: Not reported

Vehicle Make/year: Not reported Vehicle License Number: Not reported Vehicle State: Not reported Vehicle Id Number: Not reported Not reported CA/DOT/PUC/ICC Number: Company Name: Not reported Reporting Officer Name/ID: Not reported Report Date: Not reported Comments: Not reported Not reported Facility Telephone: Waterway Involved: No

Waterway: Not reported Spill Site: Not reported Responsible Party Cleanup By: Containment: Not reported

Direction Distance

EDR ID Number Elevation Site Database(s) **EPA ID Number**

(Continued) S106399168

What Happened: Not reported Not reported Type: Measure: Not reported Other: Not reported Date/Time: Not reported 2003 Year:

Orange Co Sanitation Dist Agency: 5/25/200312:00:00 AM Incident Date:

Admin Agency: Newport Beach Fire Department

Amount: Not reported Contained: Yes Other Site Type: Not reported E Date: Substance: Sewage Quantity Released: Not reported

BBLS: Cups: 0 CUFT: 0

0.000000 Gallons:

Grams: 0 Pounds: 0 0 Liters: Ounces: 0 Pints: 0 Quarts: 0 Sheen: 0 Tons: 0 Unknown: Evacuations: 0 0 Number of Injuries: Number of Fatalities: 0

Substance was released due to sewage station losing power. Substance Description:

was released to wet well containment area. Note: Site is a pump

station.

A17 **WORLD OIL STATION #42**

3401 NEWPORT BLVD

< 1/8 **NEWPORT BEACH, CA 92663**

1 ft.

Site 9 of 10 in cluster A

CORTESE: Relative:

CORTESE Region: Higher Facility County Code: 30

Actual: LTNKA Reg By: 8 ft. Reg Id: 083001456T

LUST:

Region: STATE Global Id: T0605901106 33.6172342 Latitude: Longitude: -117.9305584 Case Type: LUST Cleanup Site Status: Completed - Case Closed

Status Date: 06/15/2004

ORANGE COUNTY LOP Lead Agency:

Case Worker: JK S101609672

N/A

HIST CORTESE

CA FID UST

LUST

Direction Distance

EDR ID Number Elevation Site Database(s) **EPA ID Number**

WORLD OIL STATION #42 (Continued)

S101609672

Local Agency: ORANGE COUNTY LOP

RB Case Number: 083001456T LOC Case Number: 90UT057

File Location: Local Agency Warehouse

Potential Media Affect: Other Groundwater (uses other than drinking water) Potential Contaminants of Concern: Waste Oil / Motor / Hydraulic / Lubricating, Gasoline

Site History: Not reported

Click here to access the California GeoTracker records for this facility:

Contact:

T0605901106 Global Id:

Contact Type: Local Agency Caseworker Contact Name: DENAMARIE BAKER ORANGE COUNTY LOP Organization Name: Address: 1241 E. DYER ROAD, STE. 120

City: SANTA ANA Email: dbaker@ochca.com Phone Number: 7144336255

T0605901106 Global Id:

Contact Type: Regional Board Caseworker Contact Name: TOM E. MBEKE-EKANEM Organization Name: SANTA ANA RWQCB (REGION 8) Address: 3737 MAIN STREET, SUITE 500

City: **RIVERSIDE**

Email: tmbeke-ekanem@waterboards.ca.gov

Phone Number: 9513202007

Status History:

Global Id: T0605901106

Status: Completed - Case Closed

Status Date: 06/15/2004

Global Id: T0605901106

Open - Case Begin Date Status:

Status Date: 11/13/1989

Global Id: T0605901106

Status: Open - Verification Monitoring

Status Date: 10/28/1999

Regulatory Activities:

T0605901106 Global Id: Action Type: **RESPONSE** Date: 06/15/2004

Action: Monitoring Report - Quarterly

T0605901106 Global Id: **ENFORCEMENT** Action Type: Date: 06/15/2004

Action: Closure/No Further Action Letter

Global Id: T0605901106 Action Type: **ENFORCEMENT** Date: 03/19/1992 Action: Court Injunction

Direction Distance

Elevation Site Database(s) EPA ID Number

WORLD OIL STATION #42 (Continued)

S101609672

EDR ID Number

 Global Id:
 T0605901106

 Action Type:
 ENFORCEMENT

 Date:
 03/19/2004

Action: LOP Case Closure Summary to RB

 Global Id:
 T0605901106

 Action Type:
 REMEDIATION

 Date:
 01/01/1950

Action: Soil Vapor Extraction (SVE)

 Global Id:
 T0605901106

 Action Type:
 REMEDIATION

 Date:
 01/01/1950

Action: Other (Use Description Field)

 Global Id:
 T0605901106

 Action Type:
 Other

 Date:
 01/01/1950

 Action:
 Leak Discovery

 Global Id:
 T0605901106

 Action Type:
 Other

 Date:
 01/01/1950

 Action:
 Leak Reported

ORANGE CO. LUST:

Region: ORANGE Facility Id: 90UT057

Current Status: Certification (Case Closed)

Released Substance: Waste oil/Used oil Date Closed: 06/15/2004

Case Type: Other Ground Water

Record ID: RO0002273

Region: ORANGE Facility Id: 90UT057 Current Status: Not reported

Released Substance: Gasoline-Automotive (motor gasoline and additives), leaded & unleaded

Date Closed: 06/15/2004
Case Type: Not reported
Record ID: RO0002273

LUST REG 8:

Region: 8 County: Orange

Regional Board: Santa Ana Region
Facility Status: Case Closed
Case Number: 083001456T
Local Case Num: 90UT057

Case Type: Other ground water affected

Substance: 12035,800661

Qty Leaked: 0

Abate Method: Not reported Cross Street: Not reported Enf Type: CLOS

Direction Distance

Elevation Site Database(s) EPA ID Number

WORLD OIL STATION #42 (Continued)

S101609672

EDR ID Number

Funding: Not reported How Discovered: Nuisance Cor

How Discovered: Nuisance Conditions How Stopped: CF

Leak Cause: Corrosion
Leak Source: Tank
Global ID: T0605901106

How Stopped Date: 9/9/9999 Enter Date: Not reported Review Date: Not reported Prelim Assess: Not reported Discover Date: 11/13/1989 Enforcement Date: Not reported 6/15/2004 Close Date: Workplan: Not reported Pollution Char: Not reported Remed Plan: Not reported Remed Action: Not reported 10/28/1999 Monitoring: Enter Date: Not reported

GW Qualifies: =

Soil Qualifies: Not reported Operator: Not reported Facility Contact: Not reported Interim: Not reported Oversite Program: **LUST** 33.6172342 Latitude: Longitude: -117.9305584 MTBE Date: 2/4/2002 36000 Max MTBE GW: MTBE Concentration: 0

Max MTBE Soil: Not reported

MTBE Fuel: 0

MTBE Tested: MTBE Detected. Site tested for MTBE & MTBE detected

MTBE Class: *
Staff: TME
Staff Initials: JK

Lead Agency: Local Agency
Local Agency: 30000L
Hydr Basin #: Not reported

Beneficial: MAR,NAV,RARE,REC-1,REC-2,SHELL,SPWN,WILD

Priority: Not reported
Cleanup Fund Id: Not reported
Work Suspended: Not reported
Summary: Not reported

CA FID UST:

Facility ID: 30001002
Regulated By: UTNKA
Regulated ID: Not reported
Cortese Code: Not reported
SIC Code: Not reported
Facility Phone: 7146753982
Mail To: Not reported

Mailing Address: ATTN: GIL JUAREZ 930

Mailing Address 2: Not reported

Mailing City, St, Zip: NEWPORT BEACH 92663

Contact: Not reported

Direction Distance

EDR ID Number Elevation Site Database(s) **EPA ID Number**

WORLD OIL STATION #42 (Continued)

S101609672

U004049660

N/A

UST

Contact Phone: Not reported Not reported DUNs Number: NPDES Number: Not reported Not reported EPA ID: Comments: Not reported Status: Active

C18 **CHEVRON STATION #97100**

3531 NEWPORT

< 1/8 **NEWPORT BEACH, CA 92663**

1 ft.

Site 4 of 7 in cluster C

UST: Relative:

Facility ID: 3963 Higher Latitude: 33.61812 Longitude:

Actual: 9 ft.

A19 CHMIRS S106399289 3445 NEWPORT BLVD. N/A

NEWPORT BEACH, CA < 1/8

1 ft.

Site 10 of 10 in cluster A

Relative: Higher

CHMIRS:

03-0589 **OES Incident Number:** 01/30/2003 OES notification: Actual: OES Date: Not reported 8 ft. **OES Time:** Not reported Incident Date: Not reported **Date Completed:** Not reported

Not reported Property Use: Not reported Agency Id Number: Agency Incident Number: Not reported Time Notified: Not reported Time Completed: Not reported Surrounding Area: Not reported Estimated Temperature: Not reported Property Management: Not reported Special Studies 1: Not reported Special Studies 2: Not reported Special Studies 3: Not reported Special Studies 4: Not reported Special Studies 5: Not reported Special Studies 6: Not reported

-117.93031

More Than Two Substances Involved?: Not reported Resp Agncy Personel # Of Decontaminated: Not reported Responding Agency Personel # Of Injuries: Not reported Responding Agency Personel # Of Fatalities: Not reported Others Number Of Decontaminated: Not reported Others Number Of Injuries: Not reported Others Number Of Fatalities: Not reported

Not reported Vehicle Make/vear: Vehicle License Number: Not reported Vehicle State: Not reported Not reported Vehicle Id Number:

Direction Distance

EDR ID Number Elevation Site Database(s) **EPA ID Number**

(Continued) S106399289

CA/DOT/PUC/ICC Number: Not reported Not reported Company Name: Reporting Officer Name/ID: Not reported Report Date: Not reported Comments: Not reported Facility Telephone: Not reported Waterway Involved: Yes

Waterway: New Port Bay Spill Site: Not reported Cleanup By: Reporting Party Containment: Not reported Not reported What Happened: Not reported Type: Measure: Not reported

Date/Time: Not reported 2003 Year:

Other:

City of Newport Beach Agency: Incident Date: 1/30/200312:00:00 AM

Admin Agency: Orange County Emergency Management Division

Not reported

Amount: Not reported

Contained: Yes

Site Type: Merchant/Business E Date: Not reported Substance: Sewage Quantity Released: Not reported

BBLS: 0 Cups: 0 0 CUFT: Gallons: 1000 0 Grams: Pounds: 0 Liters: 0 Ounces: 0 Pints: 0 0 Quarts: Sheen: 0 Tons: 0 Unknown: 0 Evacuations: 0 Number of Injuries: 0 Number of Fatalities:

Description: Paper products in the lateral caused the release. The whole release

> went into the bay, they have closed the parking lot and contacted Orange Co. health, they will post the 33 St. channel for now swimming

for at least 72 hrs.

B20 VIP CLEANERS RCRA-SQG 1000597002 3121 W BALBOA BLVD CAD983609959

< 1/8 **NEWPORT BEACH, CA**

1 ft.

Site 2 of 3 in cluster B

RCRA-SQG: Relative:

Date form received by agency: 10/24/1991 Higher Facility name: **VIP CLEANERS**

Actual: Facility address: 3121 W BALBOA BLVD

9 ft. NEWPORT BEACH, CA 92660

Direction Distance

EDR ID Number Elevation Site Database(s) **EPA ID Number**

VIP CLEANERS (Continued)

1000597002

EPA ID: CAD983609959 Contact: YOUNG PARK

Contact address: 3121 W BALBOA BLVD

NEWPORT BEACH, CA 92660

Contact country: US

(714) 675-2254 Contact telephone: Contact email: Not reported

EPA Region: 09

Classification: Small Small Quantity Generator

Description: Handler: generates more than 100 and less than 1000 kg of hazardous

> waste during any calendar month and accumulates less than 6000 kg of hazardous waste at any time; or generates 100 kg or less of hazardous waste during any calendar month, and accumulates more than 1000 kg of

hazardous waste at any time

Owner/Operator Summary:

PARK YONG K Owner/operator name:

Owner/operator address: 3121 W BALBOA BLVD

NEWPORT BEACH, CA 92660

Owner/operator country: Not reported Owner/operator telephone: (714) 675-2254

Legal status:

Private Owner/Operator Type: Owner Owner/Op start date: Not reported Owner/Op end date: Not reported

Handler Activities Summary:

U.S. importer of hazardous waste: No Mixed waste (haz. and radioactive): No Recycler of hazardous waste: No Transporter of hazardous waste: No Treater, storer or disposer of HW: No Underground injection activity: No On-site burner exemption: No Furnace exemption: No Used oil fuel burner: No Used oil processor: No User oil refiner: No Used oil fuel marketer to burner: No Used oil Specification marketer: No Used oil transfer facility: No Used oil transporter: No

Violation Status: No violations found

D21 UNION OIL SERVICE STATION #531

3001 NEWPORT BLVD

< 1/8 **NEWPORT BEACH, CA 92660**

0.001 mi.

4 ft. Site 5 of 6 in cluster D

HIST UST: Relative:

STATE Region: Higher

00000019943 Facility ID: Actual: Facility Type: Gas Station 8 ft. Other Type: Not reported

Total Tanks: 0003

Contact Name: SI KYUN SONG

TC3765005.1s Page 40

U001577456

N/A

HIST UST

Direction Distance

EDR ID Number Elevation Site Database(s) **EPA ID Number**

UNION OIL SERVICE STATION #531 (Continued)

U001577456

Telephone: 7146733833

UNION OIL COMPANY OF CALIFORNI Owner Name:

123 CAMINO DELA REINA Owner Address: Owner City, St, Zip: SAN DIEGO, CA 92108

Tank Num: 001 Container Num: 5310-11 Year Installed: 1964 Tank Capacity: 00010000 Tank Used for: **PRODUCT** Type of Fuel: UNLEADED Tank Construction: Not reported Leak Detection: Stock Inventor, 10

Tank Num: 002 Container Num: 5310-34 Year Installed: 1964 00000280 Tank Capacity: Tank Used for: WASTE Type of Fuel: WASTE OIL Tank Construction: Not reported Leak Detection: None

Tank Num: 003 Container Num: 6310-22 Year Installed: 1964 Tank Capacity: 00010000 Tank Used for: **PRODUCT** Type of Fuel: **PREMIUM** Tank Construction: Not reported Leak Detection: Stock Inventor, 10

E22 CHMIRS \$105654972 **3206 MARCUS STREET** N/A

< 1/8 **NEWPORT BEACH, CA 92625**

0.001 mi.

Site 1 of 4 in cluster E 5 ft.

Relative: Higher

CHMIRS: **OES Incident Number:**

Actual: 8 ft.

OES notification: 08/07/1998 OES Date: Not reported OES Time: Not reported Incident Date: Not reported Not reported **Date Completed:** Property Use: Not reported Not reported Agency Id Number: Agency Incident Number: Not reported Time Notified: Not reported Time Completed: Not reported Surrounding Area: Not reported Not reported Estimated Temperature: Not reported Property Management: Special Studies 1: Not reported Special Studies 2: Not reported Special Studies 3: Not reported Special Studies 4: Not reported Special Studies 5: Not reported

98-3591

Direction Distance

Elevation Site Database(s) EPA ID Number

(Continued) S105654972

Special Studies 6: Not reported

More Than Two Substances Involved?:

Resp Agncy Personel # Of Decontaminated:
Responding Agency Personel # Of Injuries:
Responding Agency Personel # Of Fatalities:
Others Number Of Decontaminated:
Others Number Of Injuries:
Others Number Of Fatalities:
Not reported

Vehicle Make/year: Not reported Vehicle License Number: Not reported Not reported Vehicle State: Not reported Vehicle Id Number: CA/DOT/PUC/ICC Number: Not reported Company Name: Not reported Reporting Officer Name/ID: Not reported Report Date: Not reported Not reported Comments: Facility Telephone: Not reported Waterway Involved: Yes

Newport Harbor Waterway: Spill Site: Not reported Cleanup By: Reporting Party Containment: Not reported What Happened: Not reported Type: Not reported Measure: Not reported Other: Not reported Date/Time: Not reported 1998 Year:

Agency: Newport Harbor SO, Harbor Patrol

Incident Date: 8/7/199812:00:00 AM

Admin Agency: Newport Beach Fire Department

Amount: Not reported Contained: Yes

Site Type: Ship/Harbor/Port
E Date: Not reported
Substance: Engine Oil Mixture
Quantity Released: Not reported

BBLS: 0
Cups: 0
CUFT: 0

Gallons: 0.000000 Grams: 0 Pounds: 0 0 Liters: Ounces: 0 Pints: 0 Quarts: 2 Sheen: 0 0 Tons: Unknown: 0

Evacuations: 0
Number of Injuries: 0
Number of Fatalities: 0

Description: Vessel was sinking, allowed oil mixture to rise out of engine area.

Contained with booms.

Direction Distance

Elevation Site Database(s) EPA ID Number

B23 CHMIRS S107449677
South 3112 NEWPORT BLVD N/A

South 3112 NEWPORT BLVD < 1/8 NEWPORT BEACH, CA

0.003 mi.

16 ft. Site 3 of 3 in cluster B

Relative:

CHMIRS:

Higher
Actual:

9 ft.

OES Incident Number: 04-6125
OES notification: 11/23/2004
OES Date: Not reported
OES Time: Not reported
Incident Date: Not reported

Not reported Not reported **Date Completed:** Not reported Property Use: Agency Id Number: Not reported Agency Incident Number: Not reported Time Notified: Not reported Time Completed: Not reported Surrounding Area: Not reported **Estimated Temperature:** Not reported **Property Management:** Not reported Special Studies 1: Not reported Special Studies 2: Not reported Special Studies 3: Not reported Special Studies 4: Not reported Special Studies 5: Not reported Special Studies 6: Not reported

More Than Two Substances Involved?:

Resp Agncy Personel # Of Decontaminated:
Responding Agency Personel # Of Injuries:
Responding Agency Personel # Of Fatalities:
Others Number Of Decontaminated:
Others Number Of Injuries:
Others Number Of Fatalities:
Not reported
Not reported
Not reported
Not reported
Not reported
Not reported

Vehicle Make/year: Not reported Vehicle License Number: Not reported Not reported Vehicle State: Not reported Vehicle Id Number: CA/DOT/PUC/ICC Number: Not reported Company Name: Not reported Reporting Officer Name/ID: Not reported Report Date: Not reported Comments: Not reported Facility Telephone: Not reported Waterway Involved: Not reported Waterway: Not reported Not reported Spill Site: Cleanup By: Reporting Party Containment: Not reported What Happened: Not reported Type: Not reported Measure: Not reported Other: Not reported Date/Time: Not reported Year: 2004

Agency: City of Newport Beach Incident Date: 11/23/200412:00:00 AM

Admin Agency: Not reported Amount: Not reported

Direction Distance

Database(s) Elevation Site **EPA ID Number**

(Continued) S107449677

Contained: Yes Site Type: Other E Date: Not reported

Substance: Restaurant grease and water

Quantity Released: Not reported

BBLS: 0 0 Cups: CUFT: 0 Gallons: 300 Grams: 0 Pounds: 0 0 Liters: 0 Ounces: Pints: 0 Quarts: 0 Sheen: 0 0 Tons: Unknown: 0 Evacuations: 0 Number of Injuries: 0 Number of Fatalities: 0

Description: Report of grease intercepter overflowing to the street.

U003779904 C24 **CITY OF NEWPORT BEACH** UST N/A

North 3600 NEWPORT BLVD < 1/8 **NEWPORT BEACH, CA 92663**

0.010 mi.

Site 5 of 7 in cluster C 54 ft.

UST: Relative:

Higher Facility ID: 2200 Latitude: 33.6189

Actual: Longitude: -117.92998 12 ft.

HIST CORTESE C25 **MOBIL** S103696023 3600 NEWPORT BLVD North LUST N/A

< 1/8 **NEWPORT BEACH, CA 92659**

0.010 mi.

54 ft. Site 6 of 7 in cluster C

CORTESE: Relative:

CORTESE Region: Higher Facility County Code: 30 Actual: Reg By: LTNKA

12 ft. 083001790T Reg Id:

LUST:

Region: STATE Global Id: T0605901340 Latitude: 33.618978 Longitude: -117.929807 Case Type: LUST Cleanup Site Status: Completed - Case Closed

Status Date: 12/17/1993

ORANGE COUNTY LOP Lead Agency:

Case Worker: JK

Direction Distance

Elevation Site Database(s) EPA ID Number

MOBIL (Continued) S103696023

Local Agency: ORANGE COUNTY LOP

RB Case Number: 083001790T LOC Case Number: 91UT031 File Location: Local Agency

Potential Media Affect: Other Groundwater (uses other than drinking water)
Potential Contaminants of Concern: Waste Oil / Motor / Hydraulic / Lubricating, Gasoline

Site History: Not reported

Click here to access the California GeoTracker records for this facility:

Contact:

Global Id: T0605901340

Contact Type: Local Agency Caseworker
Contact Name: DENAMARIE BAKER
Organization Name: ORANGE COUNTY LOP
Address: 1241 E. DYER ROAD, STE. 120

City: SANTA ANA
Email: dbaker@ochca.com
Phone Number: 7144336255

Global Id: T0605901340

Contact Type: Regional Board Caseworker

Contact Name: ROSE SCOTT

Organization Name: SANTA ANA RWQCB (REGION 8)
Address: 3737 MAIN STREET, SUITE 500

City: RIVERSIDE

Email: rscott@waterboards.ca.gov

Phone Number: 9513206375

Status History:

Global Id: T0605901340

Status: Completed - Case Closed

Status Date: 12/17/1993

Global Id: T0605901340

Status: Open - Case Begin Date

Status Date: 02/13/1991

Regulatory Activities:

 Global Id:
 T0605901340

 Action Type:
 Other

 Date:
 01/01/1950

 Action:
 Leak Reported

 Global Id:
 T0605901340

 Action Type:
 Other

 Date:
 01/01/1950

 Action:
 Leak Discovery

ORANGE CO. LUST:

Region: ORANGE Facility Id: 91UT031

Current Status: Certification (Case Closed)
Released Substance: Waste oil/Used oil

Released Substance: Waste oil/Use Date Closed: 12/17/1993

Direction Distance

EDR ID Number Elevation Site Database(s) **EPA ID Number**

MOBIL (Continued) S103696023

Case Type: Other Ground Water

Record ID: RO0001617

ORANGE Region: Facility Id: 91UT031 **Current Status:** Not reported

Released Substance: Gasoline-Automotive (motor gasoline and additives), leaded & unleaded

Date Closed: 12/17/1993 Case Type: Not reported Record ID: RO0001617

LUST REG 8:

Region: 8 County: Orange

Regional Board: Santa Ana Region Case Closed Facility Status: 083001790T Case Number: Local Case Num: 91UT031

Case Type: Other ground water affected

12035,800661 Substance:

Qty Leaked:

Abate Method: Not reported Cross Street: Not reported Enf Type: NONE Funding: Not reported How Discovered: Tank Closure Close Tank How Stopped: Leak Cause: Unknown Leak Source: Unknown T0605901340 Global ID: How Stopped Date: 9/9/9999 Enter Date: Not reported Review Date: Not reported Not reported Prelim Assess: 2/13/1991 Discover Date: Not reported **Enforcement Date:** Close Date: 11/23/1993 Workplan: Not reported Not reported Pollution Char: Remed Plan: Not reported Not reported Remed Action: Monitoring: Not reported Enter Date: Not reported GW Qualifies: Not reported Soil Qualifies: Not reported Not reported

Operator: Facility Contact: Not reported Interim: Not reported Oversite Program: LUST Latitude: 33.6176592 Longitude: -117.9300844 MTBE Date: Not reported Max MTBE GW: Not reported MTBE Concentration: 0

Max MTBE Soil: Not reported

MTBE Fuel:

Not Required to be Tested. MTBE Tested:

Direction Distance

Elevation Site Database(s) **EPA ID Number**

MOBIL (Continued) S103696023

MTBE Class: RS Staff: Staff Initials: JK

Local Agency Lead Agency: Local Agency: 30000L Hydr Basin #: Not reported Beneficial: MAR

Priority: Not reported Cleanup Fund Id: Not reported Work Suspended: Not reported Not reported Summary:

CHMIRS S100221280 E26

wsw 3300 MARCUS AVENUE < 1/8 **NEWPORT BEACH, CA 92663**

0.014 mi.

Actual:

7 ft.

75 ft. Site 2 of 4 in cluster E

CHMIRS: Relative:

OES Incident Number: Lower

OES notification: Not reported OES Date: Not reported **OES Time:** Not reported 10-JUN-90 Incident Date: **Date Completed:** 10-JUN-90

9099260

Not reported Not reported

Not reported

A.J. WAGNER B/C

400 Property Use: Agency Id Number: 30055 Agency Incident Number: 010529 Time Notified: 826 Time Completed: 921 Surrounding Area: 400

Estimated Temperature:

Property Management:

Company Name:

Not reported Special Studies 1: Special Studies 2: Not reported Special Studies 3: Not reported Special Studies 4: Not reported Not reported Special Studies 5: Special Studies 6: Not reported More Than Two Substances Involved?: Resp Agncy Personel # Of Decontaminated: Responding Agency Personel # Of Injuries: Responding Agency Personel # Of Fatalities: 0 Others Number Of Decontaminated: 0 Others Number Of Injuries: 0 Others Number Of Fatalities: 0 Not reported Vehicle Make/year: Not reported Vehicle License Number: Vehicle State: Not reported Vehicle Id Number: Not reported CA/DOT/PUC/ICC Number: Not reported

Reporting Officer Name/ID: Report Date: 08-OCT-90 Comments:

714 644-3103 Facility Telephone: Waterway Involved: Not reported Waterway: Not reported

EDR ID Number

N/A

Direction Distance

EDR ID Number Elevation Site Database(s) **EPA ID Number**

(Continued) S100221280

Spill Site: Not reported Not reported Cleanup By: Containment: Not reported What Happened: Not reported Type: Not reported Measure: Not reported Other: Not reported Date/Time: Not reported 88-92 Year: Agency: Not reported Incident Date: Not reported Not reported Admin Agency: Amount: Not reported Contained: Not reported Site Type: Not reported E Date: 17-MAY-91 Not reported Substance: Quantity Released: Not reported BBLS: Not reported Cups: Not reported CUFT: Not reported Gallons: Not reported Grams: Not reported Pounds: Not reported Liters: Not reported Not reported Ounces: Pints: Not reported Quarts: Not reported Sheen: Not reported Not reported Tons: Not reported Unknown: Evacuations: Not reported Number of Injuries: Not reported Number of Fatalities: Not reported Description: Not reported

C27 **CHMIRS** S100276654 NNW 3531 NEWPORT BLVD./SHORT STREET N/A

< 1/8 0.036 mi. 188 ft.

NEWPORT BEACH, CA 92663 Site 7 of 7 in cluster C

Time Notified:

Relative:

Actual:

9 ft.

CHMIRS:

Higher

OES Incident Number: 9100225 OES notification: Not reported OES Date: Not reported **OES Time:** Not reported 18-MAR-91 Incident Date: **Date Completed:** 18-MAR-91 Property Use: Not reported Agency Id Number: 30055 104774 Agency Incident Number:

Time Completed: 1600 Surrounding Area: Not reported Estimated Temperature: Not reported Property Management: Not reported Not reported Special Studies 1:

1535

TC3765005.1s Page 48

MAP FINDINGS Map ID Direction

Distance

Elevation Site Database(s) **EPA ID Number**

0

0 0

0

(Continued) S100276654

Special Studies 2: Not reported Not reported Special Studies 3: Special Studies 4: Not reported Special Studies 5: Not reported Special Studies 6: Not reported More Than Two Substances Involved?: Resp Agncy Personel # Of Decontaminated: Responding Agency Personel # Of Injuries: Responding Agency Personel # Of Fatalities: 0 Others Number Of Decontaminated: Others Number Of Injuries: Others Number Of Fatalities: Vehicle Make/year: Not reported Vehicle License Number: Not reported Vehicle State: Not reported Vehicle Id Number: Not reported CA/DOT/PUC/ICC Number: Not reported Company Name: Not reported Reporting Officer Name/ID: A.J. WAGNER 18-JUN-92 Report Date: Comments: Facility Telephone: 714 644-3103 Not reported Waterway Involved: Waterway: Not reported Spill Site: Not reported Cleanup By: Not reported Containment: Not reported What Happened: Not reported Type: Not reported Not reported Measure: Not reported Other: Date/Time: Not reported 88-92 Year: Agency: Not reported Not reported Incident Date: Not reported Admin Agency: Amount: Not reported Contained: Not reported Site Type: Not reported E Date: 18-JUN-92 Substance: Not reported Not reported Quantity Released: BBLS: Not reported Cups: Not reported CUFT: Not reported Gallons: Not reported Grams: Not reported Pounds: Not reported Liters: Not reported Not reported Ounces: Pints: Not reported Quarts: Not reported Sheen: Not reported Not reported Tons:

Not reported

Not reported

Not reported

Unknown:

Evacuations: Number of Injuries:

Direction Distance

EDR ID Number Elevation Site Database(s) **EPA ID Number**

(Continued) S100276654

Number of Fatalities: Not reported Description: Not reported

E28 CHMIRS S100276340 **313 33RD STREET** N/A

wsw

< 1/8 **NEWPORT BEACH, CA 92660**

0.042 mi.

220 ft. Site 3 of 4 in cluster E

CHMIRS: Relative:

OES Incident Number: 9099261 Higher OES notification: Not reported Actual: OES Date: Not reported 9 ft. **OES Time:** Not reported Incident Date: 11-JUN-90 11-JUN-90 **Date Completed:**

Property Use: 400 Agency Id Number: 30055 90-010529 Agency Incident Number: Time Notified: 0

Time Completed: 850 Surrounding Area: 400 Estimated Temperature:

Not reported **Property Management:** Not reported Special Studies 1: Not reported Special Studies 2: Not reported Special Studies 3: Not reported Special Studies 4: Not reported Special Studies 5: Not reported Special Studies 6: Not reported More Than Two Substances Involved?: Resp Agncy Personel # Of Decontaminated: Responding Agency Personel # Of Injuries:

Responding Agency Personel # Of Fatalities: 0 Others Number Of Decontaminated: 0 Others Number Of Injuries: 0 Others Number Of Fatalities: 0 Vehicle Make/year: Not reported

Not reported Vehicle License Number: Not reported Vehicle State: Vehicle Id Number: Not reported CA/DOT/PUC/ICC Number: Not reported Company Name: Not reported Reporting Officer Name/ID: B/C A. WAGNER

11-JUL-90 Report Date: Comments:

714 644-3103 Facility Telephone: Not reported Waterway Involved: Waterway: Not reported Spill Site: Not reported Cleanup By: Not reported Not reported Containment: What Happened: Not reported Type: Not reported Measure: Not reported Other: Not reported Not reported Date/Time: Year: 88-92

Direction Distance

EDR ID Number Elevation Site Database(s) **EPA ID Number**

(Continued) S100276340

Agency: Not reported Not reported Incident Date: Not reported Admin Agency: Not reported Amount: Contained: Not reported Not reported Site Type: 20-MAY-91 E Date: Not reported Substance: Quantity Released: Not reported BBLS: Not reported Cups: Not reported CUFT: Not reported Gallons: Not reported Grams: Not reported Pounds: Not reported Liters: Not reported Not reported Ounces: Pints: Not reported Quarts: Not reported Sheen: Not reported Not reported Tons: Unknown: Not reported Evacuations: Not reported Number of Injuries: Not reported Number of Fatalities: Not reported Description: Not reported

ERNS 90170134 E29 wsw **313 33RD STREET** N/A

NEWPORT BEACH, CA 92663 < 1/8

0.042 mi.

220 ft. Site 4 of 4 in cluster E

Relative: Click this hyperlink while viewing on your computer to access

Higher additional ERNS detail in the EDR Site Report.

Actual:

9 ft. D30 CHMIRS S105660505 SSE 2902 NEWPORT BLVD N/A

< 1/8 **NEWPORT BEACH, CA**

0.046 mi.

241 ft. Site 6 of 6 in cluster D

Relative:

CHMIRS:

OES Incident Number: 99-3288 Higher

OES notification: 08/05/1999 Actual: Not reported OES Date: 8 ft. Not reported **OES Time:** Incident Date: Not reported

Not reported **Date Completed:** Property Use: Not reported Not reported Agency Id Number: Agency Incident Number: Not reported Time Notified: Not reported Time Completed: Not reported Surrounding Area: Not reported Estimated Temperature: Not reported Property Management: Not reported

Direction Distance Elevation

Site Database(s) EPA ID Number

(Continued) S105660505

Special Studies 1: Not reported Special Studies 2: Not reported Special Studies 3: Not reported Special Studies 4: Not reported Special Studies 5: Not reported Special Studies 6: Not reported Special Studies 6: Not reported

Vehicle Make/year:

More Than Two Substances Involved?:

Resp Agncy Personel # Of Decontaminated:
Responding Agency Personel # Of Injuries:
Responding Agency Personel # Of Fatalities:
Others Number Of Decontaminated:
Others Number Of Injuries:
Others Number Of Fatalities:
Not reported

Not reported

Vehicle License Number: Not reported Vehicle State: Not reported Not reported Vehicle Id Number: CA/DOT/PUC/ICC Number: Not reported Company Name: Not reported Reporting Officer Name/ID: Not reported Report Date: Not reported Comments: Not reported Facility Telephone: Not reported Waterway Involved: Yes Waterway: Pacific Ocean Spill Site: Not reported Cleanup By: Unknown Containment: Not reported What Happened: Not reported Type: Not reported Not reported Measure: Other: Not reported Date/Time: Not reported Year: 1999

Agency: Newport Hazmat 62 Incident Date: 8/5/199912:00:00 AM

Admin Agency: Newport Beach Fire Department

Amount: Not reported

Contained: Yes

Site Type: Industrial Plant
E Date: Not reported
Substance: glycol
Quantity Released: Not reported

BBLS: 0 0 Cups: CUFT: 0 Gallons: 15 Grams: 0 Pounds: 0 0 Liters: Ounces: 0 Pints: 0 Quarts: 0 Sheen: 0 Tons: 0 0 Unknown: Evacuations: 0

Direction Distance

EDR ID Number Elevation Site **EPA ID Number** Database(s)

(Continued) S105660505

Number of Injuries: 0 Number of Fatalities: 0

Description: Pump broke at Newport Brewing Co. Company employees attempted to

flush substance down storm drains. Investigation ongoing

F31 **ERNS** 90186209

N/A

NNE 3432 VIA OPORTO RD < 1/8 **NEWPORT BEACH, CA 92661**

0.051 mi.

269 ft. Site 1 of 7 in cluster F

Relative: Click this hyperlink while viewing on your computer to access Higher

additional ERNS detail in the EDR Site Report.

Actual:

11 ft. G32

PHILIPS ONE HR PHOTO RCRA-SQG 1000818594 CAD983644766

SSE 2825 NEWPORT BLVD **NEWPORT BEACH, CA** < 1/8

0.067 mi.

356 ft. Site 1 of 4 in cluster G

RCRA-SQG: Relative:

Contact address:

Date form received by agency: 08/04/1992 Higher PHILIPS ONE HR PHOTO Facility name:

Facility address: Actual: 2825 NEWPORT BLVD 8 ft. NEWPORT BEACH, CA 92663

EPA ID: CAD983644766

Mailing address: NEWPORT BLVD

NEWPORT BEACH, CA 92663 PHILIP YANG KIM Contact:

> 2825 NEWPORT BLVD NEWPORT BEACH, CA 92663

Contact country: US

Contact telephone: (213) 627-9803 Contact email: Not reported

EPA Region:

Classification: Small Small Quantity Generator

Description: Handler: generates more than 100 and less than 1000 kg of hazardous

waste during any calendar month and accumulates less than 6000 kg of hazardous waste at any time; or generates 100 kg or less of hazardous waste during any calendar month, and accumulates more than 1000 kg of

hazardous waste at any time

Owner/Operator Summary:

Owner/operator name: PHILIP YANG KIM

Owner/operator address: 110 E 9TH ST CALIF MART B 265

LOS ANGELES, CA 90079

Owner/operator country: Not reported Owner/operator telephone: (213) 627-9805 Legal status: Private Owner/Operator Type: Owner Owner/Op start date: Not reported Owner/Op end date: Not reported

Handler Activities Summary:

U.S. importer of hazardous waste: No Mixed waste (haz. and radioactive): No

Direction Distance

EDR ID Number Elevation Site Database(s) **EPA ID Number**

PHILIPS ONE HR PHOTO (Continued)

1000818594

1000819999

CAD983660192

RCRA-SQG

Recycler of hazardous waste: No Transporter of hazardous waste: No Treater, storer or disposer of HW: No Underground injection activity: No On-site burner exemption: No Furnace exemption: No Used oil fuel burner: No Used oil processor: Nο User oil refiner: No Used oil fuel marketer to burner: No Used oil Specification marketer: No Used oil transfer facility: No Used oil transporter: No

Violation Status: No violations found

G33 **SEA CREST CLEANERS** SSE 2825 NEWPORT BLVD UNIT A **NEWPORT BEACH, CA** < 1/8

0.067 mi.

8 ft.

356 ft. Site 2 of 4 in cluster G

RCRA-SQG: Relative:

Date form received by agency: 10/11/1995 Higher

SEA CREST CLEANERS Facility name: Facility address: Actual: 2825 NEWPORT BLVD UNIT A

NEWPORT BEACH, CA 92661 EPA ID: CAD983660192

Contact: TINA HOFFMAN

Contact address: 2825 NEWPORT BLVD UNIT A

NEWPORT BEACH, CA 92661

Contact country: US

Contact telephone: (714) 675-0815 Contact email: Not reported

EPA Region: 09

Classification: Small Small Quantity Generator

Description: Handler: generates more than 100 and less than 1000 kg of hazardous

waste during any calendar month and accumulates less than 6000 kg of hazardous waste at any time; or generates 100 kg or less of hazardous waste during any calendar month, and accumulates more than 1000 kg of

hazardous waste at any time

Owner/Operator Summary:

TINA HOFFMAN Owner/operator name:

2825 NEWPORT BLVD UNIT A Owner/operator address:

NEWPORT BEACH, CA 92661

Owner/operator country: Not reported Owner/operator telephone: (714) 675-0815 Legal status: Private Owner/Operator Type: Owner

Owner/Op start date: Not reported Owner/Op end date: Not reported

Handler Activities Summary:

U.S. importer of hazardous waste: No Mixed waste (haz. and radioactive): No Recycler of hazardous waste: No Transporter of hazardous waste: No

Direction Distance

Elevation Site Database(s) EPA ID Number

SEA CREST CLEANERS (Continued)

1000819999

EDR ID Number

Treater, storer or disposer of HW: No Underground injection activity: No On-site burner exemption: No Furnace exemption: No Used oil fuel burner: No Used oil processor: No User oil refiner: No Used oil fuel marketer to burner: Nο Used oil Specification marketer: No

Used oil Specification marketer: No Used oil transfer facility: No Used oil transporter: No

Violation Status: No violations found

F34 IMAGE GRAPHIC RCRA-SQG 1000233302 NE 3428 VIA LIDO CAD982344715

NE 3428 VIA LIDO
< 1/8 NEWPORT BEACH, CA</p>

0.072 mi.

Actual:

382 ft. Site 2 of 7 in cluster F

Relative: RCRA-SQG:

Higher Date form received by agency: 01/13/1988

Facility name: IMAGE GRAPHIC Facility address: 3428 VIA LIDO

8 ft. NEWPORT BEACH, CA 92663 EPA ID: CAD982344715

EPA ID: CAD982344715

Mailing address: VIA LIDO

NEWPORT BEACH, CA 92663
Contact: ENVIRONMENTAL MANAGER

Contact address: 3428 VIA LIDO

NEWPORT BEACH, CA 92663

Contact country: US

Contact telephone: (714) 673-0920 Contact email: Not reported

EPA Region: 09

Classification: Small Small Quantity Generator

Description: Handler: generates more than 100 and less than 1000 kg of hazardous

waste during any calendar month and accumulates less than 6000 kg of hazardous waste at any time; or generates 100 kg or less of hazardous waste during any calendar month, and accumulates more than 1000 kg of

hazardous waste at any time

Owner/Operator Summary:

Owner/operator name: STEVEN HUNT
Owner/operator address: NOT REQUIRED

NOT REQUIRED, ME 99999

Owner/operator country: Not reported
Owner/operator telephone: (415) 555-1212
Legal status: Private
Owner/Operator Type: Owner

Owner/Op start date: Not reported Owner/Op end date: Not reported

Owner/operator name: NOT REQUIRED Owner/operator address: NOT REQUIRED

NOT REQUIRED, ME 99999

Owner/operator country: Not reported
Owner/operator telephone: (415) 555-1212

Direction Distance

EDR ID Number Elevation Site Database(s) **EPA ID Number**

IMAGE GRAPHIC (Continued)

1000233302

S103654183

N/A

ENVIROSTOR

Legal status: Private Operator Owner/Operator Type: Owner/Op start date: Not reported Owner/Op end date: Not reported

Handler Activities Summary:

U.S. importer of hazardous waste: No Mixed waste (haz. and radioactive): No Recycler of hazardous waste: No Transporter of hazardous waste: No Treater, storer or disposer of HW: No Underground injection activity: No On-site burner exemption: No Furnace exemption: No Used oil fuel burner: No Used oil processor: No User oil refiner: No Used oil fuel marketer to burner: No Used oil Specification marketer: No Used oil transfer facility: No Used oil transporter: No

Violation Status: No violations found

NE 3424 VIA LIDO < 1/8

NEWPORT BEACH, CA 92663

0.074 mi.

F35

390 ft. Site 3 of 7 in cluster F

Relative: Higher

ENVIROSTOR:

LIDO CLEANERS

Site Type: Evaluation Site Type Detailed: Evaluation Acres: Not reported NPL: NO

Actual: 8 ft.

SMBRP Regulatory Agencies: Lead Agency: **SMBRP** Program Manager: Not reported Supervisor: Not reported Division Branch: Cleanup Cypress Facility ID: 60000726 Site Code: Not reported Assembly: Not reported Senate: Not reported Special Program: Not reported

Status: Refer: 1248 Local Agency

Status Date: 08/24/2007

Restricted Use: NO

Site Mgmt. Req.: NONE SPECIFIED Funding: Not Applicable

Latitude: 0 Longitude:

APN: NONE SPECIFIED Past Use: NONE SPECIFIED Potential COC: NONE SPECIFIED

Confirmed COC: NONE SPECIFIED, NONE SPECIFIED

Potential Description: NONE SPECIFIED 60000726 Alias Name:

Direction Distance

EDR ID Number Elevation Site Database(s) **EPA ID Number**

LIDO CLEANERS (Continued) S103654183

Alias Type: **Envirostor ID Number**

Completed Info:

Completed Area Name: Not reported Completed Sub Area Name: Not reported Completed Document Type: Not reported Completed Date: Not reported Comments: Not reported

Future Area Name: Not reported Future Sub Area Name: Not reported Future Document Type: Not reported Future Due Date: Not reported Not reported Schedule Area Name: Schedule Sub Area Name: Not reported Not reported Schedule Document Type: Not reported Schedule Due Date: Schedule Revised Date: Not reported

H36 **ERNS** 2005624311 WNW 3412 MARCUS AVE

N/A

S109038655

N/A

CHMIRS

< 1/8

NEWPORT BEACH, CA 92663

0.080 mi.

Actual:

Site 1 of 3 in cluster H 422 ft.

Relative: Click this hyperlink while viewing on your computer to access Lower

additional ERNS detail in the EDR Site Report.

7 ft. H37

WNW **3410 MARCUS NEWPORT BEACH, CA**

< 1/8

0.082 mi.

432 ft. Site 2 of 3 in cluster H

Relative:

CHMIRS:

Lower

OES Incident Number: 06-1083 02/20/2006 OES notification:

Actual: 7 ft.

OES Date: Not reported **OES Time:** Not reported Incident Date: Not reported **Date Completed:** Not reported Not reported Property Use: Not reported Agency Id Number: Agency Incident Number: Not reported Time Notified: Not reported Time Completed: Not reported Surrounding Area: Not reported Estimated Temperature: Not reported Not reported **Property Management:** Special Studies 1: Not reported Not reported Special Studies 2: Special Studies 3: Not reported Special Studies 4: Not reported Special Studies 5: Not reported Special Studies 6: Not reported

More Than Two Substances Involved?: Not reported Resp Agncy Personel # Of Decontaminated: Not reported

Map ID MAP FINDINGS
Direction

Distance Elevation Site

Site Database(s) EPA ID Number

(Continued) S109038655

Responding Agency Personel # Of Injuries:
Responding Agency Personel # Of Fatalities:
Others Number Of Decontaminated:
Others Number Of Injuries:
Others Number Of Fatalities:
Not reported
Not reported
Not reported
Not reported

Not reported Vehicle Make/year: Not reported Vehicle License Number: Vehicle State: Not reported Vehicle Id Number: Not reported CA/DOT/PUC/ICC Number: Not reported Not reported Company Name: Not reported Reporting Officer Name/ID: Not reported Report Date: Comments: Not reported Facility Telephone: Not reported Waterway Involved: Not reported Newport Harbor Waterway: Spill Site: Not reported Cleanup By: Sea Tow Not reported Containment: What Happened: Not reported Type: Not reported Measure: Not reported Other: Not reported Date/Time: Not reported Year: 2006

Agency: Orange Co SD

Incident Date: 2/20/2006 12:00:00 AM

Admin Agency: Newport Beach Fire Department

Amount: Not reported Contained: Yes Site Type: Waterways E Date: Not reported Substance: Gasoline Quantity Released: Not reported

BBLS: 0 Cups: 0 CUFT: 0 20 Gallons: 0 Grams: Pounds: 0 0 Liters: Ounces: 0 Pints: 0 Quarts: 0 Sheen: 0 Tons: Unknown: 0 Evacuations: 0 Number of Injuries: 0 Number of Fatalities:

Description: A boat sunk. CF 3422GR. The owner of the boat is on scene. Absorpment

booms are in place.

Direction Distance

Elevation Site Database(s) EPA ID Number

38 CHMIRS S107449261 SW 221 32ND ST N/A

< 1/8 NEWPORT BEACH, CA 92658

0.093 mi. 492 ft.

Relative: CHMIRS:

Higher

OES Incident Number: 04-6502
OES notification: 12/12/2004
OES Date: Not reported
OES Time: Net reported

Actual: 9 ft.

OES Time: Not reported Incident Date: Not reported **Date Completed:** Not reported Property Use: Not reported Agency Id Number: Not reported Agency Incident Number: Not reported Time Notified: Not reported Time Completed: Not reported Surrounding Area: Not reported **Estimated Temperature:** Not reported **Property Management:** Not reported Special Studies 1: Not reported Special Studies 2: Not reported Special Studies 3: Not reported Special Studies 4: Not reported Special Studies 5: Not reported Special Studies 6: Not reported

More Than Two Substances Involved?:

Resp Agncy Personel # Of Decontaminated:
Responding Agency Personel # Of Injuries:
Responding Agency Personel # Of Fatalities:
Others Number Of Decontaminated:
Others Number Of Injuries:
Others Number Of Fatalities:
Not reported
Not reported
Not reported
Not reported
Not reported
Not reported

Vehicle Make/year: Not reported Vehicle License Number: Not reported Not reported Vehicle State: Not reported Vehicle Id Number: CA/DOT/PUC/ICC Number: Not reported Company Name: Not reported Reporting Officer Name/ID: Not reported Report Date: Not reported Comments: Not reported Facility Telephone: Not reported Waterway Involved: Not reported Waterway: Not reported Not reported Spill Site: Cleanup By: Reporting Party Containment: Not reported What Happened: Not reported Type: Not reported Not reported Measure: Other: Not reported Date/Time: Not reported Year: 2004

Agency: City of Newport Beach
Incident Date: 12/12/200412:00:00 AM
Admin Agency: Newport Beach Fire Department

Amount: Not reported

Direction Distance

EDR ID Number Elevation Site Database(s) **EPA ID Number**

(Continued) S107449261

Contained: Yes Site Type: Residence Not reported E Date: Substance: Sewage Quantity Released: Not reported

BBLS: Cups: 0 CUFT: 0 Gallons: 10 Grams: 0 0 Pounds: 0 Liters: Ounces: 0 Pints: 0 Quarts: 0 Sheen: 0 0 Tons: Unknown: 0 Evacuations: 0 Number of Injuries: 0 Number of Fatalities: 0

Description: Substance was released from the clean-out due to root blockage.

F39 CHMIRS S100221530 NE 3450 VIA OPORTO N/A

< 1/8

NEWPORT BEACH, CA 92663

0.094 mi.

496 ft. Site 4 of 7 in cluster F

CHMIRS: Relative: Higher **OES Incident Number:** 9099516

OES notification: Not reported Actual: OES Date: Not reported 9 ft. OES Time: Not reported 08-SEP-90 Incident Date:

> **Date Completed:** 09-SEP-90 Property Use: Not reported 30055 Agency Id Number: 017188 Agency Incident Number: Time Notified: 825 Time Completed: 1225 Surrounding Area: Not reported

> **Estimated Temperature:** Not reported **Property Management:**

Vehicle Make/year:

Special Studies 1: Not reported Special Studies 2: Not reported Special Studies 3: Not reported Special Studies 4: Not reported Special Studies 5: Not reported Special Studies 6: Not reported More Than Two Substances Involved?: Resp Agncy Personel # Of Decontaminated: Responding Agency Personel # Of Injuries: Responding Agency Personel # Of Fatalities: 0 Others Number Of Decontaminated: 0 0 Others Number Of Injuries: Others Number Of Fatalities: 0

Not reported

Direction Distance

EDR ID Number Elevation Site Database(s) **EPA ID Number**

(Continued) S100221530

Vehicle License Number: Not reported Not reported Vehicle State: Vehicle Id Number: Not reported CA/DOT/PUC/ICC Number: Not reported Company Name: Not reported Reporting Officer Name/ID: A.J. WAGNER B/C

08-OCT-90 Report Date:

Comments:

Facility Telephone: 714 644-3103 Waterway Involved: Not reported Not reported Waterway: Spill Site: Not reported Cleanup By: Not reported Containment: Not reported What Happened: Not reported Type: Not reported Measure: Not reported Other: Not reported Date/Time: Not reported 88-92 Year:

Not reported Agency: Incident Date: Not reported Not reported Admin Agency: Amount: Not reported Contained: Not reported Site Type: Not reported 06-JUN-91 E Date: Substance: Not reported Quantity Released: Not reported BBLS: Not reported Not reported Cups: CUFT: Not reported Gallons: Not reported Grams: Not reported Not reported Pounds: Not reported Liters: Not reported Ounces: Pints: Not reported Quarts: Not reported Sheen: Not reported Tons: Not reported Unknown: Not reported Evacuations: Not reported Number of Injuries: Not reported Number of Fatalities: Not reported Description: Not reported

F40 **ERNS** 90180837 3450 VIA OPORTO N/A

NE

< 1/8 **NEWPORT BEACH, CA 92661**

0.094 mi.

496 ft. Site 5 of 7 in cluster F

Relative: Click this hyperlink while viewing on your computer to access

Higher additional ERNS detail in the EDR Site Report.

Actual: 9 ft.

Direction Distance

EDR ID Number Elevation Site Database(s) **EPA ID Number**

F41 **ERNS** 2009912285 NE

3446 VIA OPORTO N/A

< 1/8 **NEWPORT BEACH, CA 92663** 0.096 mi.

506 ft. Site 6 of 7 in cluster F

Relative: Click this hyperlink while viewing on your computer to access

Higher additional ERNS detail in the EDR Site Report.

Actual:

9 ft. F42 CHMIRS S100276469

NE 3432 VIA OPORTO

< 1/8 **NEWPORT BEACH, CA 92663**

0.099 mi.

525 ft. Site 7 of 7 in cluster F

Relative: Higher Actual:

8 ft.

CHMIRS:

OES Incident Number: 9099628 OES notification: Not reported OES Date: Not reported OES Time: Not reported 16-OCT-90 Incident Date:

Date Completed: 16-OCT-90 Property Use: 099 Agency Id Number: 30055 Agency Incident Number: UNKNOWN Time Notified: 1245 Time Completed: 1420

Surrounding Area: 942 **Estimated Temperature:** Not reported Property Management: Not reported Special Studies 1: Not reported Special Studies 2: Not reported Special Studies 3: Not reported Special Studies 4: Not reported

Special Studies 5: Not reported Special Studies 6: Not reported More Than Two Substances Involved?: Resp Agncy Personel # Of Decontaminated: Responding Agency Personel # Of Injuries: Responding Agency Personel # Of Fatalities: 0 Others Number Of Decontaminated: 0

0 Others Number Of Injuries: Others Number Of Fatalities: 0 Vehicle Make/year: Not reported

Not reported Vehicle License Number: Not reported Vehicle State: Vehicle Id Number: Not reported CA/DOT/PUC/ICC Number: Not reported Company Name: Not reported Reporting Officer Name/ID: B/C AJ WAGNER

Report Date: 16-OCT-90

Comments:

Facility Telephone: 714 644-3103 Waterway Involved: Not reported Waterway: Not reported Spill Site: Not reported Cleanup By: Not reported Containment: Not reported What Happened: Not reported Not reported Type:

N/A

Direction Distance

EDR ID Number Elevation Site Database(s) **EPA ID Number**

(Continued) S100276469

Measure: Not reported Not reported Other: Not reported Date/Time: 88-92 Year: Agency: Not reported Not reported Incident Date: Not reported Admin Agency: Amount: Not reported Contained: Not reported Site Type: Not reported 13-JUN-91 E Date: Substance: Not reported Quantity Released: Not reported BBLS: Not reported Cups: Not reported CUFT: Not reported Not reported Gallons: Grams: Not reported Pounds: Not reported Liters: Not reported Not reported Ounces: Pints: Not reported Quarts: Not reported Sheen: Not reported Tons: Not reported Unknown: Not reported Evacuations: Not reported Number of Injuries: Not reported Number of Fatalities: Not reported Description: Not reported

143 **CHMIRS** S100276777 ΝE **3412 VIA OPORTO** N/A

< 1/8 **NEWPORT BEACH, CA 92663**

0.102 mi.

OES Incident Number:

OES notification:

541 ft. Relative:

Site 1 of 7 in cluster I

Higher Actual: 8 ft.

CHMIRS:

OES Date: Not reported **OES Time:** Not reported 31-MAY-91 Incident Date: **Date Completed:** 01-JUN-91 Property Use: Not reported Agency Id Number: 30055 Agency Incident Number: 9350 Time Notified: 1841 Time Completed: 580

9100463

Not reported

Surrounding Area: Not reported Estimated Temperature: Not reported Not reported Property Management: Special Studies 1: Not reported Not reported Special Studies 2: Special Studies 3: Not reported Special Studies 4: Not reported Special Studies 5: Not reported Special Studies 6: Not reported Map ID MAP FINDINGS
Direction

Distance Elevation Site

Database(s) EPA ID Number

(Continued) S100276777

More Than Two Substances Involved?: Ν Resp Agncy Personel # Of Decontaminated: Responding Agency Personel # Of Injuries: 0 Responding Agency Personel # Of Fatalities: 0 Others Number Of Decontaminated: 0 Others Number Of Injuries: 0 Others Number Of Fatalities: 0 Vehicle Make/year: Not reported Vehicle License Number: Not reported Vehicle State: Not reported Vehicle Id Number: Not reported Not reported CA/DOT/PUC/ICC Number: Company Name: Not reported

Report Date: 16-AUG-91

B/C A.J. WAGNER

Comments: Y

Reporting Officer Name/ID:

Facility Telephone: 714 644-3103 Waterway Involved: Not reported Waterway: Not reported Spill Site: Not reported Cleanup By: Not reported Containment: Not reported What Happened: Not reported Type: Not reported Measure: Not reported Other: Not reported Date/Time: Not reported Year: 88-92 Agency: Not reported Not reported Incident Date: Admin Agency: Not reported Amount: Not reported Contained: Not reported

Site Type: Not reported 08-JUL-92 E Date: Not reported Substance: Quantity Released: Not reported BBLS: Not reported Cups: Not reported CUFT: Not reported Gallons: Not reported Grams: Not reported Pounds: Not reported Liters: Not reported Not reported Ounces: Pints: Not reported Quarts: Not reported Sheen: Not reported Tons: Not reported Unknown: Not reported Not reported Evacuations: Number of Injuries: Not reported Not reported Number of Fatalities: Description: Not reported

Direction Distance

Distance EDR ID Number

Elevation Site EDR ID Number

EDR ID Number

I44 ERNS 91219770
NE 3412 VIA OPORTO N/A

< 1/8 NEWPORT BEACH, CA

0.102 mi.

541 ft. Site 2 of 7 in cluster I

Relative: Click this hyperlink while viewing on your computer to access Higher

additional ERNS detail in the EDR Site Report.

Actual:

8 ft. I45

NE 3404 VIA OPORTO, LIDO MARINA VILLAGE. SLIP C

< 1/8 NEWPORT BEACH, CA

0.104 mi.

Actual:

8 ft.

550 ft. Site 3 of 7 in cluster I

Relative: CHMIRS:

Higher

OES Incident Number: 04-3274
OES notification: 06/24/2004
OES Date: Not reported
OES Time: Not reported
Incident Date: Not reported
Date Completed: Not reported
Property Use: Not reported

Agency Id Number: Not reported Agency Incident Number: Not reported Time Notified: Not reported Time Completed: Not reported Surrounding Area: Not reported **Estimated Temperature:** Not reported Property Management: Not reported Special Studies 1: Not reported Special Studies 2: Not reported Special Studies 3: Not reported Special Studies 4: Not reported Special Studies 5: Not reported

Special Studies 6: Not reported More Than Two Substances Involved?: Not reported Resp Agncy Personel # Of Decontaminated: Not reported Responding Agency Personel # Of Injuries: Not reported Responding Agency Personel # Of Fatalities: Not reported Others Number Of Decontaminated: Not reported Others Number Of Injuries: Not reported Others Number Of Fatalities: Not reported

Vehicle Make/year: Not reported Not reported Vehicle License Number: Not reported Vehicle State: Vehicle Id Number: Not reported CA/DOT/PUC/ICC Number: Not reported Company Name: Not reported Reporting Officer Name/ID: Not reported Report Date: Not reported Not reported Comments: Facility Telephone: Not reported Not reported Waterway Involved: Waterway: Newport Harbor Spill Site: Not reported Cleanup Bv: Unknown Containment: Not reported What Happened: Not reported Not reported Type:

CHMIRS

S107449806

N/A

Direction Distance

Elevation Site Database(s) EPA ID Number

(Continued) S107449806

Measure: Not reported
Other: Not reported
Date/Time: Not reported
Year: 2004
Agency: private citizen

Incident Date: 6/24/200412:00:00 AM

Admin Agency: Newport Beach Fire Department

0

Amount: Not reported

Contained: No

Site Type: Ship/Harbor/Port E Date: Not reported

Substance: fuel
Quantity Released: Not reported

BBLS: 0
Cups: 0
CUFT: 0

Gallons: 0.000000

Grams: 0 Pounds: 0 0 Liters: 0 Ounces: Pints: 0 Quarts: 0 Sheen: Tons: 0 Unknown: 0 Evacuations: 0 Number of Injuries: 0

Number of Fatalities:

Description: Oil is seen coming from boat's generator only when the generator is

running. It causes a sheen around the boat.

 I46
 CHMIRS \$106395813

 NE 3405 VIA OPORTO
 N/A

NE 3405 VIA OPORTO < 1/8 NEWPORT BEACH, CA

0.104 mi.

550 ft. Site 4 of 7 in cluster I

Relative: Higher CHMIRS:

Actual:

8 ft.

OES Incident Number: 03-1540 OES notification: 03/20/2003 OES Date: Not reported **OES Time:** Not reported Incident Date: Not reported Not reported **Date Completed:** Property Use: Not reported Not reported Agency Id Number: Agency Incident Number: Not reported Not reported

Time Notified: Time Completed: Not reported Surrounding Area: Not reported Not reported Estimated Temperature: Not reported Property Management: Special Studies 1: Not reported Special Studies 2: Not reported Not reported Special Studies 3: Special Studies 4: Not reported Special Studies 5: Not reported

Direction Distance

Elevation Site Database(s) EPA ID Number

(Continued) S106395813

Special Studies 6: Not reported

More Than Two Substances Involved?:

Resp Agncy Personel # Of Decontaminated:
Responding Agency Personel # Of Injuries:
Responding Agency Personel # Of Fatalities:
Others Number Of Decontaminated:
Others Number Of Injuries:
Others Number Of Fatalities:
Not reported

Vehicle Make/year: Not reported Vehicle License Number: Not reported Not reported Vehicle State: Not reported Vehicle Id Number: CA/DOT/PUC/ICC Number: Not reported Company Name: Not reported Reporting Officer Name/ID: Not reported Report Date: Not reported Not reported Comments: Facility Telephone: Not reported Waterway Involved: Yes

Newport Harbor Waterway: Spill Site: Not reported Cleanup By: Responsible Party Containment: Not reported What Happened: Not reported Type: Not reported Measure: Not reported Other: Not reported Date/Time: Not reported 2003 Year:

Agency: Newport Harbor Patrol Incident Date: 3/20/200312:00:00 AM

Admin Agency: Newport Beach Fire Department

Amount: Not reported Contained: Yes

Site Type: Ship/Harbor/Port E Date: Not reported

Substance: 20% Unk. Oil with 80% Diesel Fuel

Quantity Released: Not reported

BBLS: 0
Cups: 0
CUFT: 0

Gallons: 0.000000 Grams: 0

Pounds: 0 0 Liters: Ounces: 0 Pints: 0 Quarts: 2 Sheen: 0 0 Tons: Unknown: 0 Evacuations: 0 Number of Injuries: 0 Number of Fatalities: 0

Description: Product was accidentally spilled from the dock.

Direction Distance

EDR ID Number Elevation Site Database(s) **EPA ID Number**

147 **ERNS** 2004726057

N/A

NE 3404 VIA OPORTO < 1/8 **NEWPORT BEACH, CA**

0.104 mi.

550 ft. Site 5 of 7 in cluster I

Relative: Click this hyperlink while viewing on your computer to access Higher

additional ERNS detail in the EDR Site Report.

Actual:

00-1294

8 ft. H48 **CHMIRS** S105668420 N/A

West 316 35S (WELL)

UNINCORPORATED COUNTY AREA, CA 93276 < 1/8

0.108 mi.

571 ft. Site 3 of 3 in cluster H

CHMIRS: Relative:

Higher Actual:

8 ft.

OES Incident Number:

OES notification: 03/18/2000 OES Date: Not reported **OES Time:** Not reported Incident Date: Not reported **Date Completed:** Not reported

Property Use: Not reported Not reported Agency Id Number: Agency Incident Number: Not reported Time Notified: Not reported Time Completed: Not reported Surrounding Area: Not reported **Estimated Temperature:** Not reported Property Management: Not reported Special Studies 1: Not reported Special Studies 2: Not reported Special Studies 3: Not reported Special Studies 4: Not reported Not reported Special Studies 5:

Special Studies 6: Not reported More Than Two Substances Involved?: Not reported Resp Agncy Personel # Of Decontaminated: Not reported Responding Agency Personel # Of Injuries: Not reported Responding Agency Personel # Of Fatalities: Not reported Others Number Of Decontaminated: Not reported Others Number Of Injuries: Not reported Others Number Of Fatalities: Not reported

Vehicle Make/year: Not reported Not reported Vehicle License Number: Not reported Vehicle State: Vehicle Id Number: Not reported CA/DOT/PUC/ICC Number: Not reported Company Name: Not reported Reporting Officer Name/ID: Not reported Not reported Report Date: Comments: Not reported Facility Telephone: Not reported

Waterway Involved: No Waterway: Not reported Spill Site: Not reported Reporting Party Cleanup Bv: Containment: Not reported What Happened: Not reported Not reported Type:

Direction Distance

Elevation Site Database(s) EPA ID Number

(Continued) S105668420

Measure: Not reported Other: Not reported Date/Time: Not reported Year: 2000

Agency: Occidental at Elk Hills Incident Date: 3/18/200012:00:00 AM

Admin Agency: Kern Co. Environmental Health Dept.

Amount: Not reported
Contained: Yes
Site Type: Oil Field
E Date: Not reported
Substance: Crude Oil
Quantity Released: Not reported

BBLS: 14
Cups: 0
CUFT: 0

0.000000 Gallons: Grams: 0 Pounds: 0 0 Liters: Ounces: 0 Pints: 0 Quarts: 0 Sheen: Tons: 0 Unknown: 0

Unknown: 0
Evacuations: 0
Number of Injuries: 0
Number of Fatalities: 0

Description: The stuffing box on the well blew up.

G49 UNDESIGNATED PARKING AREA HIST CORTESE \$101307823

SSE 2809 NEWPORT

< 1/8 NEWPORT BEACH, CA 92660

0.110 mi.

580 ft. Site 3 of 4 in cluster G

Relative: CORTESE:

 Higher
 Region:
 CORTESE

 Facility County Code:
 30

 Actual:
 Reg By:
 LTNKA

 8 ft.
 Reg Id:
 083001570T

LUST:

 Region:
 STATE

 Global Id:
 T0605901199

 Latitude:
 33.6137141

 Longitude:
 -117.9301549

 Case Type:
 LUST Cleanup Site

 Status:
 Completed - Case Closed

 Status Date:
 11/07/1990

Lead Agency: ORANGE COUNTY LOP

Case Worker: JK

Local Agency: ORANGE COUNTY LOP

RB Case Number: 083001570T LOC Case Number: 90UT156 File Location: Local Agency LUST

N/A

Direction Distance

Elevation Site Database(s) EPA ID Number

UNDESIGNATED PARKING AREA (Continued)

S101307823

EDR ID Number

Potential Media Affect: Other Groundwater (uses other than drinking water)
Potential Contaminants of Concern: Waste Oil / Motor / Hydraulic / Lubricating, Kerosene

Site History: Not reported

Click here to access the California GeoTracker records for this facility:

Contact:

Global Id: T0605901199

Contact Type: Local Agency Caseworker
Contact Name: DENAMARIE BAKER
Organization Name: ORANGE COUNTY LOP
Address: 1241 E. DYER ROAD, STE. 120

City: SANTA ANA
Email: dbaker@ochca.com
Phone Number: 7144336255

Global Id: T0605901199

Contact Type: Regional Board Caseworker Contact Name: PATRICIA HANNON

Organization Name: SANTA ANA RWQCB (REGION 8)
Address: 3737 MAIN STREET, SUITE 500

City: RIVERSIDE

Email: phannon@waterboards.ca.gov

Phone Number: Not reported

Status History:

Global Id: T0605901199

Status: Completed - Case Closed

Status Date: 11/07/1990

Global Id: T0605901199

Status: Open - Case Begin Date

Status Date: 05/04/1990

Regulatory Activities:

 Global Id:
 T0605901199

 Action Type:
 Other

 Date:
 01/01/1950

 Action:
 Leak Discovery

 Global Id:
 T0605901199

 Action Type:
 Other

 Date:
 01/01/1950

 Action:
 Leak Reported

ORANGE CO. LUST:

Region: ORANGE Facility Id: 90UT156

Current Status: Certification (Case Closed)

Released Substance: Motor oil
Date Closed: 11/07/1990
Case Type: Other Ground Water

Record ID: RO0000767

Region: ORANGE

Direction Distance

Elevation Site Database(s) **EPA ID Number**

UNDESIGNATED PARKING AREA (Continued)

S101307823

EDR ID Number

Facility Id: 90UT156 **Current Status:** Not reported Released Substance: Kerosene Date Closed: 11/07/1990 Case Type: Not reported Record ID: RO0000767

LUST REG 8:

Region: 8 County: Orange

Regional Board: Santa Ana Region Facility Status: Case Closed Case Number: 083001570T Local Case Num: 90UT156

Case Type: Other ground water affected

8008206,8 Substance:

Qtv Leaked:

Abate Method: Not reported Cross Street: Not reported Enf Type: Not reported Not reported Funding: Tank Closure How Discovered: How Stopped: Close Tank Leak Cause: Unknown Leak Source: Unknown Global ID: T0605901199 How Stopped Date: 9/9/9999 Enter Date: Not reported Review Date: Not reported Not reported Prelim Assess: Discover Date: 5/4/1990 **Enforcement Date:** Not reported 11/7/1990 Close Date: Workplan: Not reported Pollution Char: Not reported Remed Plan: Not reported Remed Action: Not reported Monitoring: Not reported Not reported Enter Date: GW Qualifies: Not reported

Operator: Not reported Facility Contact: Not reported Interim: Not reported Oversite Program: LUST 33.6138783 Latitude: Longitude: -117.9297424 MTBE Date: Not reported Max MTBE GW: Not reported

MTBE Concentration: 0

Soil Qualifies:

Max MTBE Soil: Not reported

MTBE Fuel:

MTBE Tested: Not Required to be Tested.

Not reported

MTBE Class:

PAH Staff: Staff Initials:

Local Agency Lead Agency:

Direction Distance

EDR ID Number Elevation Site Database(s) **EPA ID Number**

UNDESIGNATED PARKING AREA (Continued)

S101307823

CAD982360414

Local Agency: 30000L Hydr Basin #: Not reported Beneficial: MUN Priority: Not reported Cleanup Fund Id: Not reported Not reported Work Suspended: Summary: Not reported

U003778847 G50 UST **UNDERSIGNED PARKING AREA** N/A

SSE 2809 NEWPORT BLVD

NEWPORT BEACH, CA 92663 < 1/8

0.110 mi.

580 ft. Site 4 of 4 in cluster G

UST: Relative:

Facility ID: 11319 Higher Latitude: 33.61325 Actual: Longitude: -117.92928

8 ft.

J51 **NEWPORT PLATING CO #3 CERC-NFRAP** 1003879086

SSE 2815 VILLA WAY

< 1/8 **NEWPORT BEACH, CA 92661**

0.111 mi.

585 ft. Site 1 of 6 in cluster J CERC-NFRAP:

Relative: Lower

Site ID: 0902599

Federal Facility: Not a Federal Facility Actual: NPL Status: Not on the NPL

7 ft. Non NPL Status: NFRAP-Site does not qualify for the NPL based on existing information

CERCLIS-NFRAP Site Contact Details:

Contact Sequence ID: 13052145.00000 Person ID: 9271184.00000

Contact Sequence ID: 13290452.00000 Person ID: 13003854.00000

Contact Sequence ID: 13296047.00000 Person ID: 13003858.00000

Contact Sequence ID: 13301905.00000 13004003.00000 Person ID:

CERCLIS-NFRAP Assessment History:

PRELIMINARY ASSESSMENT Action:

Date Started:

Date Completed: 10/01/88

NFRAP-Site does not qualify for the NPL based on existing information Priority Level:

Action: **ARCHIVE SITE**

Date Started: 11 Date Completed: 10/01/88 Priority Level: Not reported

Direction Distance

EDR ID Number Elevation Site Database(s) **EPA ID Number**

NEWPORT PLATING CO #3 (Continued)

Action: **DISCOVERY**

Date Started: 11

11/01/87 Date Completed: Priority Level: Not reported

J52 **NEWPORT PLATING COMPANY #3 ENVIROSTOR 1000348933** N/A

SSE 2815 VILLA WAY

< 1/8 **NEWPORT BEACH, CA 92661**

0.111 mi.

585 ft. Site 2 of 6 in cluster J

Relative:

Actual:

ENVIROSTOR:

Lower

Site Type: Historical Site Type Detailed: * Historical Acres: Not reported

7 ft. NPL: NO

Regulatory Agencies: NONE SPECIFIED Lead Agency: NONE SPECIFIED Program Manager: Not reported

Referred - Not Assigned Supervisor: Division Branch: Cleanup Cypress Facility ID: 30340151 Site Code: Not reported

74 Assembly: Senate: 37 Special Program: * CERC2 Status: Refer: RCRA Status Date: 08/26/1988

Restricted Use: NO

NONE SPECIFIED Site Mgmt. Req.: Funding: Not reported Latitude: 33.61350 Longitude: -117.9283 APN: NONE SPECIFIED Past Use: NONE SPECIFIED

Confirmed COC: NONE SPECIFIED, NONE SPECIFIED

NONE SPECIFIED

Potential Description: NONE SPECIFIED Alias Name: **CALDWELL PLATING** Alias Type: Alternate Name Alias Name: CAD982360414

Alias Type: **EPA Identification Number**

Alias Name: 30340151

Envirostor ID Number Alias Type:

Completed Info:

Potential COC:

PROJECT WIDE Completed Area Name: Completed Sub Area Name: Not reported Completed Document Type: Site Screening Completed Date: 08/26/1988

Comments: SITE SCREENING DONE NFA UNDER CERCLA; PENDING STATUS FOR DHS BECAUSE

RCRA REGULATED FACILITY.

Completed Area Name: PROJECT WIDE Completed Sub Area Name: Not reported

Completed Document Type: Preliminary Assessment Report

Completed Date: 10/19/1987

PRELIM ASSESS DONE NO EVIDENCE OF NEWPORT PLATING EVER BEING AT 2815 Comments:

1003879086

Direction Distance

EDR ID Number Elevation Site Database(s) **EPA ID Number**

NEWPORT PLATING COMPANY #3 (Continued)

1000348933

VILLA WAY

PROJECT WIDE Completed Area Name: Completed Sub Area Name: Not reported Completed Document Type: Site Screening Completed Date: 05/13/1987

Comments: SITE SCREENING DONE CERCLA GRANT PA REQ'D.

Completed Area Name: PROJECT WIDE Completed Sub Area Name: Not reported Completed Document Type: * Discovery 08/01/1981 Completed Date:

FACILITY IDENTIFIED PHONE CO. SEARCH. Comments:

Future Area Name: Not reported Future Sub Area Name: Not reported Not reported Future Document Type: Future Due Date: Not reported Schedule Area Name: Not reported Schedule Sub Area Name: Not reported Schedule Document Type: Not reported Schedule Due Date: Not reported Schedule Revised Date: Not reported

K53 ERNS 8716807

N/A

East 3336 VIA LIDO ST.- PUBLIC HARBOR(REAR) < 1/8 **NEWPORT BEACH, CA**

0.115 mi.

606 ft. Site 1 of 3 in cluster K

Relative: Click this hyperlink while viewing on your computer to access

Higher additional ERNS detail in the EDR Site Report.

Actual:

8 ft. J54 **NEWPORT PLATING COMPANY**

S101126353 Cortese SSE 2810 VILLA WAY **HIST CORTESE** N/A

NEWPORT BEACH, CA ENVIROSTOR

1/8-1/4

0.126 mi.

664 ft. Site 3 of 6 in cluster J

CORTESE: Relative:

Region: **CORTESE** Lower

Envirostor Id: Not reported Actual: Not reported Site/Facility Type: 7 ft. Cleanup Status: Not reported

Status Date: Not reported Site Code: Not reported Not reported Latitude: Not reported Longitude: Not reported Owner: Enf Type: Not reported Not reported Swat R: CORTESE Flag: Order No: Not reported

Waste Discharge System No: Not reported Effective Date: Not reported

Region 2:

WID Id: 8 302547N01

Direction Distance

EDR ID Number Elevation Site Database(s) **EPA ID Number**

NEWPORT PLATING COMPANY (Continued)

S101126353

Solid Waste Id No: Not reported Not reported Waste Management Uit Name:

CORTESE Region: Envirostor Id: Not reported Site/Facility Type: Not reported Cleanup Status: Not reported Status Date: Not reported Site Code: Not reported Latitude: Not reported Not reported Longitude: Not reported Owner: Not reported Enf Type: Swat R: Not reported CORTESE Flag: Order No: Not reported Waste Discharge System No: Not reported Effective Date: Not reported Region 2: 8 302547N01 WID Id:

Solid Waste Id No: Not reported Waste Management Uit Name: Not reported

CORTESE:

CORTESE Region: Facility County Code: 30 WBC&D Reg By: Reg Id: 8 302547N01

ENVIROSTOR:

Site Type: Historical Site Type Detailed: * Historical Acres: Not reported NPL:

NO

NONE SPECIFIED Regulatory Agencies: NONE SPECIFIED Lead Agency: Program Manager: Not reported

Referred - Not Assigned Supervisor: Division Branch: Cleanup Cypress 30340050 Facility ID:

Site Code: Not reported Assembly: 74 37 Senate:

Special Program: * CERC2

Refer: Other Agency Status:

Status Date: 09/30/1987

Restricted Use: NO

NONE SPECIFIED Site Mgmt. Req.: Funding: Not reported Latitude: 33.61350 Longitude: -117.9283

APN: NONE SPECIFIED Past Use: NONE SPECIFIED

* Metals - Other Inorganic Solid Waste, * AQUEOUS SOLUTION WITH Potential COC:

TOTAL ORGANIC RESIDUES >= 10. * CONTAMINATED SOIL. * ACID SOLUTION 2>PH WITH METALS, * AQUEOUS SOLUTION 2<PH<12.5, WITH REACTIVE ANIONS,

Direction Distance

Elevation Site Database(s) EPA ID Number

NEWPORT PLATING COMPANY (Continued)

S101126353

EDR ID Number

Cadmium and compounds, Chromium VI, Cyanide (free, Nickel

Confirmed COC: * Metals - Other Inorganic Solid Waste, * AQUEOUS SOLUTION WITH

TOTAL ORGANIC RESIDUES >= 10, * CONTAMINATED SOIL, * ACID SOLUTION 2>PH WITH METALS, * AQUEOUS SOLUTION 2<PH<12.5, WITH REACTIVE ANIONS,

Cadmium and compounds, Chromium VI, Cyanide (free, Nickel, NONE

SPECIFIED

Potential Description: NONE SPECIFIED
Alias Name: 110002801120
Alias Type: EPA (FRS #)
Alias Name: 30340050

Alias Type: Envirostor ID Number

Completed Info:

Completed Area Name: PROJECT WIDE Completed Sub Area Name: Not reported

Completed Document Type: Preliminary Assessment Report

Completed Date: 10/16/1987

Comments: PRELIM ASSESS DONE DHS-PENDING STATUS; RWQCB AND CO HLTH INVOLVED IN

AN ENFORCEMENT ACTION.

Completed Area Name: PROJECT WIDE
Completed Sub Area Name: Not reported
Completed Document Type: Site Screening
Completed Date: 02/13/1987

Comments: SITE SCREENING DONE RATIONALE FOR PA: MORE INFO. NEEDED.

Future Area Name: Not reported Not reported Future Sub Area Name: Future Document Type: Not reported Future Due Date: Not reported Not reported Schedule Area Name: Schedule Sub Area Name: Not reported Schedule Document Type: Not reported Schedule Due Date: Not reported Not reported Schedule Revised Date:

J55 NEWPORT PLATING CO CERC-NFRAP 1000348895
SSE 2810 VILLA WAY RCRA-SQG CAD982360356

1/8-1/4 NEWPORT BEACH, CA 92663

0.126 mi.

NEW ON BEACH, OA SECO

664 ft. Site 4 of 6 in cluster J

Relative: CERC-NFRAP:

Lower Site ID: 0902597

Federal Facility: Not a Federal Facility

Actual: NPL Status: Not on the NPL

7 ft. Non NPL Status: NFRAP-Site does not qualify for the NPL based on existing information

CERCLIS-NFRAP Site Contact Details:

Contact Sequence ID: 13054882.00000 Person ID: 9271184.00000

Contact Sequence ID: 13290075.00000
Person ID: 13003854.00000

Contact Sequence ID: 13295670.00000 Person ID: 13003858.00000

Direction Distance

Elevation Site Database(s) EPA ID Number

NEWPORT PLATING CO (Continued)

1000348895

EDR ID Number

Contact Sequence ID: 13301528.00000 Person ID: 13004003.00000

CERCLIS-NFRAP Assessment History:

Action: PRELIMINARY ASSESSMENT

11

Date Started: / /

Date Completed: 04/27/89

Priority Level: NFRAP-Site does not qualify for the NPL based on existing information

Action: ARCHIVE SITE

Date Started:

Date Completed: 04/27/89
Priority Level: Not reported

Action: DISCOVERY

Date Started: / /
Date Completed: 11/01/87
Priority Level: Not reported

RCRA-SQG:

Date form received by agency: 09/01/1996

Facility name: NEWPORT PLATING Facility address: 2810 VILLA WAY

NEWPORT BEACH, CA 92663

EPA ID: CAD982360356 Mailing address: 2807 VILLA WAY

NEWPORT BEACH, CA 92663

Contact: Not reported
Contact address: Not reported
Not reported

Contact country: Not reported
Contact telephone: Not reported
Contact email: Not reported

EPA Region: 09

Classification: Small Small Quantity Generator

Description: Handler: generates more than 100 and less than 1000 kg of hazardous

waste during any calendar month and accumulates less than 6000 kg of hazardous waste at any time; or generates 100 kg or less of hazardous waste during any calendar month, and accumulates more than 1000 kg of

hazardous waste at any time

Owner/Operator Summary:

Owner/operator name: NOT REQUIRED Owner/operator address: NOT REQUIRED

NOT REQUIRED, ME 99999

Owner/operator country: Not reported
Owner/operator telephone: (415) 555-1212
Legal status: Private
Owner/Operator Type: Operator
Owner/Op start date: Not reported
Owner/Op end date: Not reported

Owner/operator name: G MCCULLOCH Owner/operator address: NOT REQUIRED

NOT REQUIRED, ME 99999

Owner/operator country: Not reported

Direction Distance

EDR ID Number Elevation Site Database(s) **EPA ID Number**

NEWPORT PLATING CO (Continued)

1000348895

Owner/operator telephone: (415) 555-1212 Legal status: Private Owner/Operator Type: Owner Owner/Op start date: Not reported Owner/Op end date: Not reported

Handler Activities Summary:

U.S. importer of hazardous waste: No Mixed waste (haz. and radioactive): No Recycler of hazardous waste: No Transporter of hazardous waste: No Treater, storer or disposer of HW: No Underground injection activity: No On-site burner exemption: No Furnace exemption: No Used oil fuel burner: No Used oil processor: No User oil refiner: No Used oil fuel marketer to burner: No Used oil Specification marketer: No Used oil transfer facility: No Used oil transporter: No

Historical Generators:

Date form received by agency: 08/21/1990

Facility name: **NEWPORT PLATING** Classification: Large Quantity Generator

Violation Status: No violations found

156 **ERNS** 2001588610 **ENE 3366 VIA LIDO**

N/A

S105670012

N/A

CHMIRS

1/8-1/4

NEW PORT BEACH, CA

0.134 mi.

707 ft. Site 6 of 7 in cluster I

Relative: Click this hyperlink while viewing on your computer to access

Lower additional ERNS detail in the EDR Site Report.

Actual:

7 ft. 157

ENE 3366 VIA LIDO

1/8-1/4 **NEWPORT BEACH, CA**

0.135 mi.

Actual:

7 ft.

711 ft. Site 7 of 7 in cluster I

CHMIRS: Relative:

OES Incident Number: 01-7204 Lower

OES notification: 12/13/2001 OES Date: Not reported **OES Time:** Not reported

Incident Date: Not reported Not reported **Date Completed:** Not reported Property Use: Agency Id Number: Not reported Agency Incident Number: Not reported Time Notified: Not reported Time Completed: Not reported

Direction Distance

Elevation Site Database(s) EPA ID Number

(Continued) S105670012

Surrounding Area: Not reported Not reported Estimated Temperature: Property Management: Not reported Special Studies 1: Not reported Special Studies 2: Not reported Special Studies 3: Not reported Special Studies 4: Not reported Special Studies 5: Not reported Special Studies 6: Not reported

More Than Two Substances Involved?:
Resp Agncy Personel # Of Decontaminated:
Responding Agency Personel # Of Injuries:
Responding Agency Personel # Of Fatalities:
Others Number Of Decontaminated:
Others Number Of Injuries:
Others Number Of Fatalities:
Not reported

Vehicle Make/year: Not reported Vehicle License Number: Not reported Vehicle State: Not reported Vehicle Id Number: Not reported CA/DOT/PUC/ICC Number: Not reported Company Name: Not reported Reporting Officer Name/ID: Not reported Report Date: Not reported Comments: Not reported Not reported Facility Telephone: Waterway Involved: Yes

Waterway Involved: Yes
Waterway: Newport Bay
Spill Site: Not reported
Cleanup By: Unknown
Containment: Not reported
What Happened: Not reported
Type: Not reported

Type: Not reported Measure: Not reported Other: Not reported Date/Time: Not reported Year: 2001
Agency: NRC

Incident Date: 12/13/200112:00:00 AM

Admin Agency: Newport Beach Fire Department

Amount: Not reported
Contained: Unknown
Site Type: Ship/Harbor/Port
E Date: Not reported
Substance: Unk. Oil;;;
Quantity Released: Not reported

BBLS: Cups: 0 CUFT: 0 0 Gallons: Grams: 0 Pounds: 0 Liters: 0 0 Ounces: Pints: 0 Quarts: 0 Sheen: 0

Direction Distance

EDR ID Number Elevation Site Database(s) **EPA ID Number**

(Continued) S105670012

Tons: 0

0.000000 Unknown: Evacuations: n Number of Injuries: 0 Number of Fatalities:

Description: The caller is reporting an unknown sheen on the water. Cause is

> unknown. The sheen is located around a vessel that had been in the process of having it's bilges steam cleaned. The company states there

was no oil in the machine. Absorbents appliedd

CHMIRS S100221547 J58 SE **2806 LAFAYETTE AVENUE** N/A

Ν

0

0

0

1/8-1/4 0.137 mi. **NEWPORT BEACH, CA 92663**

725 ft. Site 5 of 6 in cluster J

Relative:

Actual:

8 ft.

Higher

CHMIRS:

OES Incident Number: 9099533 OES notification: Not reported Not reported OES Date: Not reported **OES Time:** Incident Date: 15-SEP-90 15-SEP-90

Date Completed: Not reported Property Use: Agency Id Number: 30055 017630 Agency Incident Number: Time Notified: 903 Time Completed: 910

Surrounding Area: Not reported Estimated Temperature: Not reported

Property Management: U

Special Studies 1: Not reported Special Studies 2: Not reported Special Studies 3: Not reported Special Studies 4: Not reported Special Studies 5: Not reported Special Studies 6: Not reported More Than Two Substances Involved?: Resp Agncy Personel # Of Decontaminated: Responding Agency Personel # Of Injuries: Responding Agency Personel # Of Fatalities:

Others Number Of Decontaminated:

Others Number Of Injuries: 0 Others Number Of Fatalities: 0 Vehicle Make/year: Not reported Vehicle License Number: Not reported Not reported Vehicle State: Not reported Vehicle Id Number: CA/DOT/PUC/ICC Number: Not reported Not reported Company Name: Reporting Officer Name/ID: A.J. WAGNER, B/C

Report Date: 08-OCT-90

Comments:

Facility Telephone: 714 644-3103 Waterway Involved: Not reported Waterway: Not reported Spill Site: Not reported Cleanup By: Not reported

Direction Distance

EDR ID Number Elevation Site Database(s) **EPA ID Number**

(Continued) S100221547

Containment: Not reported What Happened: Not reported Not reported Type: Measure: Not reported Other: Not reported Date/Time: Not reported 88-92 Year: Agency: Not reported Incident Date: Not reported Admin Agency: Not reported Not reported Amount: Not reported Contained: Not reported Site Type: E Date: 07-JUN-91 Substance: Not reported Quantity Released: Not reported Not reported BBLS: Cups: Not reported CUFT: Not reported Gallons: Not reported Grams: Not reported Pounds: Not reported Liters: Not reported Ounces: Not reported Pints: Not reported Quarts: Not reported Sheen: Not reported Tons: Not reported Unknown: Not reported Evacuations: Not reported Number of Injuries: Not reported Number of Fatalities: Not reported

J59 **ERNS** 2008877393 N/A

SE 2804 LAFAYETTE AVE. **NEWPORT BEACH, CA 92663** 1/8-1/4

Description:

0.138 mi.

726 ft. Site 6 of 6 in cluster J

Relative: Click this hyperlink while viewing on your computer to access

Not reported

Higher additional ERNS detail in the EDR Site Report.

Actual:

8 ft. 60 SHELL OIL (FORMER)

North **3600 COAST**

1/8-1/4 **NEWPORT BEACH, CA 92625**

0.149 mi. 788 ft.

LUST: Relative:

STATE Higher Region: Global Id: T0605926684 Actual: Latitude: 33.594546 19 ft.

Longitude: -117.86831 Case Type: LUST Cleanup Site

Status: Completed - Case Closed

Status Date: 08/01/2006 S104791776

N/A

LUST

Direction Distance

EDR ID Number Elevation Site Database(s) **EPA ID Number**

SHELL OIL (FORMER) (Continued)

S104791776

Lead Agency: ORANGE COUNTY LOP

Case Worker: JK

Local Agency: ORANGE COUNTY LOP

RB Case Number: Not reported 03UT002 LOC Case Number:

Local Agency Warehouse File Location:

Other Groundwater (uses other than drinking water) Potential Media Affect:

Potential Contaminants of Concern: Gasoline Site History: Not reported

Click here to access the California GeoTracker records for this facility:

Contact:

T0605926684 Global Id:

Local Agency Caseworker Contact Type: Contact Name: DENAMARIE BAKER Organization Name: ORANGE COUNTY LOP Address: 1241 E. DYER ROAD, STE. 120

City: SANTA ANA Email: dbaker@ochca.com Phone Number: 7144336255

T0605926684 Global Id:

Contact Type: Regional Board Caseworker CARL BERNHARDT Contact Name:

SANTA ANA RWQCB (REGION 8) Organization Name: 3737 MAIN STREET, SUITE 500 Address:

RIVERSIDE City:

Email: cbernhardt@waterboards.ca.gov

Phone Number: 9517824495

Status History:

Global Id: T0605926684

Status: Completed - Case Closed

08/01/2006 Status Date:

Global Id: T0605926684

Status: Open - Case Begin Date

12/04/2002 Status Date:

T0605926684 Global Id:

Status: Open - Site Assessment

Status Date: 03/24/2003

Global Id: T0605926684

Open - Site Assessment Status:

Status Date: 05/31/2005

Regulatory Activities:

Global Id: T0605926684 Action Type: Other Date: 01/01/1950 Action: Leak Reported

T0605926684 Global Id: Action Type: Other 01/01/1950 Date:

Map ID MAP FINDINGS
Direction

Distance Elevation

ation Site Database(s) EPA ID Number

SHELL OIL (FORMER) (Continued)

S104791776

EDR ID Number

Action: Leak Began

 Global Id:
 T0605926684

 Action Type:
 ENFORCEMENT

 Date:
 01/08/2003

Action: Notice of Responsibility

 Global Id:
 T0605926684

 Action Type:
 ENFORCEMENT

 Date:
 02/15/2005

 Action:
 Staff Letter

 Global Id:
 T0605926684

 Action Type:
 ENFORCEMENT

 Date:
 01/27/2004

 Action:
 Staff Letter

 Global Id:
 T0605926684

 Action Type:
 ENFORCEMENT

 Date:
 05/19/2004

 Action:
 Staff Letter

 Global Id:
 T0605926684

 Action Type:
 ENFORCEMENT

 Date:
 08/01/2006

Action: Closure/No Further Action Letter

 Global Id:
 T0605926684

 Action Type:
 REMEDIATION

 Date:
 01/01/1950

 Action:
 Excavation

 Global Id:
 T0605926684

 Action Type:
 Other

 Date:
 01/01/1950

 Action:
 Leak Discovery

 Region:
 STATE

 Global Id:
 T0605900266

 Latitude:
 33.594696

 Longitude:
 -117.868188

 Case Type:
 LUST Cleanup Site

 Status:
 Completed - Case Closed

Status Date: 04/25/2001

Lead Agency: ORANGE COUNTY LOP

Case Worker: JK

Local Agency: ORANGE COUNTY LOP

RB Case Number: 083000340T LOC Case Number: 86UT030 File Location: Local Agency

Potential Media Affect: Other Groundwater (uses other than drinking water)

Potential Contaminants of Concern: Gasoline Site History: Not reported

Click here to access the California GeoTracker records for this facility:

Direction Distance

Elevation Site Database(s) EPA ID Number

SHELL OIL (FORMER) (Continued)

S104791776

EDR ID Number

Contact:

Global Id: T0605900266

Contact Type: Local Agency Caseworker
Contact Name: DENAMARIE BAKER
Organization Name: ORANGE COUNTY LOP
Address: 1241 E. DYER ROAD, STE. 120

City: SANTA ANA
Email: dbaker@ochca.com
Phone Number: 7144336255

Global Id: T0605900266

Contact Type: Regional Board Caseworker Contact Name: CARL BERNHARDT

Organization Name: SANTA ANA RWQCB (REGION 8)
Address: 3737 MAIN STREET, SUITE 500

City: RIVERSIDE

Email: cbernhardt@waterboards.ca.gov

Phone Number: 9517824495

Status History:

Global Id: T0605900266

Status: Completed - Case Closed

Status Date: 04/25/2001

Global Id: T0605900266

Status: Open - Case Begin Date

Status Date: 04/25/2001

ORANGE CO. LUST:

Region: ORANGE Facility Id: 86UT030

Current Status: Certification (Case Closed)

Released Substance: Gasoline-Automotive (motor gasoline and additives), leaded & unleaded

Date Closed: 04/25/2001 Case Type: Other Ground Water Record ID: RO0001474

Pogion: OPANCE

Region: ORANGE Facility Id: 03UT002

Current Status: Certification (Case Closed)

Released Substance: Gasoline-Automotive (motor gasoline and additives), leaded & unleaded

Date Closed: 08/01/2006

Case Type: Other Ground Water

Record ID: RO0003121

LUST REG 8:

Region: 8 County: Orange

Regional Board: Santa Ana Region
Facility Status: Case Closed
Case Number: 083000944T
Local Case Num: Not reported
Case Type: Soil only
Substance: Gasoline

Map ID MAP FINDINGS
Direction

Distance Elevation

n Site Database(s) EPA ID Number

SHELL OIL (FORMER) (Continued)

S104791776

EDR ID Number

Qty Leaked: Not reported Abate Method: Not reported Cross Street: **GOLDEN ROD** Enf Type: **CLOS** Funding: State Funds How Discovered: Not reported Not reported How Stopped: Leak Cause: Not reported Leak Source: Not reported Global ID: T0605900751 How Stopped Date: Not reported 12/17/1984 Enter Date: Review Date: Not reported Prelim Assess: Not reported Discover Date: Not reported **Enforcement Date:** Not reported 12/17/1984 Close Date: Not reported Workplan: Pollution Char: Not reported Remed Plan: Not reported Remed Action: Not reported Monitoring: Not reported Enter Date: 12/17/1984 GW Qualifies: Not reported

Soil Qualifies: Not reported Operator: Not reported Facility Contact: Not reported Interim: Not reported Oversite Program: LUST Latitude: 33.6359361 -117.876406 Longitude: MTBE Date: Not reported Max MTBE GW: Not reported

MTBE Concentration: 0

Max MTBE Soil: Not reported

MTBE Fuel: 1

MTBE Tested: Site NOT Tested for MTBE.Includes Unknown and Not Analyzed.

MTBE Class: *
Staff: CAB
Staff Initials: Not reported
Lead Agency: Regional Board

Local Agency: 30000

Hydr Basin #: COASTAL PLAIN OF ORA

Beneficial: Not reported Priority: Not reported Cleanup Fund Id: Not reported Work Suspended: Not reported Summary: Not reported

Direction Distance

Elevation Site Database(s) **EPA ID Number**

61 **CHMIRS** S100277054 SE **3010 LAFAYETTE AVENUE** N/A

1/8-1/4 0.150 mi. 792 ft.

NEWPORT BEACH, CA 92663

Time Notified:

Relative:

CHMIRS:

Lower

9101124 OES Incident Number: OES notification: Not reported

Actual: 7 ft.

OES Date: Not reported **OES Time:** Not reported Incident Date: 16-DEC-91 **Date Completed:** 16-DEC-91 Property Use: Not reported 30055 Agency Id Number: Agency Incident Number: 121876

1149

1247

Time Completed: Surrounding Area: Not reported **Estimated Temperature:** Not reported **Property Management:** Not reported Special Studies 1: Not reported Special Studies 2: Not reported Special Studies 3: Not reported Special Studies 4: Not reported Special Studies 5: Not reported Special Studies 6: Not reported More Than Two Substances Involved?:

Ν Resp Agncy Personel # Of Decontaminated: Responding Agency Personel # Of Injuries: Responding Agency Personel # Of Fatalities: 0 Others Number Of Decontaminated: 0 Others Number Of Injuries: 0 Others Number Of Fatalities: 0

Vehicle Make/year: Not reported Vehicle License Number: Not reported Not reported Vehicle State: Not reported Vehicle Id Number: CA/DOT/PUC/ICC Number: Not reported Company Name: Not reported B/C A.J. WAGNER Reporting Officer Name/ID:

Report Date: 08-JAN-92

Comments:

Facility Telephone: 714 644-3103 Waterway Involved: Not reported Waterway: Not reported Not reported Spill Site: Cleanup By: Not reported Containment: Not reported What Happened: Not reported Type: Not reported Measure: Not reported Other: Not reported Date/Time: Not reported 88-92 Year: Agency: Not reported Incident Date: Not reported Not reported Admin Agency: Amount: Not reported

Direction Distance

EDR ID Number Elevation Site Database(s) **EPA ID Number**

(Continued) S100277054

Contained: Not reported Not reported Site Type: 21-AUG-92 E Date: Substance: Not reported Quantity Released: Not reported Not reported BBLS: Not reported Cups: CUFT: Not reported Gallons: Not reported Grams: Not reported Not reported Pounds: Not reported Liters: Ounces: Not reported Pints: Not reported Quarts: Not reported Sheen: Not reported Not reported Tons: Unknown: Not reported Evacuations: Not reported Number of Injuries: Not reported Number of Fatalities: Not reported Description: Not reported

K62 **ERNS** 2005619518

N/A

East **3322 VIA LIDO** 1/8-1/4 **NEWPORT BEACH, CA**

0.166 mi.

877 ft. Site 2 of 3 in cluster K

Relative: Click this hyperlink while viewing on your computer to access

Lower additional ERNS detail in the EDR Site Report.

Actual:

7 ft. K63

CHMIRS S108404690 East 3322 VIA LIDO N/A

1/8-1/4 **NEW PORT BEACH, CA**

0.166 mi.

Actual:

7 ft.

877 ft. Site 3 of 3 in cluster K

Relative:

CHMIRS: Lower

OES Incident Number: 05-4825 OES notification: 08/17/2005 OES Date: Not reported

OES Time: Not reported Incident Date: Not reported **Date Completed:** Not reported Property Use: Not reported Not reported Agency Id Number: Agency Incident Number: Not reported Time Notified: Not reported Time Completed: Not reported Not reported Surrounding Area:

Not reported Estimated Temperature: Property Management: Not reported Special Studies 1: Not reported Special Studies 2: Not reported Special Studies 3: Not reported Not reported Special Studies 4:

Direction Distance

EDR ID Number Elevation Site Database(s) **EPA ID Number**

(Continued) S108404690

Special Studies 5: Not reported Not reported Special Studies 6:

More Than Two Substances Involved?: Not reported Resp Agncy Personel # Of Decontaminated: Not reported Responding Agency Personel # Of Injuries: Not reported Responding Agency Personel # Of Fatalities: Not reported Others Number Of Decontaminated: Not reported Others Number Of Injuries: Not reported Others Number Of Fatalities: Not reported

Vehicle Make/year: Not reported Vehicle License Number: Not reported Not reported Vehicle State: Not reported Vehicle Id Number: CA/DOT/PUC/ICC Number: Not reported Company Name: Not reported Reporting Officer Name/ID: Not reported Not reported Report Date: Comments: Not reported Facility Telephone: Not reported Waterway Involved: Not reported Waterway: New Port Harbor Spill Site: Not reported Cleanup By: Unknown Containment: Not reported What Happened: Not reported Type: Not reported Measure: Not reported Other: Not reported Date/Time: Not reported 2005 Year:

Agency: Orange Co. S.O. Incident Date: 8/17/200512:00:00 AM

Admin Agency: Orange County Emergency Management Division

Amount: Not reported

Contained: No

Ship/Harbor/Port Site Type: Not reported E Date: Substance: Diesel Quantity Released: Not reported

BBLS: 0 Cups: 0 CUFT: 0 Gallons:

0.000000 0 Grams: 0 Pounds: 0 Liters: Ounces: 0 Pints: 0 Quarts: 0 0 Sheen: Tons: 0 Unknown: 0 Evacuations: 0 Number of Injuries: 0

Number of Fatalities:

Description: Caller states that there is an unknown sheen that covers 1.5 miles

long and 100 yard wide.

Direction Distance

Elevation Site Database(s) **EPA ID Number**

L64 **CHMIRS** S110978608 2700 NEWPORT BLVD, SLIP 10 SSE N/A

1/8-1/4

NEWPORT BEACH, CA 92663 0.169 mi.

891 ft. Site 1 of 2 in cluster L

Relative:

CHMIRS:

Higher Actual:

8 ft.

OES Incident Number: '10-1805 03/15/2010 OES notification: OES Date: Not reported **OES Time:** Not reported Incident Date: Not reported

Date Completed: Not reported Not reported Property Use: Agency Id Number: Not reported Agency Incident Number: Not reported Time Notified: Not reported Time Completed: Not reported Surrounding Area: Not reported **Estimated Temperature:** Not reported **Property Management:** Not reported Special Studies 1: Not reported Special Studies 2: Not reported Special Studies 3: Not reported Special Studies 4: Not reported Special Studies 5: Not reported Special Studies 6: Not reported

More Than Two Substances Involved?: Not reported Resp Agncy Personel # Of Decontaminated: Not reported Responding Agency Personel # Of Injuries: Not reported Responding Agency Personel # Of Fatalities: Not reported Others Number Of Decontaminated: Not reported Others Number Of Injuries: Not reported Others Number Of Fatalities: Not reported

Vehicle Make/year: Not reported Vehicle License Number: Not reported Not reported Vehicle State: Not reported Vehicle Id Number: CA/DOT/PUC/ICC Number: Not reported Company Name: Not reported Reporting Officer Name/ID: Not reported Report Date: Not reported Comments: Not reported Facility Telephone: Not reported Waterway Involved: Yes

Waterway: Newport Harbor Spill Site: Ship/Harbor/Port Cleanup By: Responsible Party Containment: Not reported What Happened: Not reported Type: Not reported Sheen Measure: Other: Not reported Date/Time: 1648 2010 Year:

Agency: Orange Co SO Dispatch

Incident Date: 3/15/2010

Newport Beach Fire Department Admin Agency:

Amount: Not reported

Direction Distance

EDR ID Number Elevation Site Database(s) **EPA ID Number**

(Continued) S110978608

Contained: Unknown Site Type: Newport Harbor E Date: Not reported Substance: Diesel/Sheen Quantity Released: Not reported BBLS: Not reported Not reported Cups: Not reported CUFT: Gallons: Not reported Grams: Not reported Pounds: Not reported Not reported Liters: Not reported Ounces: Pints: Not reported Quarts: Not reported Sheen: Not reported Not reported Tons: Unknown: Not reported Evacuations: Not reported Number of Injuries: Not reported Number of Fatalities: Not reported

Description: The source is an unattended docked boat at the incident location

address.

L65 **ERNS** 90161759 N/A

South **NEWPORT PIER** 1/8-1/4 **NEWPORT BEACH, CA**

0.189 mi.

997 ft. Site 2 of 2 in cluster L

Relative: Click this hyperlink while viewing on your computer to access

Higher additional ERNS detail in the EDR Site Report.

Actual:

10 ft. M66 LIDO PARK CONDOMINIUMS LUST S103444592

33.615718

ESE 601 LIDO PARK DR NEWPORT BEACH, CA 92663 1/8-1/4

Latitude:

0.193 mi.

Actual:

1021 ft. Site 1 of 6 in cluster M

LUST: Relative: Region: STATE Lower Global Id: T0605902220

7 ft. -117.92667 Longitude: Case Type: LUST Cleanup Site Status: Completed - Case Closed

12/03/1999 Status Date:

ORANGE COUNTY LOP Lead Agency:

Case Worker: JK

ORANGE COUNTY LOP Local Agency:

RB Case Number: 083003306T LOC Case Number: 98UT090 File Location: Local Agency

Potential Media Affect: Other Groundwater (uses other than drinking water)

Potential Contaminants of Concern: Diesel Site History: Not reported N/A

Direction Distance Elevation

Site Database(s) EPA ID Number

LIDO PARK CONDOMINIUMS (Continued)

S103444592

EDR ID Number

Click here to access the California GeoTracker records for this facility:

Contact:

Global Id: T0605902220

Contact Type: Local Agency Caseworker
Contact Name: DENAMARIE BAKER
Organization Name: ORANGE COUNTY LOP
Address: 1241 E. DYER ROAD, STE. 120

City: SANTA ANA
Email: dbaker@ochca.com
Phone Number: 7144336255

Global Id: T0605902220

Contact Type: Regional Board Caseworker Contact Name: CARL BERNHARDT

Organization Name: SANTA ANA RWQCB (REGION 8)
Address: 3737 MAIN STREET, SUITE 500

City: RIVERSIDE

Email: cbernhardt@waterboards.ca.gov

Phone Number: 9517824495

Status History:

Global Id: T0605902220

Status: Completed - Case Closed

Status Date: 12/03/1999

Global Id: T0605902220

Status: Open - Case Begin Date

Status Date: 11/09/1998

Regulatory Activities:

 Global Id:
 T0605902220

 Action Type:
 Other

 Date:
 01/01/1950

 Action:
 Leak Reported

 Global Id:
 T0605902220

 Action Type:
 Other

 Date:
 01/01/1950

 Action:
 Leak Discovery

ORANGE CO. LUST:

Region: ORANGE Facility Id: 98UT090

Current Status: Certification (Case Closed)

Released Substance: Diesel fuel oil and additives, Nos.1-D, 2-D, 2-4

Date Closed: 12/03/1999
Case Type: Other Ground Water
Record ID: RO0000874

LUST REG 8:

Region: 8 County: Orange

Regional Board: Santa Ana Region

Map ID MAP FINDINGS
Direction

Distance Elevation S

Site Database(s) EPA ID Number

LIDO PARK CONDOMINIUMS (Continued)

Facility Status: Case Closed Case Number: 083003306T Local Case Num: 98UT090

Case Type: Other ground water affected

Substance: Diesel Qty Leaked: 0

Abate Method: Not reported Cross Street: Not reported Enf Type: Not reported Funding: Not reported How Discovered: Tank Closure How Stopped: Close Tank Leak Cause: Unknown Leak Source: Unknown T0605902220 Global ID: How Stopped Date: 9/9/9999 Not reported Enter Date: Review Date: Not reported Prelim Assess: Not reported Discover Date: 11/9/1998 **Enforcement Date:** Not reported Close Date: 12/3/1999 Workplan: Not reported Pollution Char: Not reported Remed Plan: Not reported Remed Action: Not reported Monitoring: Not reported

Enter Date: Not reported **GW Qualifies:** Not reported Soil Qualifies: Not reported Not reported Operator: Not reported Facility Contact: Interim: Not reported Oversite Program: LUST 33.6155443 Latitude: Longitude: -117.9272933 MTBE Date: Not reported

MTBE Concentration: 0

Max MTBE GW:

Max MTBE Soil: Not reported

MTBE Fuel: 0

MTBE Tested: Not Required to be Tested.

Not reported

MTBE Class:

Staff: CAB Staff Initials: JK

Local Agency Lead Agency: Local Agency: 30000L Hydr Basin #: Not reported Beneficial: MUN Priority: Not reported Not reported Cleanup Fund Id: Work Suspended: Not reported Summary: Not reported

S103444592

Direction Distance

EDR ID Number Elevation Site Database(s) **EPA ID Number**

M67 **601 LIDO** UST U003641141

ESE 601 LIDO PARK DR N/A

NEWPORT BEACH, CA 92663 1/8-1/4 0.193 mi.

1021 ft. Site 2 of 6 in cluster M

UST: Relative:

Lower Facility ID: 19436

Latitude: 33.61528 Actual: Longitude: -117.92668

7 ft.

ORANGE CO. UST:

Facility ID: FA0024786

N68 ERNS 91239412

North 3928 COAST HWY N/A

1/8-1/4 **NEWPORT BEACH, CA**

0.201 mi.

1059 ft. Site 1 of 2 in cluster N

Relative: Click this hyperlink while viewing on your computer to access

Higher additional ERNS detail in the EDR Site Report.

Actual:

17 ft. N69 **UNOCAL #4898**

UST U003949183 North 3928 W COAST HWY # 4898 N/A

1/8-1/4 **NEWPORT BEACH, CA 92663**

0.202 mi.

1065 ft. Site 2 of 2 in cluster N

UST: Relative:

Facility ID: 2060 Higher Latitude: 33.62151

Actual: Longitude: -117.93176 18 ft.

M70 **ERNS** 92296151

CHANNEL NEWPORT 634 LIDO PARK DR ESE N/A

1/8-1/4 NEWPORT, CA 92663

0.212 mi.

1118 ft. Site 3 of 6 in cluster M

Relative: Click this hyperlink while viewing on your computer to access

Lower additional ERNS detail in the EDR Site Report.

Actual:

6 ft. M71 **DELANEYS** HIST CORTESE S102428705

ESE 634 LIDO PARK DR

1/8-1/4 **NEWPORT BEACH, CA 92663**

0.212 mi.

1118 ft. Site 4 of 6 in cluster M

CORTESE: Relative:

CORTESE Region: Lower

Facility County Code: 30

Actual: Reg By: **LTNKA** 6 ft. 083001822T Reg Id:

N/A

LUST

Direction Distance

Elevation Site Database(s) **EPA ID Number**

DELANEYS (Continued) S102428705

LUST:

STATE Region: Global Id: T0605901362 Latitude: 33.6153253 Longitude: -117.9272593 Case Type: LUST Cleanup Site Completed - Case Closed Status:

02/18/1993 Status Date:

Lead Agency: ORANGE COUNTY LOP

Case Worker: JK

ORANGE COUNTY LOP Local Agency:

RB Case Number: 083001822T LOC Case Number: 90UT225 File Location: Local Agency

Potential Media Affect: Other Groundwater (uses other than drinking water)

Potential Contaminants of Concern: Diesel Site History: Not reported

Click here to access the California GeoTracker records for this facility:

Contact:

Global Id: T0605901362

Contact Type: Local Agency Caseworker Contact Name: DENAMARIE BAKER ORANGE COUNTY LOP Organization Name: 1241 E. DYER ROAD, STE. 120 Address:

City: SANTA ANA Email: dbaker@ochca.com Phone Number: 7144336255

Global Id: T0605901362

Contact Type: Regional Board Caseworker Contact Name: NANCY OLSON-MARTIN

Organization Name: SANTA ANA RWQCB (REGION 8) 3737 MAIN STREET, SUITE 500 Address:

RIVERSIDE City:

Email: nolson-martin@waterboards.ca.gov

Phone Number: Not reported

Status History:

Global Id: T0605901362

Status: Completed - Case Closed

Status Date: 02/18/1993

T0605901362 Global Id:

Open - Case Begin Date Status:

Status Date: 09/06/1990

Regulatory Activities:

Global Id: T0605901362 Action Type: Other 01/01/1950 Date: Action: Leak Reported

Global Id: T0605901362 Other

Action Type:

Direction Distance

Elevation Site Database(s) EPA ID Number

DELANEYS (Continued) S102428705

Date: 01/01/1950
Action: Leak Discovery

ORANGE CO. LUST:

Region: ORANGE Facility Id: 90UT225

Current Status: Certification (Case Closed)

Released Substance: Diesel fuel oil and additives, Nos.1-D, 2-D, 2-4

Date Closed: 02/18/1993

Case Type: Other Ground Water

Record ID: RO0002362

LUST REG 8:

Region: 8 County: Orange

Regional Board: Santa Ana Region
Facility Status: Case Closed
Case Number: 083001822T
Local Case Num: 90UT225

Case Type: Other ground water affected

Substance: Diesel
Qty Leaked: 0
Abate Method: Not rep

Not reported Cross Street: Not reported Enf Type: Not reported Funding: Not reported Tank Closure How Discovered: How Stopped: Close Tank Unknown Leak Cause: Leak Source: Unknown Global ID: T0605901362 How Stopped Date: 9/9/9999 Not reported Enter Date: Review Date: Not reported Prelim Assess: Not reported Discover Date: 9/6/1990 Not reported **Enforcement Date:** 2/18/1993 Close Date: Workplan: Not reported Pollution Char: Not reported Remed Plan: Not reported Not reported Remed Action: Not reported Monitoring: Not reported Enter Date:

Operator: Not reported Facility Contact: Not reported Interim: Not reported Oversite Program: LUST 33.6153253 Latitude: Longitude: -117.9272593 MTBE Date: Not reported Not reported Max MTBE GW:

Not reported

Not reported

MTBE Concentration: 0

GW Qualifies:

Soil Qualifies:

Direction Distance

EDR ID Number Elevation Site Database(s) **EPA ID Number**

DELANEYS (Continued) S102428705

Max MTBE Soil: Not reported

MTBE Fuel:

MTBE Tested: Not Required to be Tested.

MTBE Class:

Staff: NOM Staff Initials: JK

Local Agency Lead Agency: Local Agency: 30000L Hydr Basin #: Not reported Beneficial: MAR Priority: Not reported Not reported Cleanup Fund Id: Work Suspended: Not reported Summary: Not reported

M72 **LEVON GUGASIAN** UST U003778860 **ESE** 634 LIDO PARK DR N/A

NEWPORT BEACH, CA 92663 1/8-1/4

0.212 mi.

1118 ft. Site 5 of 6 in cluster M

UST: Relative:

Facility ID: 11421 Lower

Latitude: 33.61492

Actual: Longitude: -117.92646

6 ft.

M73 CHMIRS S105651022 N/A

ESE 634 LIDO PARK DR. 1/8-1/4 **NEWPORT BEACH, CA 92625**

Special Studies 6:

0.212 mi.

1118 ft. Site 6 of 6 in cluster M

CHMIRS: Relative:

Lower

OES Incident Number: 97-1899 OES notification: 05/12/1997

Actual: 6 ft.

OES Date: Not reported **OES Time:** Not reported Incident Date: Not reported Date Completed: Not reported Property Use: Not reported Agency Id Number: Not reported Not reported Agency Incident Number: Time Notified: Not reported Time Completed: Not reported Surrounding Area: Not reported Estimated Temperature: Not reported Property Management: Not reported Special Studies 1: Not reported Special Studies 2: Not reported Not reported Special Studies 3: Special Studies 4: Not reported Special Studies 5: Not reported

More Than Two Substances Involved?: Not reported Resp Agncy Personel # Of Decontaminated: Not reported Responding Agency Personel # Of Injuries: Not reported

Not reported

Map ID MAP FINDINGS
Direction

Distance

Elevation Site Database(s) EPA ID Number

(Continued) S105651022

Responding Agency Personel # Of Fatalities: Not reported Others Number Of Decontaminated: Not reported Others Number Of Injuries: Not reported Others Number Of Fatalities: Not reported

Vehicle Make/year: Not reported Not reported Vehicle License Number: Not reported Vehicle State: Not reported Vehicle Id Number: CA/DOT/PUC/ICC Number: Not reported Company Name: Not reported Not reported Reporting Officer Name/ID: Not reported Report Date: Not reported Comments: Facility Telephone: Not reported Waterway Involved: Yes

Waterway: Newport Harbor Spill Site: Not reported Let evaporate Cleanup By: Containment: Not reported What Happened: Not reported Not reported Type: Measure: Not reported Other: Not reported Date/Time: Not reported 1997 Year: Agency: Harbor Patrol

Incident Date: 5/12/199712:00:00 AM

Admin Agency: Newport Beach Fire Department

Amount: Not reported

Contained: Yes

Site Type: Ship/Harbor/Port E Date: Not reported Substance: Diesel Quantity Released: Not reported

BBLS: 0 0 Cups: CUFT: 0 Gallons: .5 0 Grams: 0 Pounds: Liters: 0 Ounces: 0 Pints: 0 Quarts: 0 Sheen: 0 Tons: 0 Unknown: Evacuations: 0 Number of Injuries: 0 Number of Fatalities: 0

Description: Found by deputies patroling area, a sheen about 50 yds by 50 yds.

Will not be boomed, will let evaporate.

Map ID
Direction

MAP FINDINGS

Distance

Elevation Site Database(s) EPA ID Number

74 ERNS 98455537 West BALBOA BLVD & 37 TH ST N/A

West BALBOA BLVD & 37 TH ST 1/8-1/4 NEWPORT BEACH, CA

0.220 mi. 1163 ft.

Relative: Click this hyperlink while viewing on your computer to access

Higher additional ERNS detail in the EDR Site Report.

Actual:

10 ft.
075 CHMIRS \$104569413
NNE 3333 PACIFIC COAST HWY N/A

NNE 3333 PACIFIC COAST HWY 1/8-1/4 NEWPORT BEACH, CA 0.226 mi.

1195 ft. Site 1 of 9 in cluster O

Relative: CHMIRS:

 Higher
 OES Incident Number:
 02-6730

 OES notification:
 12/12/2002

 Actual:
 OES Date:
 Not reported

 11 ft.
 OES Time:
 Not reported

 Incident Date:
 Not reported

Special Studies 3:

Special Studies 4:

Special Studies 5:

Date Completed: Not reported Property Use: Not reported Agency Id Number: Not reported Agency Incident Number: Not reported Time Notified: Not reported Time Completed: Not reported Surrounding Area: Not reported **Estimated Temperature:** Not reported Property Management: Not reported Special Studies 1: Not reported Special Studies 2: Not reported

Special Studies 6: Not reported
More Than Two Substances Involved?: Not reported
Resp Agncy Personel # Of Decontaminated: Not reported
Responding Agency Personel # Of Injuries: Not reported
Responding Agency Personel # Of Fatalities: Not reported
Others Number Of Decontaminated: Not reported

Not reported

Not reported

Not reported

Not reported

Not reported

Others Number Of Injuries:
Others Number Of Fatalities:

Vehicle Make/year: Not reported Not reported Vehicle License Number: Not reported Vehicle State: Vehicle Id Number: Not reported CA/DOT/PUC/ICC Number: Not reported Company Name: Not reported Reporting Officer Name/ID: Not reported Report Date: Not reported Comments: Not reported Facility Telephone: Not reported

Waterway Involved:
Waterway:
Spill Site:
Cleanup By:
Containment:
What Happened:
Type:
No
No
Not reported
Not reported
Not reported
Not reported
Not reported
Not reported

Direction Distance

EDR ID Number Elevation Site Database(s) **EPA ID Number**

(Continued) S104569413

Measure: Not reported Not reported Other: Date/Time: Not reported 2002 Year: Agency: **NRC**

12/11/200212:00:00 AM Incident Date: Newport Beach Fire Department Admin Agency:

Amount: Not reported Contained: Yes Site Type: Waterways E Date: Not reported Substance: Soy Sauce Not reported Quantity Released:

BBLS: Cups: 0 CUFT: 0 Gallons: 55 Grams: 0 Pounds: 0 Liters: 0 0 Ounces: Pints: 0 Quarts: 0 Sheen: 0 Tons: 0 Unknown: 0 Evacuations: 0 Number of Injuries: 0 Number of Fatalities:

Per NRC;TWO SEALED 55 GALLON DRUMS WERE DISCOVERED IN THE PACIFIC Description:

OCEAN FROM AN UNKNOWN ORIGIN. ONE DRUM WAS MARKED "SOY SOUCE" AND THE

OTHER WAS UNMARKED. THERE HAS BEEN NO RELEASE OF ANY MATERIALS.

076 **CHMIRS** S109038580 NNE 3333 WEST COAST HWY N/A

1/8-1/4 0.226 mi.

Site 2 of 9 in cluster O 1195 ft.

NEWPORT BEACH, CA

Relative: Higher

Actual:

11 ft.

CHMIRS:

OES Incident Number: 07-7586 OES notification: 12/08/2007 OES Date: Not reported OES Time: Not reported Incident Date: Not reported **Date Completed:** Not reported

Not reported Property Use: Agency Id Number: Not reported Agency Incident Number: Not reported Time Notified: Not reported Time Completed: Not reported Not reported Surrounding Area: Estimated Temperature: Not reported Not reported Property Management: Special Studies 1: Not reported Not reported Special Studies 2: Special Studies 3: Not reported Special Studies 4: Not reported

Direction Distance

Elevation Site Database(s) EPA ID Number

(Continued) S109038580

Special Studies 5: Not reported Special Studies 6: Not reported

More Than Two Substances Involved?:
Resp Agncy Personel # Of Decontaminated:
Responding Agency Personel # Of Injuries:
Responding Agency Personel # Of Fatalities:
Others Number Of Decontaminated:
Others Number Of Injuries:
Others Number Of Fatalities:
Not reported

Vehicle Make/year: Not reported Vehicle License Number: Not reported Not reported Vehicle State: Vehicle Id Number: Not reported CA/DOT/PUC/ICC Number: Not reported Company Name: Not reported Reporting Officer Name/ID: Not reported Not reported Report Date: Comments: Not reported Facility Telephone: Not reported Waterway Involved: Not reported

Waterway: Newport Beach Harbor

Spill Site: Not reported Cleanup By: Harbor Patrol Containment: Not reported What Happened: Not reported Type: Not reported Measure: Not reported Other: Not reported Date/Time: Not reported 2007 Year:

Agency: Newport Beach FD Incident Date: 12/8/2007 12:00:00 AM

Admin Agency: Newport Beach Fire Department

Amount: Not reported Contained: Unknown

Site Type: Merchant/Business,Waterways

E Date: Not reported Substance: Paint Quantity Released: Not reported BBLS: 0

BBLS: Cups: 0 CUFT: 0 Gallons: 20-30 0 Grams: Pounds: 0 Liters: 0 Ounces: 0 Pints: 0 Quarts: 0 0 Sheen: Tons: 0 Unknown: 0 Evacuations: 0 Number of Injuries: 0 Number of Fatalities:

Description: Release of approximately 20-30 gallons of diluted acrylic paint into

storm drain that flows into Newport Harbor Bay.

Direction Distance

Distance Elevation Site EDR ID Number

EDR ID Number

EPA ID Number

O77 HARBOR CLUB MARINA HIST CORTESE \$103943579
NNE 3333 COAST HWY LUST N/A

1/8-1/4 NEWPORT BEACH, CA 92659

0.226 mi.

1195 ft. Site 3 of 9 in cluster O

Relative: CORTESE:

HigherRegion:CORTESEFacility County Code:30

Actual: Reg By: LTNKA
11 ft. Reg Id: 083001846T

LUST:

 Region:
 STATE

 Global Id:
 T0605901381

 Latitude:
 33.5958272

 Longitude:
 -117.8704576

 Case Type:
 LUST Cleanup Site

 Status:
 Completed - Case Closed

Status Date: 03/10/1997

Lead Agency: ORANGE COUNTY LOP

Case Worker: JK

Local Agency: ORANGE COUNTY LOP

RB Case Number: 083001846T LOC Case Number: 91UT099 File Location: Local Agency

Potential Media Affect: Other Groundwater (uses other than drinking water)

Potential Contaminants of Concern: Gasoline Site History: Not reported

Click here to access the California GeoTracker records for this facility:

Contact:

Global Id: T0605901381

Contact Type: Local Agency Caseworker
Contact Name: DENAMARIE BAKER
Organization Name: ORANGE COUNTY LOP
Address: 1241 E. DYER ROAD, STE. 120

City: SANTA ANA
Email: dbaker@ochca.com
Phone Number: 7144336255

Global Id: T0605901381

Contact Type: Regional Board Caseworker

Contact Name: CARL BERNHARDT

Organization Name: SANTA ANA RWQCB (REGION 8)
Address: 3737 MAIN STREET, SUITE 500

City: RIVERSIDE

Email: cbernhardt@waterboards.ca.gov

Phone Number: 9517824495

Status History:

Global Id: T0605901381

Status: Completed - Case Closed

Status Date: 03/10/1997

Global Id: T0605901381

Status: Open - Case Begin Date

Status Date: 08/12/1991

Direction Distance

Elevation Site Database(s) EPA ID Number

HARBOR CLUB MARINA (Continued)

S103943579

EDR ID Number

Regulatory Activities:

 Global Id:
 T0605901381

 Action Type:
 Other

 Date:
 01/01/1950

 Action:
 Leak Reported

 Global Id:
 T0605901381

 Action Type:
 Other

 Date:
 01/01/1950

 Action:
 Leak Discovery

 Global Id:
 T0605901381

 Action Type:
 REMEDIATION

 Date:
 01/01/1950

 Action:
 Excavation

 Global Id:
 T0605901381

 Action Type:
 REMEDIATION

 Date:
 01/01/1950

Action: Other (Use Description Field)

ORANGE CO. LUST:

Region: ORANGE Facility Id: 91UT099

Current Status: Certification (Case Closed)

Released Substance: Gasoline-Automotive (motor gasoline and additives), leaded & unleaded

Date Closed: 03/10/1997
Case Type: Other Ground Water

Record ID: RO0000910

LUST REG 8:

Region: 8 County: Orange

Regional Board: Santa Ana Region
Facility Status: Case Closed
Case Number: 083001846T
Local Case Num: 91UT099

Case Type: Other ground water affected

Not reported

Substance: Gasoline Qty Leaked: 0

Abate Method: Not reported Cross Street: Not reported Enf Type: Not reported Not reported Funding: How Discovered: Tank Closure How Stopped: Close Tank Leak Cause: Unknown Leak Source: Unknown Global ID: T0605901381 How Stopped Date: 9/9/9999 Enter Date: Not reported Not reported Review Date: Prelim Assess: Not reported Discover Date: 8/12/1991

Enforcement Date:

Direction Distance

EDR ID Number Elevation Site Database(s) **EPA ID Number**

HARBOR CLUB MARINA (Continued)

S103943579

Close Date: 3/10/1997 Workplan: Not reported Pollution Char: Not reported Remed Plan: Not reported Remed Action: Not reported Not reported Monitoring: Not reported Enter Date: GW Qualifies: Not reported Soil Qualifies: Not reported Operator: Not reported Facility Contact: Not reported Interim: Not reported Oversite Program: **LUST** Latitude: 33.6211301 -117.9280773 Longitude: MTBE Date: Not reported Max MTBE GW: Not reported MTBE Concentration:

Max MTBE Soil: Not reported

MTBE Fuel:

MTBE Tested: Site NOT Tested for MTBE.Includes Unknown and Not Analyzed.

MTBE Class:

CAB Staff: Staff Initials: JK

Local Agency Lead Agency: Local Agency: 30000L Hydr Basin #: Not reported Beneficial: MUN Priority: Not reported Cleanup Fund Id: Not reported Work Suspended: Not reported

Summary: Not reported

078 JERRYS MARINE FUEL SERVICE

NNE 3333 W COAST HWY

1/8-1/4 **NEWPORT BEACH, CA 92663**

0.226 mi.

Site 4 of 9 in cluster O 1195 ft.

Relative: Higher

Actual:

11 ft.

CA FID UST: Facility ID:

> Regulated By: **UTNKA** Regulated ID: Not reported Cortese Code: Not reported SIC Code: Not reported Facility Phone: 7146450368 Mail To: Not reported

350 S FIGUEROA ST Mailing Address: Mailing Address 2: Not reported

Mailing City, St, Zip: **NEWPORT BEACH 92663**

30002836

Contact: Not reported Contact Phone: Not reported **DUNs Number:** Not reported NPDES Number: Not reported EPA ID: Not reported Comments: Not reported Status: Active

CA FID UST

S101619671

N/A

Direction Distance

Distance Elevation Site EDR ID Number

Database(s) EPA ID Number

O79 JERRYS MARINE FUEL SERVICE HIST UST U001577470
NNE 3333 W COAST HWY N/A

1/8-1/4 NEWPORT BEACH, CA 92663

0.226 mi.

1195 ft. Site 5 of 9 in cluster O

Relative: Higher

Actual:

11 ft.

HIST UST:

Region: STATE
Facility ID: 00000003438
Facility Type: Gas Station
Other Type: Not reported

Total Tanks: 0006

Contact Name: GERALD A MUNDSON

Telephone: 7145487065

Owner Name: NEWPORT ARCHO MARINA
Owner Address: 3333 W COAST HWY

Owner City, St, Zip: NEWPORT BEACH, CA 92663

Tank Num: 001 Container Num: 1

Year Installed: Not reported
Tank Capacity: 00010000
Tank Used for: PRODUCT
Type of Fuel: PREMIUM
Tank Construction: Not reported

Leak Detection: Visual, Stock Inventor

Tank Num: 002 Container Num: 2

Year Installed: Not reported
Tank Capacity: 00010000
Tank Used for: PRODUCT
Type of Fuel: PREMIUM
Tank Construction: Not reported

Leak Detection: Visual, Stock Inventor

Tank Num: 003 Container Num: 3

Year Installed: Not reported
Tank Capacity: 00010000
Tank Used for: PRODUCT
Type of Fuel: DIESEL
Tank Construction: Not reported

Leak Detection: Visual, Stock Inventor

Tank Num: 004 Container Num: 4

Year Installed: Not reported
Tank Capacity: 00006000
Tank Used for: PRODUCT
Type of Fuel: DIESEL
Tank Construction: Not reported

Leak Detection: Visual, Stock Inventor

Tank Num: 005 Container Num: 6

Year Installed: Not reported Tank Capacity: 00000550 Tank Used for: WASTE

Direction Distance

EDR ID Number Elevation Site Database(s) **EPA ID Number**

JERRYS MARINE FUEL SERVICE (Continued)

U001577470

U003804749

N/A

UST

SWEEPS UST

Type of Fuel: WASTE OIL Tank Construction: Not reported Leak Detection: Visual

Tank Num: 006 Container Num: 5

Year Installed: Not reported 00006000 Tank Capacity: Tank Used for: WASTE Type of Fuel: DIESEL Tank Construction: Not reported Leak Detection: Visual

080 **JERRYS MARINE FUEL SERVICE**

NNE 3333 W COAST HWY

1/8-1/4 **NEWPORT BEACH, CA 92663**

0.226 mi.

1195 ft. Site 6 of 9 in cluster O

UST: Relative:

Higher

Facility ID: 1640 Latitude: 33.62117

Actual: Longitude: -117.92678

11 ft.

SWEEPS UST:

Status: Active Comp Number: 1640 Number:

Board Of Equalization: Not reported Referral Date: 09-30-92 Action Date: 02-26-92 Created Date: 02-29-88 Tank Status:

Owner Tank Id: Not reported

Swrcb Tank Id: 30-000-001640-000001

Actv Date: Not reported

Capacity: 550

PETROLEUM Tank Use:

Stg: Ρ

Content: Not reported

Number Of Tanks:

Active Status: 1640 Comp Number: Number:

Board Of Equalization: Not reported 09-30-92 Referral Date: Action Date: 02-26-92 02-29-88 Created Date: Tank Status:

Owner Tank Id: Not reported

Swrcb Tank Id: 30-000-001640-000002

Actv Date: Not reported 10000 Capacity: Tank Use: M.V. FUEL

Stg: LEADED Content:

Direction Distance

Database(s) Elevation Site **EPA ID Number**

JERRYS MARINE FUEL SERVICE (Continued)

U003804749

EDR ID Number

Number Of Tanks: Not reported

Status: Active Comp Number: 1640 Number:

Board Of Equalization: Not reported 09-30-92 Referral Date: 02-26-92 Action Date: Created Date: 02-29-88 Tank Status:

Owner Tank Id: Not reported

30-000-001640-000003 Swrcb Tank Id:

Actv Date: Not reported Capacity: 10000 Tank Use: M.V. FUEL Stg: Content: DIESEL Number Of Tanks: Not reported

Active Status: Comp Number: 1640

Number: 9

Board Of Equalization: Not reported Referral Date: 09-30-92 02-26-92 Action Date: Created Date: 02-29-88 Tank Status:

Owner Tank Id: Not reported

30-000-001640-000004 Swrcb Tank Id:

Actv Date: Not reported 6000 Capacity: Tank Use: M.V. FUEL Stg: Content: DIESEL Number Of Tanks: Not reported

Status: Active Comp Number: 1640 Number: 9

Board Of Equalization: Not reported 09-30-92 Referral Date: Action Date: 02-26-92 Created Date: 02-29-88 Tank Status:

Owner Tank Id: Not reported

30-000-001640-000005 Swrcb Tank Id:

Actv Date: Not reported 10000 Capacity: Tank Use: M.V. FUEL Stg: LEADED Content:

Number Of Tanks: Not reported

Status: Active Comp Number: 1640 Number:

Board Of Equalization: Not reported

Direction Distance

EDR ID Number Elevation Site Database(s) **EPA ID Number**

JERRYS MARINE FUEL SERVICE (Continued)

U003804749

Referral Date: 09-30-92 02-26-92 Action Date: Created Date: 02-29-88 Tank Status: Α

Owner Tank Id: Not reported

30-000-001640-000006 Swrcb Tank Id:

Actv Date: Not reported Capacity: 6000 Tank Use: M.V. FUEL Stg: DIESEL Content: Number Of Tanks: Not reported

P81 CHMIRS S105630175 N/A

NNE 230 NEWPORT BLVD **NEWPORT BEACH, CA** 1/8-1/4

0.227 mi.

Site 1 of 2 in cluster P 1199 ft.

CHMIRS: Relative:

Higher

OES Incident Number: 60387 OES notification:

Not reported Actual: 9/15/1993 OES Date: 30 ft. **OES Time:** 09:20:03 PM Incident Date: Not reported

Special Studies 6:

Not reported Date Completed: Property Use: Not reported Agency Id Number: Not reported Agency Incident Number: Not reported Time Notified: Not reported Time Completed: Not reported Surrounding Area: Not reported Not reported **Estimated Temperature:** Not reported Property Management: Special Studies 1: Not reported Special Studies 2: Not reported Special Studies 3: Not reported Not reported Special Studies 4: Special Studies 5: Not reported

More Than Two Substances Involved?: Not reported Resp Agncy Personel # Of Decontaminated: Not reported Not reported Responding Agency Personel # Of Injuries: Responding Agency Personel # Of Fatalities: Not reported Others Number Of Decontaminated: Not reported Others Number Of Injuries: Not reported Others Number Of Fatalities: Not reported

Not reported

Not reported Vehicle Make/year: Vehicle License Number: Not reported Vehicle State: Not reported Vehicle Id Number: Not reported Not reported CA/DOT/PUC/ICC Number: Not reported Company Name: Reporting Officer Name/ID: Not reported Report Date: Not reported Comments: Not reported Facility Telephone: Not reported Waterway Involved: NO

Direction Distance

EDR ID Number Elevation Site Database(s) **EPA ID Number**

(Continued) S105630175

Waterway: storm drain Not reported Spill Site:

Cleanup By: undetermined at time of report

Containment: Not reported What Happened: Not reported **CHEMICAL** Type: Not reported Measure: Other: Not reported Date/Time: Not reported Year: 1993 Agency: mso lb 9/15/93 1800 Incident Date: Admin Agency: Not reported Amount: under 1 gallon

Contained: YES Site Type: RD

E Date: Not reported water based paint Substance: Quantity Released: Not reported Not reported BBLS: Cups: Not reported CUFT: Not reported Gallons: Not reported Grams: Not reported Not reported Pounds: Liters: Not reported Ounces: Not reported Pints: Not reported Quarts: Not reported Not reported Sheen: Not reported Tons: Unknown: Not reported

Evacuations: NO Number of Injuries: NO NO Number of Fatalities:

Description: illegally dumped on street adjacent to above address

P82 ERNS 93342482

230 NEWPORT BLVD NNE

1/8-1/4 **NEWPORT BEACH, CA 92660**

0.227 mi.

1199 ft. Site 2 of 2 in cluster P

Relative: Click this hyperlink while viewing on your computer to access

Higher additional ERNS detail in the EDR Site Report.

30 ft. 083 **UNITED OIL #32**

UST U003942585 NNE 3400 W COAST HWY N/A

1/8-1/4 **NEWPORT BEACH, CA 92663**

0.228 mi.

Actual:

1204 ft. Site 7 of 9 in cluster O

UST: Relative:

Facility ID: 4097 Higher Latitude: 33.62135

Actual: -117.92752 Longitude: 12 ft.

N/A

Direction Distance

Elevation Site Database(s) **EPA ID Number**

O84 CHMIRS S100221130 N/A

NNE 3300 W. COAST HWY 1/8-1/4 **NEWPORT BEACH, CA**

0.244 mi.

1290 ft. Site 8 of 9 in cluster O

Relative:

CHMIRS:

Higher

OES Incident Number: 9099110 Not reported OES notification: OES Date: Not reported **OES Time:** Not reported

Actual: 11 ft.

Incident Date: 06-APR-90 06-APR-90 **Date Completed:** Property Use: 500 30055 Agency Id Number: Agency Incident Number: 90-006319 Time Notified: 1748 Time Completed: 2052 Surrounding Area: 500 **Estimated Temperature:** Not reported

Property Management: Not reported Not reported Special Studies 1: Special Studies 2: Not reported Special Studies 3: Not reported Special Studies 4: Not reported Special Studies 5: Not reported Special Studies 6: Not reported More Than Two Substances Involved?: Ν Resp Agncy Personel # Of Decontaminated: Responding Agency Personel # Of Injuries: Responding Agency Personel # Of Fatalities: 0 Others Number Of Decontaminated: 0 Others Number Of Injuries: 0 Others Number Of Fatalities: 0 Vehicle Make/year: Not reported Vehicle License Number: Not reported Not reported Vehicle State: Not reported Vehicle Id Number:

B/C A. WAGNER Reporting Officer Name/ID: Report Date: 11-MAY-90

Not reported

Not reported

CA/DOT/PUC/ICC Number:

Company Name:

Comments: Facility Telephone: 714 644-3103 Waterway Involved: Not reported Waterway: Not reported Not reported Spill Site: Cleanup By: Not reported Containment: Not reported What Happened: Not reported Type: Not reported Measure: Not reported Other: Not reported Date/Time: Not reported 88-92 Year: Agency: Not reported Incident Date: Not reported Not reported Admin Agency: Amount: Not reported

Direction Distance

Elevation Site Database(s) **EPA ID Number**

(Continued) S100221130

Contained: Not reported Not reported Site Type: E Date: 08-MAY-91 Substance: Not reported Quantity Released: Not reported BBLS: Not reported Not reported Cups: CUFT: Not reported Gallons: Not reported Grams: Not reported Not reported Pounds: Not reported Liters: Not reported Ounces: Pints: Not reported Not reported Quarts: Sheen: Not reported Not reported Tons: Not reported Unknown: Evacuations: Not reported Number of Injuries: Not reported Number of Fatalities: Not reported Description: Not reported

HIST UST 1000163907 **BALBOA BOAT YARD, INC.** 85

2414 NEWPORT BLVD SSE 1/8-1/4 0.245 mi.

NEWPORT BEACH, CA 92663

1295 ft.

HIST UST: Relative:

Higher Region: STATE

Facility ID: 00000045458 Actual: Facility Type: Not reported 9 ft. Other Type: **BOAT YARD**

Total Tanks: 0001

> Contact Name: PAUL A. MICHALCZYK

Telephone: 7146736834

Owner Name: BALBOA BOAT YARD, INC. 2414 NEWPORT BLVD. Owner Address: Owner City,St,Zip: NEWPORT BEACH, CA 92663

Tank Num: 001 Container Num: 001 Year Installed: 1964 Tank Capacity: 00000000 Tank Used for: WASTE WASTE OIL Type of Fuel: Tank Construction: Not reported Leak Detection: None

N/A

Direction Distance

Elevation Site Database(s) **EPA ID Number**

O86 CHMIRS S109038583 3335 WEST PACIFIC COAST HIGHWAY N/A

NNE 1/8-1/4 **NEWPORT BEACH, CA**

0.246 mi.

1300 ft. Site 9 of 9 in cluster O

CHMIRS: Relative:

OES Incident Number: Higher

07-2562 OES notification: 04/27/2007 Actual: OES Date: Not reported 11 ft. **OES Time:** Not reported

Incident Date: Not reported Not reported **Date Completed:** Not reported Property Use: Agency Id Number: Not reported Agency Incident Number: Not reported Time Notified: Not reported Time Completed: Not reported Surrounding Area: Not reported **Estimated Temperature:** Not reported **Property Management:** Not reported Special Studies 1: Not reported Special Studies 2: Not reported Special Studies 3: Not reported Special Studies 4: Not reported Special Studies 5: Not reported Special Studies 6: Not reported

More Than Two Substances Involved?: Not reported Resp Agncy Personel # Of Decontaminated: Not reported Responding Agency Personel # Of Injuries: Not reported Responding Agency Personel # Of Fatalities: Not reported Others Number Of Decontaminated: Not reported Others Number Of Injuries: Not reported Others Number Of Fatalities: Not reported

Vehicle Make/year: Not reported Vehicle License Number: Not reported Not reported Vehicle State: Not reported Vehicle Id Number: CA/DOT/PUC/ICC Number: Not reported Company Name: Not reported Reporting Officer Name/ID: Not reported Report Date: Not reported Comments: Not reported Facility Telephone: Not reported Waterway Involved: Not reported

Waterway: Newport Beach harbor

Not reported Spill Site: Cleanup By: Unknown Containment: Not reported What Happened: Not reported Type: Not reported Measure: Not reported Other: Not reported Date/Time: Not reported 2007 Year:

Agency: Orange Co Sheriff, Harbor Patrol

Incident Date: 4/27/2007 12:00:00 AM

Newport Beach Fire Department Admin Agency:

Amount: Not reported

Map ID MAP FINDINGS Direction

Distance
Elevation Site

EDR ID Number
Database(s) EPA ID Number

(Continued) \$109038583

Contained: Unknown
Site Type: Ship/Harbor/Port
E Date: Not reported
Substance: Unknown
Quantity Released: Not reported

BBLS: 0
Cups: 0
CUFT: 0

Gallons: 0.000000

Grams: 0 Pounds: Liters: 0 Ounces: 0 Pints: 0 Quarts: 0 Sheen: 0 0 Tons: Unknown: 0 Evacuations: 0 Number of Injuries: 0 Number of Fatalities: 0

Description: RP advised a boater reported white substance was coming out from a

storm drain into the water.

Page OR-1	
TC3765005.1s	

003878042 SOUTH BASIN OIL CO WELL #1 204 & 206 43RD ST
3105025221 GW CLEANUP-N.B.,PCH & BAL J001577472 SCHAEFER RANCH

ORPHAN SUMMARY

Count: 4 records

To maintain currency of the following federal and state databases, EDR contacts the appropriate governmental agency on a monthly or quarterly basis, as required.

Number of Days to Update: Provides confirmation that EDR is reporting records that have been updated within 90 days from the date the government agency made the information available to the public.

STANDARD ENVIRONMENTAL RECORDS

Federal NPL site list

NPL: National Priority List

National Priorities List (Superfund). The NPL is a subset of CERCLIS and identifies over 1,200 sites for priority cleanup under the Superfund Program. NPL sites may encompass relatively large areas. As such, EDR provides polygon coverage for over 1,000 NPL site boundaries produced by EPA's Environmental Photographic Interpretation Center (EPIC) and regional EPA offices.

Date of Government Version: 04/26/2013 Source: EPA
Date Data Arrived at EDR: 05/09/2013 Telephone: N/A

Number of Days to Update: 62 Next Scheduled EDR Contact: 01/20/2014
Data Release Frequency: Quarterly

NPL Site Boundaries

Sources

EPA's Environmental Photographic Interpretation Center (EPIC)

Telephone: 202-564-7333

EPA Region 1 EPA Region 6

Telephone 617-918-1143 Telephone: 214-655-6659

EPA Region 3 EPA Region 7

Telephone 215-814-5418 Telephone: 913-551-7247

EPA Region 4 EPA Region 8

Telephone 404-562-8033 Telephone: 303-312-6774

EPA Region 5 EPA Region 9

Telephone 312-886-6686 Telephone: 415-947-4246

EPA Region 10

Telephone 206-553-8665

Proposed NPL: Proposed National Priority List Sites

A site that has been proposed for listing on the National Priorities List through the issuance of a proposed rule in the Federal Register. EPA then accepts public comments on the site, responds to the comments, and places on the NPL those sites that continue to meet the requirements for listing.

Date of Government Version: 04/26/2013 Source: EPA
Date Data Arrived at EDR: 05/09/2013 Telephone: N/A

Number of Days to Update: 62 Next Scheduled EDR Contact: 01/20/2014
Data Release Frequency: Quarterly

Federal Delisted NPL site list

DELISTED NPL: National Priority List Deletions

The National Oil and Hazardous Substances Pollution Contingency Plan (NCP) establishes the criteria that the EPA uses to delete sites from the NPL. In accordance with 40 CFR 300.425.(e), sites may be deleted from the NPL where no further response is appropriate.

Date of Government Version: 04/26/2013 Date Data Arrived at EDR: 05/09/2013 Date Made Active in Reports: 07/10/2013

Number of Days to Update: 62

Source: EPA Telephone: N/A

Last EDR Contact: 10/11/2013

Next Scheduled EDR Contact: 01/20/2014 Data Release Frequency: Quarterly

Federal CERCLIS list

CERCLIS: Comprehensive Environmental Response, Compensation, and Liability Information System

CERCLIS contains data on potentially hazardous waste sites that have been reported to the USEPA by states, municipalities, private companies and private persons, pursuant to Section 103 of the Comprehensive Environmental Response, Compensation, and Liability Act (CERCLA). CERCLIS contains sites which are either proposed to or on the National Priorities List (NPL) and sites which are in the screening and assessment phase for possible inclusion on the NPL.

Date of Government Version: 04/26/2013 Date Data Arrived at EDR: 05/29/2013 Date Made Active in Reports: 08/09/2013

Number of Days to Update: 72

Source: EPA Telephone: 703-412-9810 Last EDR Contact: 10/18/2013

Next Scheduled EDR Contact: 12/09/2013 Data Release Frequency: Quarterly

Federal CERCLIS NFRAP site List

CERCLIS-NFRAP: CERCLIS No Further Remedial Action Planned

Archived sites are sites that have been removed and archived from the inventory of CERCLIS sites. Archived status indicates that, to the best of EPA's knowledge, assessment at a site has been completed and that EPA has determined no further steps will be taken to list this site on the National Priorities List (NPL), unless information indicates this decision was not appropriate or other considerations require a recommendation for listing at a later time. This decision does not necessarily mean that there is no hazard associated with a given site; it only means that, based upon available information, the location is not judged to be a potential NPL site.

Date of Government Version: 04/26/2013 Date Data Arrived at EDR: 05/29/2013 Date Made Active in Reports: 08/09/2013

Number of Days to Update: 72

Source: EPA

Telephone: 703-412-9810 Last EDR Contact: 10/18/2013

Next Scheduled EDR Contact: 12/09/2013
Data Release Frequency: Quarterly

Federal RCRA CORRACTS facilities list

CORRACTS: Corrective Action Report

CORRACTS identifies hazardous waste handlers with RCRA corrective action activity.

Date of Government Version: 07/11/2013 Date Data Arrived at EDR: 08/08/2013 Date Made Active in Reports: 09/13/2013

Number of Days to Update: 36

Source: EPA

Telephone: 800-424-9346 Last EDR Contact: 10/02/2013

Next Scheduled EDR Contact: 01/13/2014
Data Release Frequency: Quarterly

Federal RCRA non-CORRACTS TSD facilities list

RCRA-TSDF: RCRA - Treatment, Storage and Disposal

RCRAInfo is EPA's comprehensive information system, providing access to data supporting the Resource Conservation and Recovery Act (RCRA) of 1976 and the Hazardous and Solid Waste Amendments (HSWA) of 1984. The database includes selective information on sites which generate, transport, store, treat and/or dispose of hazardous waste as defined by the Resource Conservation and Recovery Act (RCRA). Transporters are individuals or entities that move hazardous waste from the generator offsite to a facility that can recycle, treat, store, or dispose of the waste. TSDFs treat, store, or dispose of the waste.

Date of Government Version: 07/11/2013 Date Data Arrived at EDR: 08/08/2013 Date Made Active in Reports: 09/13/2013

Number of Days to Update: 36

Source: Environmental Protection Agency

Telephone: (415) 495-8895 Last EDR Contact: 10/02/2013

Next Scheduled EDR Contact: 01/13/2014 Data Release Frequency: Quarterly

Federal RCRA generators list

RCRA-LQG: RCRA - Large Quantity Generators

RCRAInfo is EPA's comprehensive information system, providing access to data supporting the Resource Conservation and Recovery Act (RCRA) of 1976 and the Hazardous and Solid Waste Amendments (HSWA) of 1984. The database includes selective information on sites which generate, transport, store, treat and/or dispose of hazardous waste as defined by the Resource Conservation and Recovery Act (RCRA). Large quantity generators (LQGs) generate over 1,000 kilograms (kg) of hazardous waste, or over 1 kg of acutely hazardous waste per month.

Date of Government Version: 07/11/2013 Date Data Arrived at EDR: 08/08/2013 Date Made Active in Reports: 09/13/2013

Number of Days to Update: 36

Source: Environmental Protection Agency

Telephone: (415) 495-8895 Last EDR Contact: 10/02/2013

Next Scheduled EDR Contact: 01/13/2014 Data Release Frequency: Quarterly

RCRA-SQG: RCRA - Small Quantity Generators

RCRAInfo is EPA's comprehensive information system, providing access to data supporting the Resource Conservation and Recovery Act (RCRA) of 1976 and the Hazardous and Solid Waste Amendments (HSWA) of 1984. The database includes selective information on sites which generate, transport, store, treat and/or dispose of hazardous waste as defined by the Resource Conservation and Recovery Act (RCRA). Small quantity generators (SQGs) generate between 100 kg and 1,000 kg of hazardous waste per month.

Date of Government Version: 07/11/2013 Date Data Arrived at EDR: 08/08/2013 Date Made Active in Reports: 09/13/2013

Number of Days to Update: 36

Source: Environmental Protection Agency

Telephone: (415) 495-8895 Last EDR Contact: 10/02/2013

Next Scheduled EDR Contact: 01/13/2014 Data Release Frequency: Quarterly

Federal institutional controls / engineering controls registries

US ENG CONTROLS: Engineering Controls Sites List

A listing of sites with engineering controls in place. Engineering controls include various forms of caps, building foundations, liners, and treatment methods to create pathway elimination for regulated substances to enter environmental media or effect human health.

Date of Government Version: 06/17/2013 Date Data Arrived at EDR: 06/21/2013 Date Made Active in Reports: 10/03/2013

Number of Days to Update: 104

Source: Environmental Protection Agency

Telephone: 703-603-0695 Last EDR Contact: 09/10/2013

Next Scheduled EDR Contact: 12/23/2013 Data Release Frequency: Varies

US INST CONTROL: Sites with Institutional Controls

A listing of sites with institutional controls in place. Institutional controls include administrative measures, such as groundwater use restrictions, construction restrictions, property use restrictions, and post remediation care requirements intended to prevent exposure to contaminants remaining on site. Deed restrictions are generally required as part of the institutional controls.

Date of Government Version: 06/17/2013 Date Data Arrived at EDR: 06/21/2013 Date Made Active in Reports: 10/03/2013

Number of Days to Update: 104

Source: Environmental Protection Agency

Telephone: 703-603-0695 Last EDR Contact: 09/10/2013

Next Scheduled EDR Contact: 12/23/2013 Data Release Frequency: Varies

Federal ERNS list

ERNS: Emergency Response Notification System

Emergency Response Notification System. ERNS records and stores information on reported releases of oil and hazardous substances.

Date of Government Version: 12/31/2012 Date Data Arrived at EDR: 01/17/2013 Date Made Active in Reports: 02/15/2013

Number of Days to Update: 29

Source: National Response Center, United States Coast Guard

Telephone: 202-267-2180 Last EDR Contact: 10/01/2013

Next Scheduled EDR Contact: 01/13/2014 Data Release Frequency: Annually

State- and tribal - equivalent NPL

RESPONSE: State Response Sites

Identifies confirmed release sites where DTSC is involved in remediation, either in a lead or oversight capacity.

These confirmed release sites are generally high-priority and high potential risk.

Date of Government Version: 09/05/2013 Date Data Arrived at EDR: 09/05/2013 Date Made Active in Reports: 10/10/2013

Number of Days to Update: 35

Source: Department of Toxic Substances Control

Telephone: 916-323-3400 Last EDR Contact: 09/05/2013

Next Scheduled EDR Contact: 11/18/2013 Data Release Frequency: Quarterly

State- and tribal - equivalent CERCLIS

ENVIROSTOR: EnviroStor Database

The Department of Toxic Substances Control's (DTSC's) Site Mitigation and Brownfields Reuse Program's (SMBRP's) EnviroStor database identifes sites that have known contamination or sites for which there may be reasons to investigate further. The database includes the following site types: Federal Superfund sites (National Priorities List (NPL)); State Response, including Military Facilities and State Superfund; Voluntary Cleanup; and School sites. EnviroStor provides similar information to the information that was available in CalSites, and provides additional site information, including, but not limited to, identification of formerly-contaminated properties that have been released for reuse, properties where environmental deed restrictions have been recorded to prevent inappropriate land uses, and risk characterization information that is used to assess potential impacts to public health and the environment at contaminated sites.

Date of Government Version: 09/05/2013 Date Data Arrived at EDR: 09/05/2013 Date Made Active in Reports: 10/10/2013

Number of Days to Update: 35

Source: Department of Toxic Substances Control

Telephone: 916-323-3400 Last EDR Contact: 09/05/2013

Next Scheduled EDR Contact: 11/18/2013 Data Release Frequency: Quarterly

State and tribal landfill and/or solid waste disposal site lists

SWF/LF (SWIS): Solid Waste Information System

Active, Closed and Inactive Landfills. SWF/LF records typically contain an inventory of solid waste disposal facilities or landfills. These may be active or inactive facilities or open dumps that failed to meet RCRA Section 4004 criteria for solid waste landfills or disposal sites.

Date of Government Version: 08/19/2013 Date Data Arrived at EDR: 08/19/2013 Date Made Active in Reports: 10/08/2013

Number of Days to Update: 50

Source: Department of Resources Recycling and Recovery

Telephone: 916-341-6320 Last EDR Contact: 08/19/2013

Next Scheduled EDR Contact: 12/02/2013 Data Release Frequency: Quarterly

State and tribal leaking storage tank lists

LUST REG 8: Leaking Underground Storage Tanks

California Regional Water Quality Control Board Santa Ana Region (8). For more current information, please refer to the State Water Resources Control Board's LUST database.

Date of Government Version: 02/14/2005 Date Data Arrived at EDR: 02/15/2005 Date Made Active in Reports: 03/28/2005 Number of Days to Update: 41 Source: California Regional Water Quality Control Board Santa Ana Region (8)

Telephone: 909-782-4496 Last EDR Contact: 08/15/2011

Next Scheduled EDR Contact: 11/28/2011 Data Release Frequency: Varies

LUST REG 7: Leaking Underground Storage Tank Case Listing

Leaking Underground Storage Tank locations. Imperial, Riverside, San Diego, Santa Barbara counties.

Date of Government Version: 02/26/2004 Date Data Arrived at EDR: 02/26/2004 Date Made Active in Reports: 03/24/2004

Number of Days to Update: 27

Source: California Regional Water Quality Control Board Colorado River Basin Region (7)

Telephone: 760-776-8943 Last EDR Contact: 08/01/2011

Next Scheduled EDR Contact: 11/14/2011 Data Release Frequency: No Update Planned

LUST REG 6V: Leaking Underground Storage Tank Case Listing

Leaking Underground Storage Tank locations. Inyo, Kern, Los Angeles, Mono, San Bernardino counties.

Date of Government Version: 06/07/2005 Date Data Arrived at EDR: 06/07/2005 Date Made Active in Reports: 06/29/2005

Number of Days to Update: 22

Source: California Regional Water Quality Control Board Victorville Branch Office (6)

Telephone: 760-241-7365 Last EDR Contact: 09/12/2011

Next Scheduled EDR Contact: 12/26/2011 Data Release Frequency: No Update Planned

LUST REG 6L: Leaking Underground Storage Tank Case Listing

For more current information, please refer to the State Water Resources Control Board's LUST database.

Date of Government Version: 09/09/2003 Date Data Arrived at EDR: 09/10/2003 Date Made Active in Reports: 10/07/2003

Number of Days to Update: 27

Source: California Regional Water Quality Control Board Lahontan Region (6)

Telephone: 530-542-5572 Last EDR Contact: 09/12/2011

Next Scheduled EDR Contact: 12/26/2011 Data Release Frequency: No Update Planned

LUST REG 5: Leaking Underground Storage Tank Database

Leaking Underground Storage Tank locations. Alameda, Alpine, Amador, Butte, Colusa, Contra Costa, Calveras, El Dorado, Fresno, Glenn, Kern, Kings, Lake, Lassen, Madera, Mariposa, Merced, Modoc, Napa, Nevada, Placer, Plumas, Sacramento, San Joaquin, Shasta, Solano, Stanislaus, Sutter, Tehama, Tulare, Tuolumne, Yolo, Yuba counties.

Date of Government Version: 07/01/2008 Date Data Arrived at EDR: 07/22/2008 Date Made Active in Reports: 07/31/2008

Number of Days to Update: 9

Source: California Regional Water Quality Control Board Central Valley Region (5)

Telephone: 916-464-4834 Last EDR Contact: 07/01/2011

Next Scheduled EDR Contact: 10/17/2011 Data Release Frequency: No Update Planned

LUST REG 4: Underground Storage Tank Leak List

Los Angeles, Ventura counties. For more current information, please refer to the State Water Resources Control Board's LUST database.

Date of Government Version: 09/07/2004 Date Data Arrived at EDR: 09/07/2004 Date Made Active in Reports: 10/12/2004

Number of Days to Update: 35

Source: California Regional Water Quality Control Board Los Angeles Region (4)

Telephone: 213-576-6710 Last EDR Contact: 09/06/2011

Next Scheduled EDR Contact: 12/19/2011 Data Release Frequency: No Update Planned

LUST REG 3: Leaking Underground Storage Tank Database

Leaking Underground Storage Tank locations. Monterey, San Benito, San Luis Obispo, Santa Barbara, Santa Cruz counties.

Date of Government Version: 05/19/2003 Date Data Arrived at EDR: 05/19/2003 Date Made Active in Reports: 06/02/2003

Number of Days to Update: 14

Source: California Regional Water Quality Control Board Central Coast Region (3)

Telephone: 805-542-4786 Last EDR Contact: 07/18/2011

Next Scheduled EDR Contact: 10/31/2011
Data Release Frequency: No Update Planned

LUST REG 2: Fuel Leak List

Leaking Underground Storage Tank locations. Alameda, Contra Costa, Marin, Napa, San Francisco, San Mateo, Santa Clara, Solano, Sonoma counties.

Date of Government Version: 09/30/2004 Date Data Arrived at EDR: 10/20/2004 Date Made Active in Reports: 11/19/2004

Number of Days to Update: 30

Source: California Regional Water Quality Control Board San Francisco Bay Region (2)

Telephone: 510-622-2433 Last EDR Contact: 09/19/2011

Next Scheduled EDR Contact: 01/02/2012 Data Release Frequency: Quarterly

LUST REG 1: Active Toxic Site Investigation

Del Norte, Humboldt, Lake, Mendocino, Modoc, Siskiyou, Sonoma, Trinity counties. For more current information, please refer to the State Water Resources Control Board's LUST database.

Date of Government Version: 02/01/2001 Date Data Arrived at EDR: 02/28/2001 Date Made Active in Reports: 03/29/2001

Number of Days to Update: 29

Source: California Regional Water Quality Control Board North Coast (1)

Telephone: 707-570-3769 Last EDR Contact: 08/01/2011

Next Scheduled EDR Contact: 11/14/2011
Data Release Frequency: No Update Planned

LUST: Geotracker's Leaking Underground Fuel Tank Report

Leaking Underground Storage Tank Incident Reports. LUST records contain an inventory of reported leaking underground storage tank incidents. Not all states maintain these records, and the information stored varies by state. For more information on a particular leaking underground storage tank sites, please contact the appropriate regulatory agency.

Date of Government Version: 09/16/2013 Date Data Arrived at EDR: 09/17/2013 Date Made Active in Reports: 10/16/2013

Number of Days to Update: 29

Source: State Water Resources Control Board

Telephone: see region list Last EDR Contact: 10/17/2013

Next Scheduled EDR Contact: 12/30/2013 Data Release Frequency: Quarterly

LUST REG 9: Leaking Underground Storage Tank Report

Orange, Riverside, San Diego counties. For more current information, please refer to the State Water Resources Control Board's LUST database.

Date of Government Version: 03/01/2001 Date Data Arrived at EDR: 04/23/2001 Date Made Active in Reports: 05/21/2001

Number of Days to Update: 28

Source: California Regional Water Quality Control Board San Diego Region (9)

Telephone: 858-637-5595 Last EDR Contact: 09/26/2011

Next Scheduled EDR Contact: 01/09/2012 Data Release Frequency: No Update Planned

INDIAN LUST R10: Leaking Underground Storage Tanks on Indian Land LUSTs on Indian land in Alaska, Idaho, Oregon and Washington.

Date of Government Version: 02/05/2013 Date Data Arrived at EDR: 02/06/2013 Date Made Active in Reports: 04/12/2013

Number of Days to Update: 65

Source: EPA Region 10 Telephone: 206-553-2857 Last EDR Contact: 07/24/2013

Next Scheduled EDR Contact: 11/11/2013 Data Release Frequency: Quarterly

INDIAN LUST R1: Leaking Underground Storage Tanks on Indian Land
A listing of leaking underground storage tank locations on Indian Land.

Date of Government Version: 09/28/2012 Date Data Arrived at EDR: 11/01/2012 Date Made Active in Reports: 04/12/2013

Number of Days to Update: 162

Source: EPA Region 1 Telephone: 617-918-1313 Last EDR Contact: 08/02/2013

Next Scheduled EDR Contact: 11/11/2013 Data Release Frequency: Varies

INDIAN LUST R8: Leaking Underground Storage Tanks on Indian Land

LUSTs on Indian land in Colorado, Montana, North Dakota, South Dakota, Utah and Wyoming.

Date of Government Version: 08/27/2012 Date Data Arrived at EDR: 08/28/2012 Date Made Active in Reports: 10/16/2012

Number of Days to Update: 49

Source: EPA Region 8 Telephone: 303-312-6271 Last EDR Contact: 07/24/2013

Next Scheduled EDR Contact: 11/11/2013 Data Release Frequency: Quarterly

INDIAN LUST R6: Leaking Underground Storage Tanks on Indian Land LUSTs on Indian land in New Mexico and Oklahoma.

Date of Government Version: 09/12/2011 Date Data Arrived at EDR: 09/13/2011 Date Made Active in Reports: 11/11/2011

Number of Days to Update: 59

Source: EPA Region 6 Telephone: 214-665-6597 Last EDR Contact: 07/24/2013

Next Scheduled EDR Contact: 11/11/2013 Data Release Frequency: Varies

INDIAN LUST R4: Leaking Underground Storage Tanks on Indian Land LUSTs on Indian land in Florida, Mississippi and North Carolina.

Date of Government Version: 02/06/2013 Date Data Arrived at EDR: 02/08/2013 Date Made Active in Reports: 04/12/2013

Number of Days to Update: 63

Source: EPA Region 4 Telephone: 404-562-8677 Last EDR Contact: 07/24/2013

Next Scheduled EDR Contact: 11/11/2013 Data Release Frequency: Semi-Annually

INDIAN LUST R7: Leaking Underground Storage Tanks on Indian Land LUSTs on Indian land in Iowa, Kansas, and Nebraska

Date of Government Version: 12/31/2012 Date Data Arrived at EDR: 02/28/2013 Date Made Active in Reports: 04/12/2013

Number of Days to Update: 43

Source: EPA Region 7 Telephone: 913-551-7003 Last EDR Contact: 07/24/2013

Next Scheduled EDR Contact: 11/11/2013 Data Release Frequency: Varies

INDIAN LUST R9: Leaking Underground Storage Tanks on Indian Land LUSTs on Indian land in Arizona, California, New Mexico and Nevada

Date of Government Version: 03/01/2013 Date Data Arrived at EDR: 03/01/2013 Date Made Active in Reports: 04/12/2013

Number of Days to Update: 42

Source: Environmental Protection Agency

Telephone: 415-972-3372 Last EDR Contact: 07/24/2013

Next Scheduled EDR Contact: 11/11/2013
Data Release Frequency: Quarterly

State and tribal registered storage tank lists

UST: Active UST Facilities

Active UST facilities gathered from the local regulatory agencies

Date of Government Version: 09/16/2013 Date Data Arrived at EDR: 09/17/2013 Date Made Active in Reports: 10/16/2013

Number of Days to Update: 29

Source: SWRCB Telephone: 916-341-5851 Last EDR Contact: 10/17/2013

Next Scheduled EDR Contact: 12/30/2013 Data Release Frequency: Semi-Annually

AST: Aboveground Petroleum Storage Tank Facilities

A listing of aboveground storage tank petroleum storage tank locations.

Date of Government Version: 08/01/2009 Date Data Arrived at EDR: 09/10/2009 Date Made Active in Reports: 10/01/2009

Number of Days to Update: 21

Source: California Environmental Protection Agency

Telephone: 916-327-5092 Last EDR Contact: 10/07/2013

Next Scheduled EDR Contact: 01/20/2014 Data Release Frequency: Quarterly

INDIAN UST R10: Underground Storage Tanks on Indian Land

The Indian Underground Storage Tank (UST) database provides information about underground storage tanks on Indian land in EPA Region 10 (Alaska, Idaho, Oregon, Washington, and Tribal Nations).

Date of Government Version: 02/05/2013 Date Data Arrived at EDR: 02/06/2013 Date Made Active in Reports: 04/12/2013

Number of Days to Update: 65

Source: EPA Region 10 Telephone: 206-553-2857 Last EDR Contact: 07/24/2013

Next Scheduled EDR Contact: 11/11/2013 Data Release Frequency: Quarterly

INDIAN UST R9: Underground Storage Tanks on Indian Land

The Indian Underground Storage Tank (UST) database provides information about underground storage tanks on Indian land in EPA Region 9 (Arizona, California, Hawaii, Nevada, the Pacific Islands, and Tribal Nations).

Date of Government Version: 02/21/2013 Date Data Arrived at EDR: 02/26/2013 Date Made Active in Reports: 04/12/2013

Number of Days to Update: 45

Source: EPA Region 9 Telephone: 415-972-3368 Last EDR Contact: 07/24/2013

Next Scheduled EDR Contact: 11/11/2013
Data Release Frequency: Quarterly

INDIAN UST R8: Underground Storage Tanks on Indian Land

The Indian Underground Storage Tank (UST) database provides information about underground storage tanks on Indian land in EPA Region 8 (Colorado, Montana, North Dakota, South Dakota, Utah, Wyoming and 27 Tribal Nations).

Date of Government Version: 08/27/2012 Date Data Arrived at EDR: 08/28/2012 Date Made Active in Reports: 10/16/2012

Number of Days to Update: 49

Source: EPA Region 8 Telephone: 303-312-6137 Last EDR Contact: 07/24/2013

Next Scheduled EDR Contact: 11/11/2013 Data Release Frequency: Quarterly

INDIAN UST R7: Underground Storage Tanks on Indian Land

The Indian Underground Storage Tank (UST) database provides information about underground storage tanks on Indian land in EPA Region 7 (Iowa, Kansas, Missouri, Nebraska, and 9 Tribal Nations).

Date of Government Version: 12/31/2012 Date Data Arrived at EDR: 02/28/2013 Date Made Active in Reports: 04/12/2013

Number of Days to Update: 43

Source: EPA Region 7 Telephone: 913-551-7003 Last EDR Contact: 07/24/2013

Next Scheduled EDR Contact: 11/11/2013 Data Release Frequency: Varies

INDIAN UST R6: Underground Storage Tanks on Indian Land

The Indian Underground Storage Tank (UST) database provides information about underground storage tanks on Indian land in EPA Region 6 (Louisiana, Arkansas, Oklahoma, New Mexico, Texas and 65 Tribes).

Date of Government Version: 05/10/2011 Date Data Arrived at EDR: 05/11/2011 Date Made Active in Reports: 06/14/2011

Number of Days to Update: 34

Source: EPA Region 6 Telephone: 214-665-7591 Last EDR Contact: 07/24/2013

Next Scheduled EDR Contact: 11/11/2013 Data Release Frequency: Semi-Annually

INDIAN UST R5: Underground Storage Tanks on Indian Land

The Indian Underground Storage Tank (UST) database provides information about underground storage tanks on Indian land in EPA Region 5 (Michigan, Minnesota and Wisconsin and Tribal Nations).

Date of Government Version: 08/02/2012 Date Data Arrived at EDR: 08/03/2012 Date Made Active in Reports: 11/05/2012

Number of Days to Update: 94

Source: EPA Region 5 Telephone: 312-886-6136 Last EDR Contact: 07/24/2013

Next Scheduled EDR Contact: 11/11/2013

Data Release Frequency: Varies

INDIAN UST R4: Underground Storage Tanks on Indian Land

The Indian Underground Storage Tank (UST) database provides information about underground storage tanks on Indian land in EPA Region 4 (Alabama, Florida, Georgia, Kentucky, Mississippi, North Carolina, South Carolina, Tennessee and Tribal Nations)

Date of Government Version: 02/06/2013 Date Data Arrived at EDR: 02/08/2013 Date Made Active in Reports: 04/12/2013

Number of Days to Update: 63

Source: EPA Region 4 Telephone: 404-562-9424 Last EDR Contact: 07/24/2013

Next Scheduled EDR Contact: 11/11/2013 Data Release Frequency: Semi-Annually

INDIAN UST R1: Underground Storage Tanks on Indian Land

The Indian Underground Storage Tank (UST) database provides information about underground storage tanks on Indian land in EPA Region 1 (Connecticut, Maine, Massachusetts, New Hampshire, Rhode Island, Vermont and ten Tribal Nations).

Date of Government Version: 09/28/2012 Date Data Arrived at EDR: 11/07/2012 Date Made Active in Reports: 04/12/2013

Number of Days to Update: 156

Source: EPA, Region 1 Telephone: 617-918-1313 Last EDR Contact: 08/02/2013

Next Scheduled EDR Contact: 11/11/2013 Data Release Frequency: Varies

FEMA UST: Underground Storage Tank Listing

A listing of all FEMA owned underground storage tanks.

Date of Government Version: 01/01/2010 Date Data Arrived at EDR: 02/16/2010 Date Made Active in Reports: 04/12/2010

Number of Days to Update: 55

Source: FEMA

Telephone: 202-646-5797 Last EDR Contact: 10/17/2013

Next Scheduled EDR Contact: 01/27/2014 Data Release Frequency: Varies

State and tribal voluntary cleanup sites

VCP: Voluntary Cleanup Program Properties

Contains low threat level properties with either confirmed or unconfirmed releases and the project proponents have request that DTSC oversee investigation and/or cleanup activities and have agreed to provide coverage for DTSC's costs.

Date of Government Version: 09/05/2013 Date Data Arrived at EDR: 09/05/2013 Date Made Active in Reports: 10/10/2013

Number of Days to Update: 35

Source: Department of Toxic Substances Control

Telephone: 916-323-3400 Last EDR Contact: 09/05/2013

Next Scheduled EDR Contact: 11/18/2013 Data Release Frequency: Quarterly

ADDITIONAL ENVIRONMENTAL RECORDS

Local Brownfield lists

US BROWNFIELDS: A Listing of Brownfields Sites

Brownfields are real property, the expansion, redevelopment, or reuse of which may be complicated by the presence or potential presence of a hazardous substance, pollutant, or contaminant. Cleaning up and reinvesting in these properties takes development pressures off of undeveloped, open land, and both improves and protects the environment. Assessment, Cleanup and Redevelopment Exchange System (ACRES) stores information reported by EPA Brownfields grant recipients on brownfields properties assessed or cleaned up with grant funding as well as information on Targeted Brownfields Assessments performed by EPA Regions. A listing of ACRES Brownfield sites is obtained from Cleanups in My Community. Cleanups in My Community provides information on Brownfields properties for which information is reported back to EPA, as well as areas served by Brownfields grant programs.

Date of Government Version: 06/24/2013 Date Data Arrived at EDR: 06/25/2013 Date Made Active in Reports: 08/09/2013

Number of Days to Update: 45

Source: Environmental Protection Agency Telephone: 202-566-2777

Last EDR Contact: 09/24/2013

Next Scheduled EDR Contact: 01/08/2014 Data Release Frequency: Semi-Annually

Local Lists of Landfill / Solid Waste Disposal Sites

WMUDS/SWAT: Waste Management Unit Database

Waste Management Unit Database System. WMUDS is used by the State Water Resources Control Board staff and the Regional Water Quality Control Boards for program tracking and inventory of waste management units. WMUDS is composed of the following databases: Facility Information, Scheduled Inspections Information, Waste Management Unit Information, SWAT Program Information, SWAT Report Summary Information, SWAT Report Summary Data, Chapter 15 (formerly Subchapter 15) Information, Chapter 15 Monitoring Parameters, TPCA Program Information, RCRA Program Information, Closure Information, and Interested Parties Information.

Date of Government Version: 04/01/2000 Date Data Arrived at EDR: 04/10/2000 Date Made Active in Reports: 05/10/2000

Number of Days to Update: 30

Source: State Water Resources Control Board

Telephone: 916-227-4448 Last EDR Contact: 08/07/2013

Next Scheduled EDR Contact: 11/25/2013

Data Release Frequency: No Update Planned

SWRCY: Recycler Database

A listing of recycling facilities in California.

Date of Government Version: 09/16/2013 Date Data Arrived at EDR: 09/19/2013 Date Made Active in Reports: 10/17/2013

Number of Days to Update: 28

Source: Department of Conservation

Telephone: 916-323-3836 Last EDR Contact: 09/16/2013

Next Scheduled EDR Contact: 12/30/2013 Data Release Frequency: Quarterly

Local Lists of Hazardous waste / Contaminated Sites

HIST CAL-SITES: Calsites Database

The Calsites database contains potential or confirmed hazardous substance release properties. In 1996, California EPA reevaluated and significantly reduced the number of sites in the Calsites database. No longer updated by the state agency. It has been replaced by ENVIROSTOR.

Date of Government Version: 08/08/2005 Date Data Arrived at EDR: 08/03/2006 Date Made Active in Reports: 08/24/2006

Number of Days to Update: 21

Source: Department of Toxic Substance Control

Telephone: 916-323-3400 Last EDR Contact: 02/23/2009

Next Scheduled EDR Contact: 05/25/2009
Data Release Frequency: No Update Planned

TOXIC PITS: Toxic Pits Cleanup Act Sites

Toxic PITS Cleanup Act Sites. TOXIC PITS identifies sites suspected of containing hazardous substances where cleanup has not yet been completed.

Date of Government Version: 07/01/1995 Date Data Arrived at EDR: 08/30/1995 Date Made Active in Reports: 09/26/1995

Number of Days to Update: 27

Source: State Water Resources Control Board

Telephone: 916-227-4364 Last EDR Contact: 01/26/2009

Next Scheduled EDR Contact: 04/27/2009
Data Release Frequency: No Update Planned

Local Lists of Registered Storage Tanks

CA FID UST: Facility Inventory Database

The Facility Inventory Database (FID) contains a historical listing of active and inactive underground storage tank locations from the State Water Resource Control Board. Refer to local/county source for current data.

Date of Government Version: 10/31/1994 Date Data Arrived at EDR: 09/05/1995 Date Made Active in Reports: 09/29/1995

Number of Days to Update: 24

Source: California Environmental Protection Agency

Telephone: 916-341-5851 Last EDR Contact: 12/28/1998 Next Scheduled EDR Contact: N/A

Data Release Frequency: No Update Planned

UST MENDOCINO: Mendocino County UST Database

A listing of underground storage tank locations in Mendocino County.

Date of Government Version: 09/23/2009 Date Data Arrived at EDR: 09/23/2009 Date Made Active in Reports: 10/01/2009

Number of Days to Update: 8

Source: Department of Public Health

Telephone: 707-463-4466 Last EDR Contact: 09/03/2013

Next Scheduled EDR Contact: 12/16/2013 Data Release Frequency: Annually

HIST UST: Hazardous Substance Storage Container Database

The Hazardous Substance Storage Container Database is a historical listing of UST sites. Refer to local/county source for current data.

Date of Government Version: 10/15/1990 Date Data Arrived at EDR: 01/25/1991 Date Made Active in Reports: 02/12/1991

Number of Days to Update: 18

Source: State Water Resources Control Board

Telephone: 916-341-5851 Last EDR Contact: 07/26/2001 Next Scheduled EDR Contact: N/A

Data Release Frequency: No Update Planned

SWEEPS UST: SWEEPS UST Listing

Statewide Environmental Evaluation and Planning System. This underground storage tank listing was updated and maintained by a company contacted by the SWRCB in the early 1990's. The listing is no longer updated or maintained.

The local agency is the contact for more information on a site on the SWEEPS list.

Date of Government Version: 06/01/1994 Date Data Arrived at EDR: 07/07/2005 Date Made Active in Reports: 08/11/2005

Number of Days to Update: 35

Source: State Water Resources Control Board

Telephone: N/A

Last EDR Contact: 06/03/2005 Next Scheduled EDR Contact: N/A

Data Release Frequency: No Update Planned

Local Land Records

LIENS 2: CERCLA Lien Information

A Federal CERCLA ('Superfund') lien can exist by operation of law at any site or property at which EPA has spent Superfund monies. These monies are spent to investigate and address releases and threatened releases of contamination. CERCLIS provides information as to the identity of these sites and properties.

Date of Government Version: 02/06/2013 Date Data Arrived at EDR: 04/25/2013 Date Made Active in Reports: 05/10/2013

Number of Days to Update: 15

Source: Environmental Protection Agency

Telephone: 202-564-6023 Last EDR Contact: 07/24/2013

Next Scheduled EDR Contact: 11/11/2013 Data Release Frequency: Varies

LIENS: Environmental Liens Listing

A listing of property locations with environmental liens for California where DTSC is a lien holder.

Date of Government Version: 06/14/2013 Date Data Arrived at EDR: 06/17/2013 Date Made Active in Reports: 08/21/2013

Number of Days to Update: 65

Source: Department of Toxic Substances Control

Telephone: 916-323-3400 Last EDR Contact: 09/23/2013

Next Scheduled EDR Contact: 12/23/2013 Data Release Frequency: Varies

DEED: Deed Restriction Listing

Site Mitigation and Brownfields Reuse Program Facility Sites with Deed Restrictions & Hazardous Waste Management Program Facility Sites with Deed / Land Use Restriction. The DTSC Site Mitigation and Brownfields Reuse Program (SMBRP) list includes sites cleaned up under the program's oversight and generally does not include current or former hazardous waste facilities that required a hazardous waste facility permit. The list represents deed restrictions that are active. Some sites have multiple deed restrictions. The DTSC Hazardous Waste Management Program (HWMP) has developed a list of current or former hazardous waste facilities that have a recorded land use restriction at the local county recorder's office. The land use restrictions on this list were required by the DTSC HWMP as a result of the presence of hazardous substances that remain on site after the facility (or part of the facility) has been closed or cleaned up. The types of land use restriction include deed notice, deed restriction, or a land use restriction that binds current and future owners.

Date of Government Version: 09/11/2013 Date Data Arrived at EDR: 09/11/2013 Date Made Active in Reports: 10/14/2013

Number of Days to Update: 33

Source: Department of Toxic Substances Control

Telephone: 916-323-3400 Last EDR Contact: 09/11/2013

Next Scheduled EDR Contact: 12/23/2013 Data Release Frequency: Semi-Annually

Records of Emergency Release Reports

CHMIRS: California Hazardous Material Incident Report System

California Hazardous Material Incident Reporting System. CHMIRS contains information on reported hazardous material incidents (accidental releases or spills).

Date of Government Version: 03/12/2013 Date Data Arrived at EDR: 05/01/2013 Date Made Active in Reports: 06/25/2013

Number of Days to Update: 55

Source: Office of Emergency Services Telephone: 916-845-8400 Last EDR Contact: 08/02/2013

Next Scheduled EDR Contact: 11/11/2013

Data Release Frequency: Varies

Other Ascertainable Records

BRS: Biennial Reporting System

The Biennial Reporting System is a national system administered by the EPA that collects data on the generation and management of hazardous waste. BRS captures detailed data from two groups: Large Quantity Generators (LQG) and Treatment, Storage, and Disposal Facilities.

Date of Government Version: 12/31/2011 Date Data Arrived at EDR: 02/26/2013 Date Made Active in Reports: 04/19/2013

Number of Days to Update: 52

Source: EPA/NTIS Telephone: 800-424-9346 Last EDR Contact: 08/26/2013

Next Scheduled EDR Contact: 12/09/2013 Data Release Frequency: Biennially

CA BOND EXP. PLAN: Bond Expenditure Plan

Department of Health Services developed a site-specific expenditure plan as the basis for an appropriation of Hazardous Substance Cleanup Bond Act funds. It is not updated.

Date of Government Version: 01/01/1989 Date Data Arrived at EDR: 07/27/1994 Date Made Active in Reports: 08/02/1994

Number of Days to Update: 6

Source: Department of Health Services

Telephone: 916-255-2118 Last EDR Contact: 05/31/1994 Next Scheduled EDR Contact: N/A

Data Release Frequency: No Update Planned

CORTESE: "Cortese" Hazardous Waste & Substances Sites List

The sites for the list are designated by the State Water Resource Control Board (LUST), the Integrated Waste Board (SWF/LS), and the Department of Toxic Substances Control (Cal-Sites).

Date of Government Version: 07/05/2013 Date Data Arrived at EDR: 07/05/2013 Date Made Active in Reports: 08/26/2013

Number of Days to Update: 52

Source: CAL EPA/Office of Emergency Information

Telephone: 916-323-3400 Last EDR Contact: 10/01/2013

Next Scheduled EDR Contact: 01/13/2014 Data Release Frequency: Quarterly

HIST CORTESE: Hazardous Waste & Substance Site List

The sites for the list are designated by the State Water Resource Control Board [LUST], the Integrated Waste Board [SWF/LS], and the Department of Toxic Substances Control [CALSITES]. This listing is no longer updated by the state agency.

Date of Government Version: 04/01/2001 Date Data Arrived at EDR: 01/22/2009 Date Made Active in Reports: 04/08/2009

Number of Days to Update: 76

Source: Department of Toxic Substances Control

Telephone: 916-323-3400 Last EDR Contact: 01/22/2009 Next Scheduled EDR Contact: N/A

Data Release Frequency: No Update Planned

NOTIFY 65: Proposition 65 Records

Listings of all Proposition 65 incidents reported to counties by the State Water Resources Control Board and the Regional Water Quality Control Board. This database is no longer updated by the reporting agency.

Date of Government Version: 10/21/1993 Date Data Arrived at EDR: 11/01/1993 Date Made Active in Reports: 11/19/1993

Number of Days to Update: 18

Source: State Water Resources Control Board

Telephone: 916-445-3846 Last EDR Contact: 09/23/2013

Next Scheduled EDR Contact: 01/08/2014 Data Release Frequency: No Update Planned

FEDLAND: Federal and Indian Lands

Federally and Indian administrated lands of the United States. Lands included are administrated by: Army Corps of Engineers, Bureau of Reclamation, National Wild and Scenic River, National Wildlife Refuge, Public Domain Land, Wilderness, Wilderness Study Area, Wildlife Management Area, Bureau of Indian Affairs, Bureau of Land Management, Department of Justice, Forest Service, Fish and Wildlife Service, National Park Service.

Date of Government Version: 12/31/2005 Date Data Arrived at EDR: 02/06/2006 Date Made Active in Reports: 01/11/2007

Number of Days to Update: 339

Source: U.S. Geological Survey Telephone: 888-275-8747 Last EDR Contact: 10/18/2013

Next Scheduled EDR Contact: 01/27/2014

Data Release Frequency: N/A

COUNTY RECORDS

ALAMEDA COUNTY:

Underground Tanks

Underground storage tank sites located in Alameda county.

Date of Government Version: 07/25/2013 Date Data Arrived at EDR: 07/26/2013 Date Made Active in Reports: 08/20/2013

Number of Days to Update: 25

Source: Alameda County Environmental Health Services

Telephone: 510-567-6700 Last EDR Contact: 09/30/2013

Next Scheduled EDR Contact: 01/13/2014 Data Release Frequency: Semi-Annually

KERN COUNTY:

Underground Storage Tank Sites & Tank Listing Kern County Sites and Tanks Listing.

Date of Government Version: 08/31/2010 Date Data Arrived at EDR: 09/01/2010 Date Made Active in Reports: 09/30/2010

Number of Days to Update: 29

Source: Kern County Environment Health Services Department

Telephone: 661-862-8700 Last EDR Contact: 08/07/2013

Next Scheduled EDR Contact: 11/25/2013 Data Release Frequency: Quarterly

LOS ANGELES COUNTY:

List of Solid Waste Facilities

Solid Waste Facilities in Los Angeles County.

Date of Government Version: 07/22/2013 Date Data Arrived at EDR: 07/22/2013 Date Made Active in Reports: 08/26/2013

Number of Days to Update: 35

Source: La County Department of Public Works

Telephone: 818-458-5185 Last EDR Contact: 10/22/2013

Next Scheduled EDR Contact: 02/03/2014

Data Release Frequency: Varies

City of Los Angeles Landfills

Landfills owned and maintained by the City of Los Angeles.

Date of Government Version: 03/05/2009 Date Data Arrived at EDR: 03/10/2009 Date Made Active in Reports: 04/08/2009

Number of Days to Update: 29

Source: Engineering & Construction Division

Telephone: 213-473-7869 Last EDR Contact: 07/17/2013

Next Scheduled EDR Contact: 11/04/2013

Data Release Frequency: Varies

City of El Segundo Underground Storage Tank

Underground storage tank sites located in El Segundo city.

Date of Government Version: 07/31/2013 Date Data Arrived at EDR: 08/01/2013 Date Made Active in Reports: 08/27/2013

Number of Days to Update: 26

Source: City of El Segundo Fire Department

Telephone: 310-524-2236 Last EDR Contact: 10/21/2013

Next Scheduled EDR Contact: 02/03/2014 Data Release Frequency: Semi-Annually

City of Long Beach Underground Storage Tank

Underground storage tank sites located in the city of Long Beach.

Date of Government Version: 03/28/2003 Date Data Arrived at EDR: 10/23/2003 Date Made Active in Reports: 11/26/2003

Number of Days to Update: 34

Source: City of Long Beach Fire Department

Telephone: 562-570-2563 Last EDR Contact: 07/26/2013

Next Scheduled EDR Contact: 11/11/2013 Data Release Frequency: Annually

City of Torrance Underground Storage Tank

Underground storage tank sites located in the city of Torrance.

Date of Government Version: 07/15/2013 Date Data Arrived at EDR: 07/18/2013 Date Made Active in Reports: 08/20/2013

Number of Days to Update: 33

Source: City of Torrance Fire Department

Telephone: 310-618-2973

Last EDR Contact: 10/09/2013

Next Scheduled EDR Contact: 01/27/2014 Data Release Frequency: Semi-Annually

MARIN COUNTY:

Underground Storage Tank Sites

Currently permitted USTs in Marin County.

Date of Government Version: 11/26/2012 Date Data Arrived at EDR: 11/28/2012 Date Made Active in Reports: 01/21/2013

Number of Days to Update: 54

Source: Public Works Department Waste Management

Telephone: 415-499-6647 Last EDR Contact: 10/07/2013

Next Scheduled EDR Contact: 01/20/2014 Data Release Frequency: Semi-Annually

NAPA COUNTY:

Sites With Reported Contamination

A listing of leaking underground storage tank sites located in Napa county.

Date of Government Version: 12/05/2011 Date Data Arrived at EDR: 12/06/2011 Date Made Active in Reports: 02/07/2012

Number of Days to Update: 63

Source: Napa County Department of Environmental Management

Telephone: 707-253-4269 Last EDR Contact: 09/03/2013

Next Scheduled EDR Contact: 12/16/2013 Data Release Frequency: No Update Planned

Closed and Operating Underground Storage Tank Sites

Underground storage tank sites located in Napa county.

Date of Government Version: 01/15/2008 Date Data Arrived at EDR: 01/16/2008 Date Made Active in Reports: 02/08/2008

Number of Days to Update: 23

Source: Napa County Department of Environmental Management

Telephone: 707-253-4269 Last EDR Contact: 09/03/2013

Next Scheduled EDR Contact: 12/16/2013 Data Release Frequency: No Update Planned

ORANGE COUNTY:

List of Underground Storage Tank Cleanups

Orange County Underground Storage Tank Cleanups (LUST).

Date of Government Version: 08/01/2013 Date Data Arrived at EDR: 08/13/2013 Date Made Active in Reports: 10/08/2013

Number of Days to Update: 56

Source: Health Care Agency Telephone: 714-834-3446 Last EDR Contact: 08/07/2013

Next Scheduled EDR Contact: 11/25/2013
Data Release Frequency: Quarterly

List of Underground Storage Tank Facilities

Orange County Underground Storage Tank Facilities (UST).

Date of Government Version: 08/01/2013 Date Data Arrived at EDR: 08/13/2013 Date Made Active in Reports: 10/08/2013

Number of Days to Update: 56

Source: Health Care Agency Telephone: 714-834-3446 Last EDR Contact: 08/07/2013

Next Scheduled EDR Contact: 11/25/2013 Data Release Frequency: Quarterly

RIVERSIDE COUNTY:

Listing of Underground Tank Cleanup Sites

Riverside County Underground Storage Tank Cleanup Sites (LUST).

Date of Government Version: 07/18/2013 Date Data Arrived at EDR: 07/18/2013 Date Made Active in Reports: 07/24/2013

Number of Days to Update: 6

Source: Department of Environmental Health

Telephone: 951-358-5055 Last EDR Contact: 09/23/2013

Next Scheduled EDR Contact: 01/08/2014
Data Release Frequency: Quarterly

Underground Storage Tank Tank List

Underground storage tank sites located in Riverside county.

Date of Government Version: 07/18/2013 Date Data Arrived at EDR: 07/18/2013 Date Made Active in Reports: 08/20/2013

Number of Days to Update: 33

Source: Department of Environmental Health

Telephone: 951-358-5055 Last EDR Contact: 09/23/2013

Next Scheduled EDR Contact: 01/08/2014 Data Release Frequency: Quarterly

SACRAMENTO COUNTY:

Master Hazardous Materials Facility List

Any business that has hazardous materials on site - hazardous material storage sites, underground storage tanks, waste generators.

Date of Government Version: 05/03/2013 Date Data Arrived at EDR: 07/08/2013 Date Made Active in Reports: 08/23/2013

Number of Days to Update: 46

Source: Sacramento County Environmental Management

Telephone: 916-875-8406 Last EDR Contact: 10/07/2013

Next Scheduled EDR Contact: 01/20/2014 Data Release Frequency: Quarterly

SAN DIEGO COUNTY:

Solid Waste Facilities

San Diego County Solid Waste Facilities.

Date of Government Version: 10/31/2012 Date Data Arrived at EDR: 11/06/2012 Date Made Active in Reports: 11/30/2012

Number of Days to Update: 24

Source: Department of Health Services

Telephone: 619-338-2209 Last EDR Contact: 07/24/2013

Next Scheduled EDR Contact: 11/11/2013 Data Release Frequency: Varies

SAN FRANCISCO COUNTY:

Local Oversite Facilities

A listing of leaking underground storage tank sites located in San Francisco county.

Date of Government Version: 09/19/2008 Date Data Arrived at EDR: 09/19/2008 Date Made Active in Reports: 09/29/2008

Number of Days to Update: 10

Source: Department Of Public Health San Francisco County

Telephone: 415-252-3920 Last EDR Contact: 08/07/2013

Next Scheduled EDR Contact: 11/25/2013 Data Release Frequency: Quarterly

Underground Storage Tank Information

Underground storage tank sites located in San Francisco county.

Date of Government Version: 11/29/2010 Date Data Arrived at EDR: 03/10/2011 Date Made Active in Reports: 03/15/2011

Number of Days to Update: 5

Source: Department of Public Health Telephone: 415-252-3920

Last EDR Contact: 08/07/2013

Next Scheduled EDR Contact: 11/25/2013 Data Release Frequency: Quarterly

SAN JOAQUIN COUNTY:

San Joaquin Co. UST

A listing of underground storage tank locations in San Joaquin county.

Date of Government Version: 09/25/2013 Date Data Arrived at EDR: 09/27/2013 Date Made Active in Reports: 10/18/2013

Number of Days to Update: 21

Source: Environmental Health Department

Telephone: N/A

Last EDR Contact: 09/23/2013

Next Scheduled EDR Contact: 01/08/2014 Data Release Frequency: Semi-Annually

SAN MATEO COUNTY:

Fuel Leak List

A listing of leaking underground storage tank sites located in San Mateo county.

Date of Government Version: 09/16/2013 Date Data Arrived at EDR: 09/17/2013 Date Made Active in Reports: 10/16/2013

Number of Days to Update: 29

Source: San Mateo County Environmental Health Services Division

Telephone: 650-363-1921 Last EDR Contact: 09/16/2013

Next Scheduled EDR Contact: 12/30/2013 Data Release Frequency: Semi-Annually

SANTA CLARA COUNTY:

HIST LUST - Fuel Leak Site Activity Report

A listing of open and closed leaking underground storage tanks. This listing is no longer updated by the county. Leaking underground storage tanks are now handled by the Department of Environmental Health.

Date of Government Version: 03/29/2005 Date Data Arrived at EDR: 03/30/2005 Date Made Active in Reports: 04/21/2005

Number of Days to Update: 22

Source: Santa Clara Valley Water District Telephone: 408-265-2600

Last EDR Contact: 03/23/2009 Next Scheduled EDR Contact: 06/22/2009 Data Release Frequency: No Update Planned

LOP Listing

A listing of leaking underground storage tanks located in Santa Clara county.

Date of Government Version: 09/03/2013 Date Data Arrived at EDR: 09/06/2013 Date Made Active in Reports: 10/14/2013

Number of Days to Update: 38

Source: Department of Environmental Health

Telephone: 408-918-3417 Last EDR Contact: 09/03/2013

Next Scheduled EDR Contact: 12/16/2013 Data Release Frequency: Annually

SOLANO COUNTY:

Leaking Underground Storage Tanks

A listing of leaking underground storage tank sites located in Solano county.

Date of Government Version: 09/18/2013 Date Data Arrived at EDR: 09/20/2013 Date Made Active in Reports: 10/17/2013

Number of Days to Update: 27

Source: Solano County Department of Environmental Management

Telephone: 707-784-6770 Last EDR Contact: 09/16/2013

Next Scheduled EDR Contact: 12/30/2013 Data Release Frequency: Quarterly

Underground Storage Tanks

Underground storage tank sites located in Solano county.

Date of Government Version: 09/18/2013 Date Data Arrived at EDR: 09/24/2013 Date Made Active in Reports: 10/18/2013

Number of Days to Update: 24

Source: Solano County Department of Environmental Management

Telephone: 707-784-6770 Last EDR Contact: 09/16/2013

Next Scheduled EDR Contact: 12/30/2013 Data Release Frequency: Quarterly

SONOMA COUNTY:

Leaking Underground Storage Tank Sites

A listing of leaking underground storage tank sites located in Sonoma county.

Date of Government Version: 07/02/2013 Date Data Arrived at EDR: 07/05/2013 Date Made Active in Reports: 08/12/2013

Number of Days to Update: 38

Source: Department of Health Services

Telephone: 707-565-6565 Last EDR Contact: 09/30/2013

Next Scheduled EDR Contact: 01/13/2014 Data Release Frequency: Quarterly

SUTTER COUNTY:

Underground Storage Tanks

Underground storage tank sites located in Sutter county.

Date of Government Version: 09/10/2013 Date Data Arrived at EDR: 09/11/2013 Date Made Active in Reports: 10/14/2013

Number of Days to Update: 33

Source: Sutter County Department of Agriculture

Telephone: 530-822-7500 Last EDR Contact: 09/10/2013

Next Scheduled EDR Contact: 12/23/2013 Data Release Frequency: Semi-Annually

VENTURA COUNTY:

Inventory of Illegal Abandoned and Inactive Sites

Ventura County Inventory of Closed, Illegal Abandoned, and Inactive Sites.

Date of Government Version: 12/01/2011 Date Data Arrived at EDR: 12/01/2011 Date Made Active in Reports: 01/19/2012

Number of Days to Update: 49

Source: Environmental Health Division

Telephone: 805-654-2813 Last EDR Contact: 10/07/2013

Next Scheduled EDR Contact: 01/20/2014 Data Release Frequency: Annually

Listing of Underground Tank Cleanup Sites

Ventura County Underground Storage Tank Cleanup Sites (LUST).

Date of Government Version: 05/29/2008 Date Data Arrived at EDR: 06/24/2008 Date Made Active in Reports: 07/31/2008

Number of Days to Update: 37

Source: Environmental Health Division

Telephone: 805-654-2813 Last EDR Contact: 08/19/2013

Next Scheduled EDR Contact: 12/02/2013 Data Release Frequency: Quarterly

Underground Tank Closed Sites List

Ventura County Operating Underground Storage Tank Sites (UST)/Underground Tank Closed Sites List.

Date of Government Version: 08/29/2013 Date Data Arrived at EDR: 09/18/2013 Date Made Active in Reports: 10/16/2013

Number of Days to Update: 28

Source: Environmental Health Division

Telephone: 805-654-2813 Last EDR Contact: 09/16/2013

Next Scheduled EDR Contact: 12/30/2013 Data Release Frequency: Quarterly

YOLO COUNTY:

Underground Storage Tank Comprehensive Facility Report Underground storage tank sites located in Yolo county.

Date of Government Version: 06/24/2013 Date Data Arrived at EDR: 06/26/2013 Date Made Active in Reports: 08/20/2013

Number of Days to Update: 55

Source: Yolo County Department of Health

Telephone: 530-666-8646 Last EDR Contact: 09/23/2013

Next Scheduled EDR Contact: 01/08/2014 Data Release Frequency: Annually

OTHER DATABASE(S)

Depending on the geographic area covered by this report, the data provided in these specialty databases may or may not be complete. For example, the existence of wetlands information data in a specific report does not mean that all wetlands in the area covered by the report are included. Moreover, the absence of any reported wetlands information does not necessarily mean that wetlands do not exist in the area covered by the report.

CT MANIFEST: Hazardous Waste Manifest Data

Facility and manifest data. Manifest is a document that lists and tracks hazardous waste from the generator through transporters to a tsd facility.

Date of Government Version: 07/30/2013 Date Data Arrived at EDR: 08/19/2013 Date Made Active in Reports: 10/03/2013

Number of Days to Update: 45

Source: Department of Energy & Environmental Protection

Telephone: 860-424-3375 Last EDR Contact: 08/19/2013

Next Scheduled EDR Contact: 12/02/2013 Data Release Frequency: Annually

NJ MANIFEST: Manifest Information

Hazardous waste manifest information.

Date of Government Version: 12/31/2011 Date Data Arrived at EDR: 07/19/2012 Date Made Active in Reports: 08/28/2012

Number of Days to Update: 40

Last EDR Contact: 10/18/2013

Next Scheduled EDR Contact: 01/27/2014 Data Release Frequency: Annually

Source: Department of Environmental Protection

NY MANIFEST: Facility and Manifest Data

Manifest is a document that lists and tracks hazardous waste from the generator through transporters to a TSD

Telephone: N/A

facility

Date of Government Version: 08/01/2013 Date Data Arrived at EDR: 08/07/2013 Date Made Active in Reports: 09/10/2013

Number of Days to Update: 34

Source: Department of Environmental Conservation

Telephone: 518-402-8651 Last EDR Contact: 08/07/2013

Next Scheduled EDR Contact: 11/18/2013 Data Release Frequency: Annually

PA MANIFEST: Manifest Information

Hazardous waste manifest information.

Date of Government Version: 12/31/2012 Date Data Arrived at EDR: 07/24/2013 Date Made Active in Reports: 08/19/2013

Number of Days to Update: 26

Source: Department of Environmental Protection

Telephone: 717-783-8990 Last EDR Contact: 10/21/2013

Next Scheduled EDR Contact: 02/03/2014 Data Release Frequency: Annually

RI MANIFEST: Manifest information

Hazardous waste manifest information

Date of Government Version: 12/31/2012 Date Data Arrived at EDR: 06/21/2013 Date Made Active in Reports: 08/05/2013

Number of Days to Update: 45

Source: Department of Environmental Management

Telephone: 401-222-2797 Last EDR Contact: 08/23/2013

Next Scheduled EDR Contact: 12/09/2013 Data Release Frequency: Annually

WI MANIFEST: Manifest Information

Hazardous waste manifest information.

Date of Government Version: 12/31/2012 Date Data Arrived at EDR: 08/09/2013 Date Made Active in Reports: 09/27/2013

Number of Days to Update: 49

Source: Department of Natural Resources

Telephone: N/A

Last EDR Contact: 09/16/2013

Next Scheduled EDR Contact: 12/30/2013 Data Release Frequency: Annually

Oil/Gas Pipelines: This data was obtained by EDR from the USGS in 1994. It is referred to by USGS as GeoData Digital Line Graphs from 1:100,000-Scale Maps. It was extracted from the transportation category including some oil, but primarily gas pipelines.

Electric Power Transmission Line Data

Source: Rextag Strategies Corp. Telephone: (281) 769-2247

U.S. Electric Transmission and Power Plants Systems Digital GIS Data

Sensitive Receptors: There are individuals deemed sensitive receptors due to their fragile immune systems and special sensitivity to environmental discharges. These sensitive receptors typically include the elderly, the sick, and children. While the location of all sensitive receptors cannot be determined, EDR indicates those buildings and facilities - schools, daycares, hospitals, medical centers, and nursing homes - where individuals who are sensitive receptors are likely to be located.

AHA Hospitals:

Source: American Hospital Association, Inc.

Telephone: 312-280-5991

The database includes a listing of hospitals based on the American Hospital Association's annual survey of hospitals.

Medical Centers: Provider of Services Listing

Source: Centers for Medicare & Medicaid Services

Telephone: 410-786-3000

A listing of hospitals with Medicare provider number, produced by Centers of Medicare & Medicaid Services,

a federal agency within the U.S. Department of Health and Human Services.

Nursing Homes

Source: National Institutes of Health

Telephone: 301-594-6248

Information on Medicare and Medicaid certified nursing homes in the United States.

Public Schools

Source: National Center for Education Statistics

Telephone: 202-502-7300

The National Center for Education Statistics' primary database on elementary

and secondary public education in the United States. It is a comprehensive, annual, national statistical database of all public elementary and secondary schools and school districts, which contains data that are comparable across all states.

Private Schools

Source: National Center for Education Statistics

Telephone: 202-502-7300

The National Center for Education Statistics' primary database on private school locations in the United States.

Daycare Centers: Licensed Facilities Source: Department of Social Services

Telephone: 916-657-4041

Flood Zone Data: This data, available in select counties across the country, was obtained by EDR in 2003 & 2011 from the Federal Emergency Management Agency (FEMA). Data depicts 100-year and 500-year flood zones as defined by FEMA.

NWI: National Wetlands Inventory. This data, available in select counties across the country, was obtained by EDR in 2002 and 2005 from the U.S. Fish and Wildlife Service.

Scanned Digital USGS 7.5' Topographic Map (DRG)

Source: United States Geologic Survey

A digital raster graphic (DRG) is a scanned image of a U.S. Geological Survey topographic map. The map images are made by scanning published paper maps on high-resolution scanners. The raster image is georeferenced and fit to the Universal Transverse Mercator (UTM) projection.

STREET AND ADDRESS INFORMATION

© 2010 Tele Atlas North America, Inc. All rights reserved. This material is proprietary and the subject of copyright protection and other intellectual property rights owned by or licensed to Tele Atlas North America, Inc. The use of this material is subject to the terms of a license agreement. You will be held liable for any unauthorized copying or disclosure of this material.

GEOCHECK®- PHYSICAL SETTING SOURCE ADDENDUM

TARGET PROPERTY ADDRESS

NEWPORT BLVD NEWPORT BLVD NEWPORT BEACH, CA 92663

TARGET PROPERTY COORDINATES

Latitude (North): 33.6166 - 33° 36′ 59.76″ Longitude (West): 117.9304 - 117° 55′ 49.44″

Universal Tranverse Mercator: Zone 11 UTM X (Meters): 413692.1 UTM Y (Meters): 3719841.5

Elevation: 8 ft. above sea level

USGS TOPOGRAPHIC MAP

Target Property Map: 33117-E8 NEWPORT BEACH OE S, CA

Most Recent Revision: 1981

North Map: 33117-F8 NEWPORT BEACH (DIGITAL), CA

Most Recent Revision: (

EDR's GeoCheck Physical Setting Source Addendum is provided to assist the environmental professional in forming an opinion about the impact of potential contaminant migration.

Assessment of the impact of contaminant migration generally has two principal investigative components:

- 1. Groundwater flow direction, and
- 2. Groundwater flow velocity.

Groundwater flow direction may be impacted by surface topography, hydrology, hydrogeology, characteristics of the soil, and nearby wells. Groundwater flow velocity is generally impacted by the nature of the geologic strata.

GROUNDWATER FLOW DIRECTION INFORMATION

Groundwater flow direction for a particular site is best determined by a qualified environmental professional using site-specific well data. If such data is not reasonably ascertainable, it may be necessary to rely on other sources of information, such as surface topographic information, hydrologic information, hydrogeologic data collected on nearby properties, and regional groundwater flow information (from deep aquifers).

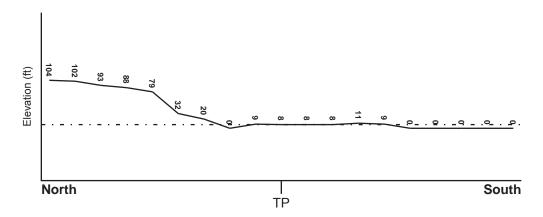
TOPOGRAPHIC INFORMATION

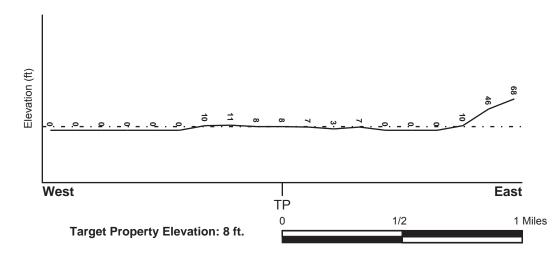
Surface topography may be indicative of the direction of surficial groundwater flow. This information can be used to assist the environmental professional in forming an opinion about the impact of nearby contaminated properties or, should contamination exist on the target property, what downgradient sites might be impacted.

TARGET PROPERTY TOPOGRAPHY

General Topographic Gradient: General ESE

SURROUNDING TOPOGRAPHY: ELEVATION PROFILES





Source: Topography has been determined from the USGS 7.5' Digital Elevation Model and should be evaluated on a relative (not an absolute) basis. Relative elevation information between sites of close proximity should be field verified.

HYDROLOGIC INFORMATION

Surface water can act as a hydrologic barrier to groundwater flow. Such hydrologic information can be used to assist the environmental professional in forming an opinion about the impact of nearby contaminated properties or, should contamination exist on the target property, what downgradient sites might be impacted.

Refer to the Physical Setting Source Map following this summary for hydrologic information (major waterways and bodies of water).

FEMA FLOOD ZONE

FEMA Flood

Target Property County

Electronic Data

ORANGE, CA

YES - refer to the Overview Map and Detail Map

Flood Plain Panel at Target Property:

06059C - FEMA DFIRM Flood data

Additional Panels in search area:

Not Reported

NATIONAL WETLAND INVENTORY

NWI Electronic

NWI Quad at Target Property

Data Coverage

NEWPORT BEACH

YES - refer to the Overview Map and Detail Map

HYDROGEOLOGIC INFORMATION

Hydrogeologic information obtained by installation of wells on a specific site can often be an indicator of groundwater flow direction in the immediate area. Such hydrogeologic information can be used to assist the environmental professional in forming an opinion about the impact of nearby contaminated properties or, should contamination exist on the target property, what downgradient sites might be impacted.

Site-Specific Hydrogeological Data*:

Search Radius: 1.25 miles

Location Relative to TP: 1/2 - 1 Mile North

Site Name: HUGHES AIRCRAFT CO Site EPA ID Number: CAD057468944

Groundwater Flow Direction: GENERALLY SE IN THE ALLUVIAL ZONE AT AN APPROXIMATE RATE OF 250 TO

1,000 FEET PER YEAR AND GENERALLY SE IN THE MONTEREY FORMATION AT AN

APPROXIMATE RATE OF 2 TO 25 FEET PER YEAR.

Measured Depth to Water: 33 to 45 feet in the alluvial zone and 48 to 57 feet in the Monterey

formation.

Hydraulic Connection: The shallow alluvial zone is considered a perched aquifer that

overlies the silty clay Monterey formation.

Sole Source Aquifer: No information about a sole source aquifer is available

Data Quality: Information based on site-specific subsurface investigations is

documented in the CERCLIS investigation report(s)

AQUIFLOW®

Search Radius: 1.000 Mile.

EDR has developed the AQUIFLOW Information System to provide data on the general direction of groundwater flow at specific points. EDR has reviewed reports submitted by environmental professionals to regulatory authorities at select sites and has extracted the date of the report, groundwater flow direction as determined hydrogeologically, and the depth to water table.

 LOCATION
 GENERAL DIRECTION

 MAP ID
 FROM TP
 GROUNDWATER FLOW

	LOCATION	GENERAL DIRECTION
MAP ID	FROM TP	GROUNDWATER FLOW
2	0 - 1/8 Mile North	NE
A3	1/8 - 1/4 Mile South	S
A4	1/8 - 1/4 Mile South	S
A6	1/8 - 1/4 Mile SSE	Not Reported
7	1/8 - 1/4 Mile ESE	Not Reported
8	1/4 - 1/2 Mile NE	SW
9	1/2 - 1 Mile NNW	S
10	1/2 - 1 Mile NNE	SSE
11	1/2 - 1 Mile SE	Varies

For additional site information, refer to Physical Setting Source Map Findings.

GROUNDWATER FLOW VELOCITY INFORMATION

Groundwater flow velocity information for a particular site is best determined by a qualified environmental professional using site specific geologic and soil strata data. If such data are not reasonably ascertainable, it may be necessary to rely on other sources of information, including geologic age identification, rock stratigraphic unit and soil characteristics data collected on nearby properties and regional soil information. In general, contaminant plumes move more quickly through sandy-gravelly types of soils than silty-clayey types of soils.

GEOLOGIC INFORMATION IN GENERAL AREA OF TARGET PROPERTY

Geologic information can be used by the environmental professional in forming an opinion about the relative speed at which contaminant migration may be occurring.

ROCK STRATIGRAPHIC UNIT

GEOLOGIC AGE IDENTIFICATION

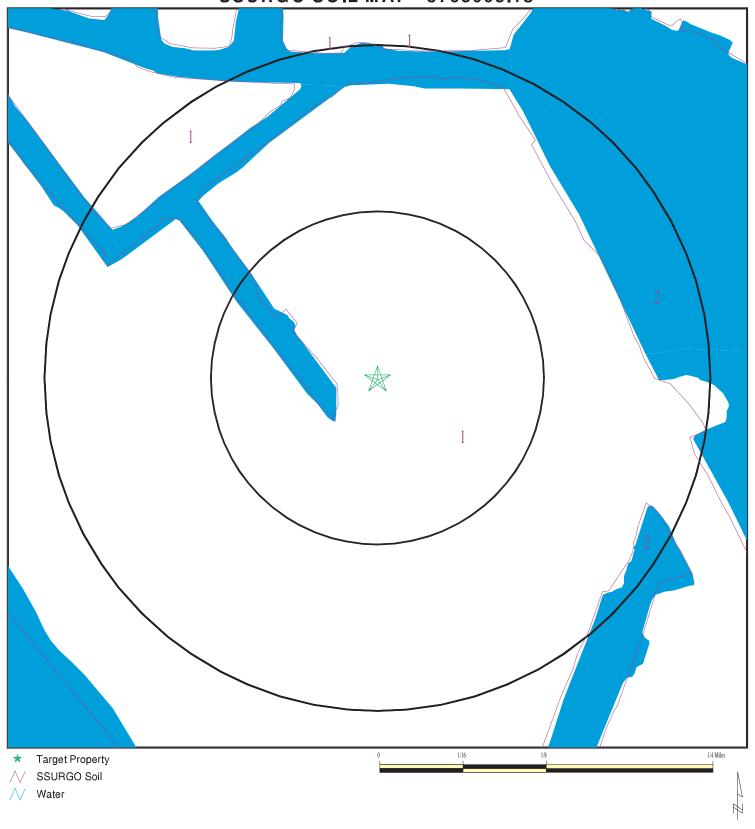
Era: Cenozoic Category: Stratifed Sequence

System: Quaternary Series: Quaternary

Code: Q (decoded above as Era, System & Series)

Geologic Age and Rock Stratigraphic Unit Source: P.G. Schruben, R.E. Arndt and W.J. Bawiec, Geology of the Conterminous U.S. at 1:2,500,000 Scale - a digital representation of the 1974 P.B. King and H.M. Beikman Map, USGS Digital Data Series DDS - 11 (1994).

SSURGO SOIL MAP - 3765005.1s



SITE NAME: NEWPORT BLVD ADDRESS: NEWPORT BLVD

Newport Beach CA 92663 LAT/LONG: 33.6166 / 117.9304

CLIENT: Ninyo & Moore
CONTACT: Beth Padgett
INQUIRY#: 3765005.1s
DATE: October 23, 2013 3:48 pm

DOMINANT SOIL COMPOSITION IN GENERAL AREA OF TARGET PROPERTY

The U.S. Department of Agriculture's (USDA) Soil Conservation Service (SCS) leads the National Cooperative Soil Survey (NCSS) and is responsible for collecting, storing, maintaining and distributing soil survey information for privately owned lands in the United States. A soil map in a soil survey is a representation of soil patterns in a landscape. The following information is based on Soil Conservation Service SSURGO data.

Soil Map ID: 1

Soil Component Name: BEACHES

Soil Surface Texture: sand

Hydrologic Group: Class D - Very slow infiltration rates. Soils are clayey, have a high

water table, or are shallow to an impervious layer.

Soil Drainage Class: Poorly drained

Hydric Status: All hydric

Corrosion Potential - Uncoated Steel: High

Depth to Bedrock Min: > 0 inches

Depth to Watertable Min: > 92 inches

Soil Layer Information							
	Bou	ndary		Classification		Saturated hydraulic	
Layer	Upper	Lower	Soil Texture Class	AASHTO Group	Unified Soil	conductivity	Soil Reaction (pH)
1	0 inches	5 inches	sand	Not reported	Not reported	Max: 141 Min: 42	Max: 7.8 Min: 5.1
2	5 inches	59 inches	coarse sand	Not reported	Not reported	Max: 141 Min: 42	Max: 7.8 Min: 5.1

Soil Map ID: 2

Soil Component Name: Water
Soil Surface Texture: sand

Hydrologic Group: Class D - Very slow infiltration rates. Soils are clayey, have a high

water table, or are shallow to an impervious layer.

Soil Drainage Class: Hydric Status: Not hydric

Corrosion Potential - Uncoated Steel: Not Reported

Depth to Bedrock Min: > 0 inches

Depth to Watertable Min: > 0 inches

No Layer Information available.

LOCAL / REGIONAL WATER AGENCY RECORDS

EDR Local/Regional Water Agency records provide water well information to assist the environmental professional in assessing sources that may impact ground water flow direction, and in forming an opinion about the impact of contaminant migration on nearby drinking water wells.

WELL SEARCH DISTANCE INFORMATION

DATABASE SEARCH DISTANCE (miles)

Federal USGS 0.000

Federal FRDS PWS Nearest PWS within 1 mile

State Database 0.000

FEDERAL USGS WELL INFORMATION

LOCATION

MAP ID WELL ID FROM TP

No Wells Found

FEDERAL FRDS PUBLIC WATER SUPPLY SYSTEM INFORMATION

LOCATION MAP ID WELL ID FROM TP

5 CA3900831 1/8 - 1/4 Mile NNE

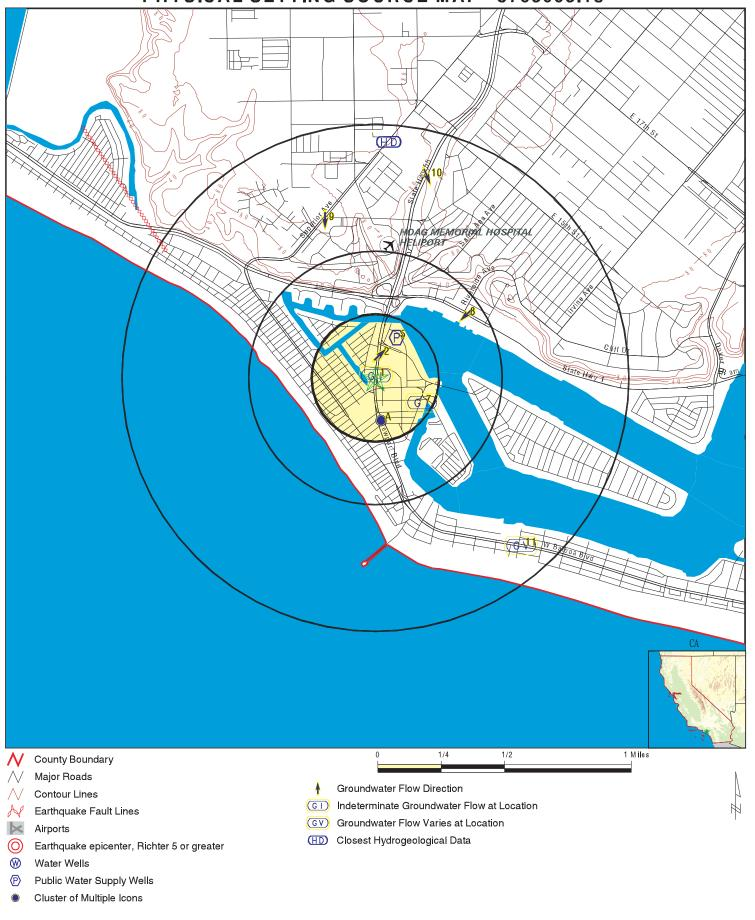
Note: PWS System location is not always the same as well location.

STATE DATABASE WELL INFORMATION

LOCATION MAP ID WELL ID FROM TP

No Wells Found

PHYSICAL SETTING SOURCE MAP - 3765005.1s



SITE NAME: NEWPORT BLVD ADDRESS: NEWPORT BLVD

Newport Beach CA 92663 LAT/LONG: 33.6166 / 117.9304 CLIENT: Ninyo & Moore CONTACT: Beth Padgett INQUIRY#: 3765005.1s

DATE: October 23, 2013 3:48 pm

Map ID Direction Distance Elevation

Database EDR ID Number

North 0 - 1/8 Mile Higher

083000449T Site ID: Groundwater Flow: Not Reported Shallow Water Depth: 4.23

Deep Water Depth: 6.06 Average Water Depth: Not Reported 03/1991 Date:

North 0 - 1/8 Mile Higher

Site ID: 083000104T Groundwater Flow: ΝE Shallow Water Depth: Not Reported

Deep Water Depth: Not Reported Average Water Depth:

Date: 04/16/1996

A3 South 1/8 - 1/4 Mile Higher

Site ID: 083000431T Groundwater Flow: S 5 Shallow Water Depth: 8 Deep Water Depth:

Average Water Depth: Not Reported Date: 07/31/1991

Α4 South 1/8 - 1/4 Mile Higher

083000431T Site ID: Groundwater Flow: S

Shallow Water Depth: 5 Deep Water Depth: 8

Not Reported Average Water Depth: 07/31/1991 Date:

NNE 1/8 - 1/4 Mile Higher

> Pwsid: CA3900831 Epa region: 09

Not Reported State: CA County:

Pwssvcconn:

Owner type:

Treatment process:

ARBOR MOBILE HOME PARK Pws name:

Population Served: 340

PWS Source: Groundwater Pws type: **CWS**

Active Status:

Facility id:

Facility name: WELL #1 (DESTROYED)

Facility type:

Treatment objective: organics removal

Contact name: Office

Original name: ARBOR MOBILE HOME PARK

Contact phone: Not Reported Contact address1: 871 38TH AVE

Contact address2: Not Reported Contact city: SANTA CRUZ

95062 Contact zip:

50954

AQUIFLOW 37880

AQUIFLOW

AQUIFLOW

68195

68196

FRDS PWS

activated carbon, granular

173

Private

AQUIFLOW

CA3900831

Facility id: 11

Facility name: BETWEEN GAC FILTERS

Facility type: Treatment_plant Treatment process: activated carbon, granular

Treatment objective: organics removal

Facility id: 2

Facility name: WELL #3 (DESTROYED)

Facility type: Well Treatment process: activated carbon, granular

Treatment objective: organics removal

Facility id:

Facility name: WELL#4(MAIN)

Facility type: Well Treatment process: activated carbon, granular

Treatment objective: organics removal

Facility id:

Facility name: STANDBY WELL - ABANDONED

Facility type: Well Treatment process: activated carbon, granular

Treatment objective: organics removal

Facility id: CA3900831001

Facility name: WELL #1 (DESTROYED)

Facility type: Well Treatment process: activated carbon, granular

Treatment objective: organics removal

Facility id: CA3900831002

Facility name: WELL #3 (DESTROYED)

Facility type: Well Treatment process: activated carbon, granular

Treatment objective: organics removal

Facility id: CA3900831007 Facility name: WELL#4(MAIN)

Facility type: Well Treatment process: activated carbon, granular

Treatment objective: organics removal

Facility id: CA3900831008

Facility name: STANDBY WELL - ABANDONED

Facility type: Well Treatment process: activated carbon, granular

Treatment objective: organics removal

Facility id: CA3900831011

Facility name: BETWEEN GAC FILTERS

Facility type: Treatment_plant Treatment process: activated carbon, granular

Treatment objective: organics removal

PWS ID: CA3900831

Date Initiated: Not Reported Date Deactivated: Not Reported

PWS Name: ARBOR MOBILE HOME PARK

IRVINE, CA 92714

Addressee / Facility: System Owner/Responsible Party

NEWPORT PACIFIC CAPITAL

369 SAN MIGUEL

NEWPORT BEACH, CA 92660

Facility Latitude: 33 37 08 Facility Longitude: 117 55 41

City Served: Not Reported

Treatment Class: Untreated Population: 340

Violations information not reported.

ENFORCEMENT INFORMATION:

Truedate: 03/31/2009 Pwsid: CA3900831

Pwsname: ARBOR MOBILE HOME PARK

Retpopsrvd: 340 Pwstypecod: C

Vioid: 0200002 Contaminant: LEAD & COPPER RULE

Viol. Type: Initial Tap Sampling for Pb and Cu

Complperbe: 4/1/2000 0:00:00

Compleren: 1/16/2002 0:00:00 Enfdate: 1/16/2002 0:00:00

Enf action: State Violation/Reminder Notice

Violmeasur: Not Reported

Truedate: 03/31/2009 Pwsid: CA3900831

Pwsname: ARBOR MOBILE HOME PARK

Retpopsrvd: 340 Pwstypecod: C

Vioid: 0200002 Contaminant: LEAD & COPPER RULE

Viol. Type: Initial Tap Sampling for Pb and Cu

Complperbe: 4/1/2000 0:00:00

Compleren: 1/16/2002 0:00:00 Enfdate: 1/16/2002 0:00:00

Enf action: State Compliance Achieved

Violmeasur: Not Reported

Truedate: 03/31/2009 Pwsid: CA3900831

Pwsname: ARBOR MOBILE HOME PARK

Retpopsrvd: 340 Pwstypecod: C Vioid: 0200003 Contaminant: 7000

Viol. Type: CCR Complete Failure to Report

Complperbe: 7/1/2002 0:00:00

Compleren: 7/1/2002 0:00:00 Enfdate: 7/1/2002 0:00:00

Enf action: State Compliance Achieved

Violmeasur: Not Reported

Truedate: 03/31/2009 Pwsid: CA3900831

Pwsname: ARBOR MOBILE HOME PARK

Retpopsrvd: 340 Pwstypecod: 0

Vioid: 0500004 Contaminant: COLIFORM (TCR)

 Viol. Type:
 MCL, Monthly (TCR)

 Complperbe:
 11/1/2004 0:00:00

 Complperen:
 11/30/2004 0:00:00

 Compleren:
 11/30/2004 0:00:00
 Enfdate:
 11/1/2004 0:00:00

 Enf action:
 State Public Notif Received
 11/1/2004 0:00:00

Violmeasur: Not Reported

Truedate: 03/31/2009 Pwsid: CA3900831

Pwsname: ARBOR MOBILE HOME PARK

Retpopsrvd: 340 Pwstypecod: C

Vioid: 0600005 Contaminant: COLIFORM (TCR)

Viol. Type: MCL, Monthly (TCR)
Complperbe: 11/1/2005 0:00:00

Compleren: 11/30/2005 0:00:00 Enfdate: 11/1/2005 0:00:00

Enf action: State Public Notif Received

Violmeasur: Not Reported

Truedate: 03/31/2009 Pwsid: CA3900831

Pwsname: ARBOR MOBILE HOME PARK

Retpopsrvd: 340 Pwstypecod: C

Vioid: 0700006 Contaminant: COLIFORM (TCR)

Viol. Type: Monitoring, Routine Major (TCR)

Complperbe: 2/1/2007 0:00:00

Complperen: 2/28/2007 0:00:00 Enfdate: 2/1/2007 0:00:00

Enf action: State Public Notif Requested

Violmeasur: Not Reported

Truedate: 03/31/2009 Pwsid: CA3900831

Pwsname: ARBOR MOBILE HOME PARK

Retpopsrvd: 340 Pwstypecod: C

Vioid: 95V0001 Contaminant: LEAD & COPPER RULE

Viol. Type: Initial Tap Sampling for Pb and Cu

Complperbe: 7/1/1993 0:00:00

Complperen: 4/4/2000 0:00:00 Enfdate: 4/4/2000 0:00:00

Enf action: State Compliance Achieved

Violmeasur: 0

System Name: ARBOR MOBILE HOME PARK
Violation Type: Initial Tap Sampling for Pb and Cu
Contaminant: LEAD & COPPER RULE

Compliance Period: 4/1/2000 0:00:00 - 12/31/2025 0:00:00

Violation ID: 0200001

Enforcement Date: 1/16/2002 0:00:00 Enf. Action: State Violation/Reminder Notice

System Name: ARBOR MOBILE HOME PARK
Violation Type: Initial Tap Sampling for Pb and Cu
Contaminant: LEAD & COPPER BUILE

Contaminant: LEAD & COPPER RULE Compliance Period: 04/01/00 - 12/31/25

Violation ID: 0200001

Enforcement Date: 01/16/02 Enf. Action: State Violation/Reminder Notice

System Name: ARBOR MOBILE HOME PARK
Violation Type: CCR Complete Failure to Report

Contaminant: 7000

Compliance Period: 7/1/2002 0:00:00 - 12/31/2025 0:00:00

Violation ID: 0200003

Enforcement Date: No Enf Action as of Enf. Action: 10/17/2006 0:00:00

System Name: ARBOR MOBILE HOME PARK
Violation Type: CCR Complete Failure to Report

Contaminant: 7000

Compliance Period: 7/1/2002 0:00:00 - 12/31/2025 0:00:00

Violation ID: 0200003

Enforcement Date: 4/12/2007 0:00:00 Enf. Action: Not Reported

System Name: ARBOR MOBILE HOME PARK

Violation Type: MCL, Monthly (TCR)
Contaminant: COLIFORM (TCR)

Compliance Period: 11/1/2004 0:00:00 - 11/30/2004 0:00:00

Violation ID: 0500004

Enforcement Date: 11/1/2004 0:00:00 Enf. Action: State Public Notif Received

System Name: ARBOR MOBILE HOME PARK

Violation Type: MCL, Monthly (TCR)
Contaminant: COLIFORM (TCR)
Compliance Period: 11/01/04 - 11/30/04

Violation ID: 0500004

Enforcement Date: 11/01/04 Enf. Action: State Public Notif Received

System Name: ARBOR MOBILE HOME PARK

Violation Type: MCL, Monthly (TCR)
Contaminant: COLIFORM (TCR)
Compliance Period: 11/01/05 - 11/30/05

Violation ID: 0600005

Enforcement Date: 11/01/05 Enf. Action: State Public Notif Received

ENFORCEMENT INFORMATION:

System Name: ARBOR MOBILE HOME PARK

Violation Type: MCL, Monthly (TCR) Contaminant: COLIFORM (TCR)

Compliance Period: 11/1/2005 0:00:00 - 11/30/2005 0:00:00

Violation ID: 0600005

Enforcement Date: 11/1/2005 0:00:00 Enf. Action: State Public Notif Received

System Name: ARBOR MOBILE HOME PARK Violation Type: Initial Tap Sampling for Pb and Cu

LEAD & COPPER RULE Contaminant: Compliance Period: 1993-07-01 - 2000-04-04

Violation ID: 95V0001 2000-04-04 **Enforcement Date:**

Enf. Action: State Compliance Achieved

System Name: ARBOR MOBILE HOME PARK Violation Type: Initial Tap Sampling for Pb and Cu Contaminant: LEAD & COPPER RULE

Compliance Period: 1993-07-01 - 2000-04-04

Violation ID: 95V0001 2000-04-04 **Enforcement Date:**

Enf. Action: State Compliance Achieved

System Name: ARBOR MOBILE HOME PARK Violation Type: Initial Tap Sampling for Pb and Cu Contaminant: LEAD & COPPER RULE

Compliance Period: 7/1/1993 0:00:00 - 4/4/2000 0:00:00

Violation ID: 95V0001

Enforcement Date: 4/4/2000 0:00:00 Enf. Action: State Compliance Achieved

System Name: ARBOR MOBILE HOME PARK Violation Type: Initial Tap Sampling for Pb and Cu

Contaminant: LEAD & COPPER RULE Compliance Period: 07/01/93 - 04/04/00

Violation ID: 95V0001 **Enforcement Date:** 04/04/00

Enf. Action: State Compliance Achieved

Enf. Action:

Not Reported

System Name: ARBOR MOBILE HOME PARK Violation Type: Initial Tap Sampling for Pb and Cu

Contaminant: LEAD & COPPER RULE 1993-07-01 - 2015-12-31 Compliance Period: Violation ID: 95V0001

Enforcement Date: Not Reported System Name: ARBOR MOBILE HOME PARK

Violation Type: CCR Complete Failure to Report

Contaminant: 7000

Compliance Period: 1999-10-19 - 2015-12-31

Violation ID: 99V0001 **Enforcement Date:** 2000-04-04

Enf. Action: State Compliance Achieved

System Name: ARBOR MOBILE HOME PARK Violation Type: CCR Complete Failure to Report

Contaminant: 7000

Compliance Period: 1999-10-19 - 2015-12-31

Violation ID: 99V0001 **Enforcement Date:** 2000-04-04

Enf. Action: State Compliance Achieved

System Name: ARBOR MOBILE HOME PARK Violation Type: CCR Complete Failure to Report

Contaminant: 7000

Compliance Period: 1999-10-19 - 2015-12-31

Violation ID: 99V0001

Enforcement Date: Not Reported Enf. Action: Not Reported

ENFORCEMENT INFORMATION:

System Name: ARBOR MOBILE HOME PARK Violation Type: CCR Complete Failure to Report

Contaminant: 7000

Compliance Period: 10/19/1999 0:00:00 - 12/31/2025 0:00:00

Violation ID: 99V0001

Enforcement Date: 4/12/2007 0:00:00 Enf. Action: Not Reported

System Name: ARBOR MOBILE HOME PARK Violation Type: CCR Complete Failure to Report

Contaminant:

Compliance Period: 10/19/1999 0:00:00 - 12/31/2025 0:00:00

Violation ID: 99V0001

No Enf Action as of **Enforcement Date:** Enf. Action: 10/17/2006 0:00:00

ARBOR MOBILE HOME PARK System Name: Violation Type: CCR Complete Failure to Report

Contaminant: 7000

Compliance Period: 1999-10-19 - 2015-12-31

Violation ID: 99V0001

Not Reported Enf. Action: Not Reported **Enforcement Date:**

CONTACT INFORMATION:

ARBOR MOBILE HOME PARK Name: Population: 340

Contact: Office Phone: Not Reported

871 38TH AVE Address: Address 2: SANTA CRUZ CA. 95

083001570T A6 SSE Site ID: Groundwater Flow: Not Reported

1/8 - 1/4 Mile Shallow Water Depth: 5 Higher

Deep Water Depth: 6.5

Average Water Depth: Not Reported Date: 06/1990

Site ID: 083001822T **AQUIFLOW** 38621 Groundwater Flow: Not Reported

AQUIFLOW

52085

1/8 - 1/4 Mile Shallow Water Depth: 3.5 Higher Deep Water Depth: 7.5

> Average Water Depth: Not Reported Date: 02/18/1993

Site ID: 083000359T NE **AQUIFLOW** 65144 Groundwater Flow: SW

1/4 - 1/2 Mile Shallow Water Depth: Not Reported Higher Deep Water Depth: Not Reported

Average Water Depth: 10 Date: 04/14/1995

083000428T Site ID: NNW **AQUIFLOW** 68250 Groundwater Flow: S

1/2 - 1 Mile Shallow Water Depth: 44.3 Higher Deep Water Depth: 45.3

> Not Reported Average Water Depth: Date: 03/20/1997

> > TC3765005.1s Page A-15

Map ID Direction Distance Elevation			Database EDR ID Number
10 NNE 1/2 - 1 Mile Higher	Site ID: Groundwater Flow: Shallow Water Depth: Deep Water Depth: Average Water Depth: Date:	083000318T SSE 33.73 40.78 Not Reported 12/09/1997	AQUIFLOW 33978
11 SE 1/2 - 1 Mile Higher	Site ID: Groundwater Flow: Shallow Water Depth: Deep Water Depth: Average Water Depth: Date:	083000618T Varies Not Reported Not Reported 5.01 04/06/1999	AQUIFLOW 54866

AREA RADON INFORMATION

State Database: CA Radon

Radon Test Results

Zipcode	Num Tests	> 4 pCi/L
92663	60	8

Federal EPA Radon Zone for ORANGE County: 3

Note: Zone 1 indoor average level > 4 pCi/L.

: Zone 2 indoor average level >= 2 pCi/L and <= 4 pCi/L. : Zone 3 indoor average level < 2 pCi/L.

Federal Area Radon Information for ORANGE COUNTY, CA

Number of sites tested: 30

Area	Average Activity	% <4 pCi/L	% 4-20 pCi/L	% >20 pCi/L
Living Area - 1st Floor Living Area - 2nd Floor	0.763 pCi/L Not Reported	100% Not Reported	0% Not Reported	0% Not Reported
Basement	Not Reported	Not Reported	Not Reported	Not Reported

PHYSICAL SETTING SOURCE RECORDS SEARCHED

TOPOGRAPHIC INFORMATION

USGS 7.5' Digital Elevation Model (DEM)

Source: United States Geologic Survey

EDR acquired the USGS 7.5' Digital Elevation Model in 2002 and updated it in 2006. The 7.5 minute DEM corresponds to the USGS 1:24,000- and 1:25,000-scale topographic quadrangle maps. The DEM provides elevation data with consistent elevation units and projection.

Scanned Digital USGS 7.5' Topographic Map (DRG)

Source: United States Geologic Survey

A digital raster graphic (DRG) is a scanned image of a U.S. Geological Survey topographic map. The map images are made by scanning published paper maps on high-resolution scanners. The raster image is georeferenced and fit to the Universal Transverse Mercator (UTM) projection.

HYDROLOGIC INFORMATION

Flood Zone Data: This data, available in select counties across the country, was obtained by EDR in 2003 & 2011 from the Federal Emergency Management Agency (FEMA). Data depicts 100-year and 500-year flood zones as defined by FEMA.

NWI: National Wetlands Inventory. This data, available in select counties across the country, was obtained by EDR in 2002 and 2005 from the U.S. Fish and Wildlife Service.

HYDROGEOLOGIC INFORMATION

AQUIFLOW^R Information System

Source: EDR proprietary database of groundwater flow information

EDR has developed the AQUIFLOW Information System (AIS) to provide data on the general direction of groundwater flow at specific points. EDR has reviewed reports submitted to regulatory authorities at select sites and has extracted the date of the report, hydrogeologically determined groundwater flow direction and depth to water table information.

GEOLOGIC INFORMATION

Geologic Age and Rock Stratigraphic Unit

Source: P.G. Schruben, R.E. Arndt and W.J. Bawiec, Geology of the Conterminous U.S. at 1:2,500,000 Scale - A digital representation of the 1974 P.B. King and H.M. Beikman Map. USGS Digital Data Series DDS - 11 (1994).

STATSGO: State Soil Geographic Database

Source: Department of Agriculture, Natural Resources Conservation Services

The U.S. Department of Agriculture's (USDA) Natural Resources Conservation Service (NRCS) leads the national Conservation Soil Survey (NCSS) and is responsible for collecting, storing, maintaining and distributing soil survey information for privately owned lands in the United States. A soil map in a soil survey is a representation of soil patterns in a landscape. Soil maps for STATSGO are compiled by generalizing more detailed (SSURGO) soil survey maps.

SSURGO: Soil Survey Geographic Database

Source: Department of Agriculture, Natural Resources Conservation Services (NRCS)

Telephone: 800-672-5559

SSURGO is the most detailed level of mapping done by the Natural Resources Conservation Services, mapping scales generally range from 1:12,000 to 1:63,360. Field mapping methods using national standards are used to construct the soil maps in the Soil Survey Geographic (SSURGO) database. SSURGO digitizing duplicates the original soil survey maps. This level of mapping is designed for use by landowners, townships and county natural resource planning and management.

PHYSICAL SETTING SOURCE RECORDS SEARCHED

LOCAL / REGIONAL WATER AGENCY RECORDS

FEDERAL WATER WELLS

PWS: Public Water Systems

Source: EPA/Office of Drinking Water

Telephone: 202-564-3750

Public Water System data from the Federal Reporting Data System. A PWS is any water system which provides water to at least 25 people for at least 60 days annually. PWSs provide water from wells, rivers and other sources.

PWS ENF: Public Water Systems Violation and Enforcement Data

Source: EPA/Office of Drinking Water

Telephone: 202-564-3750

Violation and Enforcement data for Public Water Systems from the Safe Drinking Water Information System (SDWIS) after August 1995. Prior to August 1995, the data came from the Federal Reporting Data System (FRDS).

USGS Water Wells: USGS National Water Inventory System (NWIS)

This database contains descriptive information on sites where the USGS collects or has collected data on surface water and/or groundwater. The groundwater data includes information on wells, springs, and other sources of groundwater.

STATE RECORDS

Water Well Database

Source: Department of Water Resources

Telephone: 916-651-9648

California Drinking Water Quality Database Source: Department of Health Services

Telephone: 916-324-2319

The database includes all drinking water compliance and special studies monitoring for the state of California since 1984. It consists of over 3,200,000 individual analyses along with well and water system information.

OTHER STATE DATABASE INFORMATION

California Oil and Gas Well Locations Source: Department of Conservation

Telephone: 916-323-1779

Oil and Gas well locations in the state.

RADON

State Database: CA Radon

Source: Department of Health Services

Telephone: 916-324-2208 Radon Database for California

Area Radon Information

Source: USGS

Telephone: 703-356-4020

The National Radon Database has been developed by the U.S. Environmental Protection Agency (USEPA) and is a compilation of the EPA/State Residential Radon Survey and the National Residential Radon Survey.

The study covers the years 1986 - 1992. Where necessary data has been supplemented by information collected at private sources such as universities and research institutions.

•

EPA Radon Zones Source: EPA

Telephone: 703-356-4020

Sections 307 & 309 of IRAA directed EPA to list and identify areas of U.S. with the potential for elevated indoor

radon levels.

PHYSICAL SETTING SOURCE RECORDS SEARCHED

OTHER

Airport Landing Facilities: Private and public use landing facilities

Source: Federal Aviation Administration, 800-457-6656

Epicenters: World earthquake epicenters, Richter 5 or greater

Source: Department of Commerce, National Oceanic and Atmospheric Administration

California Earthquake Fault Lines: The fault lines displayed on EDR's Topographic map are digitized quaternary fault lines, prepared in 1975 by the United State Geological Survey. Additional information (also from 1975) regarding activity at specific fault lines comes from California's Preliminary Fault Activity Map prepared by the California Division of Mines and Geology.

STREET AND ADDRESS INFORMATION

© 2010 Tele Atlas North America, Inc. All rights reserved. This material is proprietary and the subject of copyright protection and other intellectual property rights owned by or licensed to Tele Atlas North America, Inc. The use of this material is subject to the terms of a license agreement. You will be held liable for any unauthorized copying or disclosure of this material.

